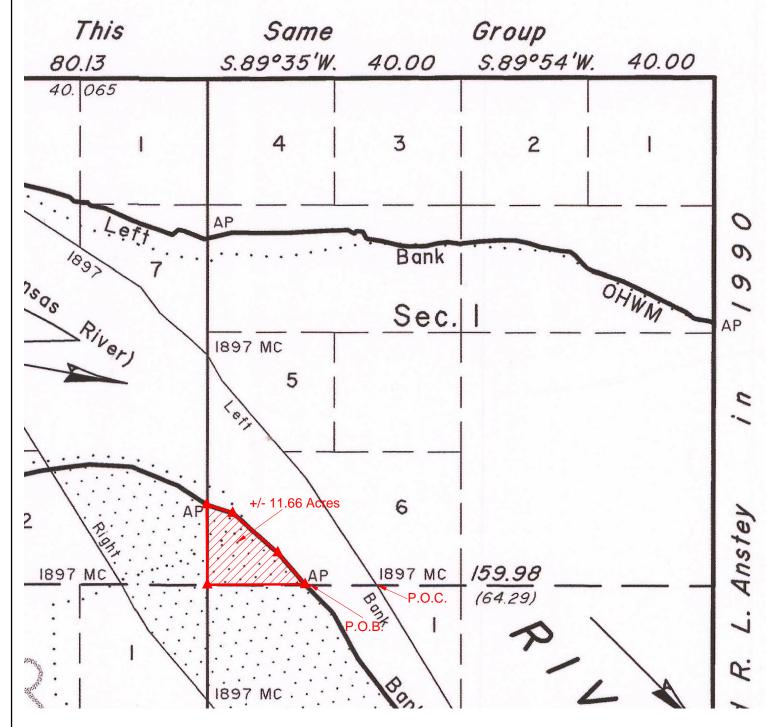
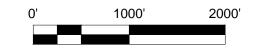
EXHIBIT "A"

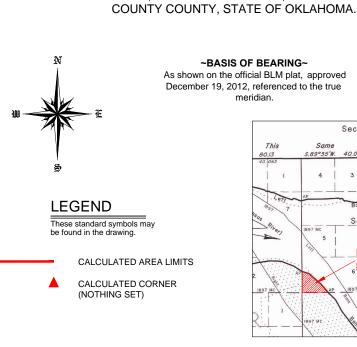


SURVEYOR'S SPECIAL NOTE:

1. MEANING AND INTENDING TO DESCRIBE THE PARCEL DERIVED FROM THE OFFICIAL BUREAU OF LAND MANAGEMENT PLATS AND FIELDNOTES OF THE DEPENDENT RESURVEY AND SURVEY OF THE ARKANSAS RIVER BED APPROVED DECEMBER 19, 2012. THE PURPOSE OF THIS DESCRIPTION IS TO DELINEATE THE UPLAND CLAIM AREAS FROM THE FULL CLAIM AREAS AS SHOWN ON THE PLAT. THIS IS EXCLUSIVELY FOR USE BY THE ARKANSAS RIVERBED AUTHORITY AND THE CHOCTAW NATION OF OKLAHOMA. ACCURACY AND ACREAGES DEFINED BY THE ORIGINAL SURVEY DOCUMENTATION.

2. THIS IS NOT A BOUNDARY SURVEY AND IS NOT INTENDED TO BE USED AS A BOUNDARY SURVEY. NO FIELD WORK HAS BEEN DONE AND NO MONUMENTS HAVE BEEN VERIFIED OTHER THAN THOSE SHOWN ON THIS EXHIBIT.





LOCATION MAP

LEGAL DESCRIPTION:

A parcel of land situated westerly of lot 6, section 1 of township 11 north, range 21 east, Indian Meridian, Haskell County, Oklahoma, and being more particularly described as follows:

COMMENCING at the original 1897 left bank record meander corner of sections 1 and 12;

THENCE, S. 89° 16' W., a calculated distance of 731.25 feet to the angle point on the digitized 2003 right bank ordinary high-water mark on the projected line between sections 1 and 12 and the POINT OF **BEGINNING**, Not monumented, upstream along said meander line;

THENCE, upstream along afore said mark N. 40° 44' W., 436.92 feet,

THENCE, N. 48° 45' W., 652.02 feet.

THENCE, N. 71° 36' W., 283.20 feet to the calculated point of intersection with the line between sections 1 and 2. Not monumented.

THENCE, S. 00° 23' E., along the projected line between section 1 and 2, a calculated distance 835.62 feet, to the calculated corner of sections 1, 2, 11 and 12. Not monumented,

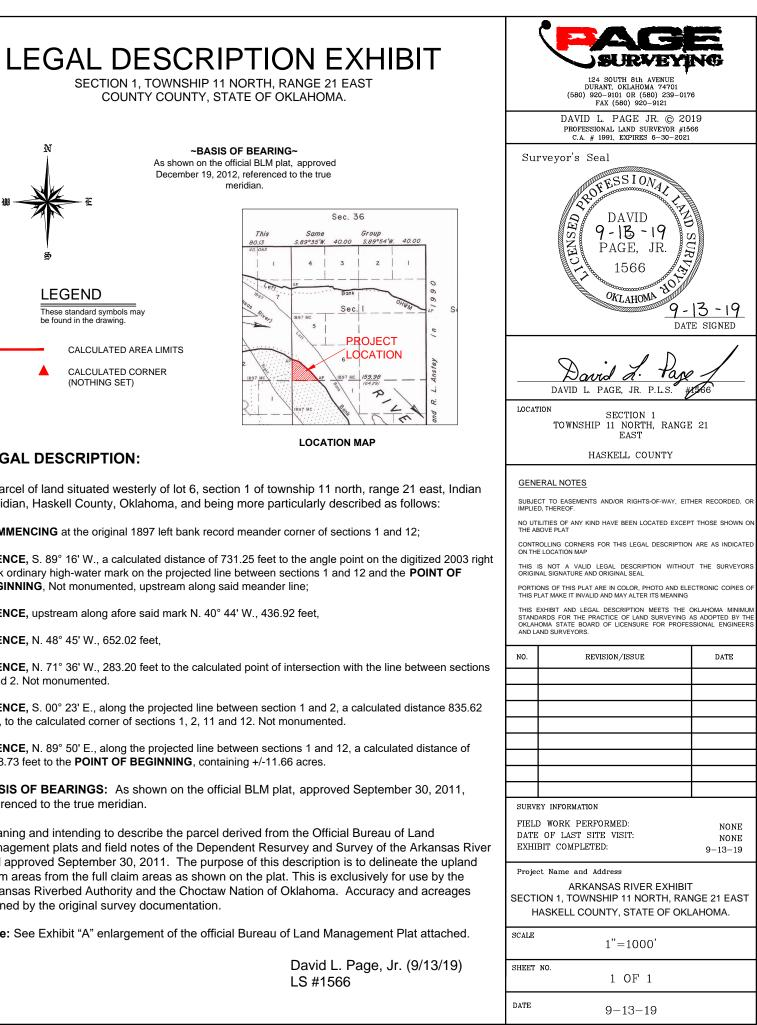
THENCE, N. 89° 50' E., along the projected line between sections 1 and 12, a calculated distance of 1018.73 feet to the POINT OF BEGINNING, containing +/-11.66 acres.

BASIS OF BEARINGS: As shown on the official BLM plat, approved September 30, 2011, referenced to the true meridian.

Meaning and intending to describe the parcel derived from the Official Bureau of Land Management plats and field notes of the Dependent Resurvey and Survey of the Arkansas River Bed approved September 30, 2011. The purpose of this description is to delineate the upland claim areas from the full claim areas as shown on the plat. This is exclusively for use by the Arkansas Riverbed Authority and the Choctaw Nation of Oklahoma. Accuracy and acreages defined by the original survey documentation.

Note: See Exhibit "A" enlargement of the official Bureau of Land Management Plat attached.

LS #1566



A parcel of land situated westerly of lot 6, section 1 of township 11 north, range 21 east, Indian Meridian, Haskell County, Oklahoma, and being more particularly described as follows:

COMMENCING at the original 1897 left bank record meander corner of sections 1 and 12;

THENCE, S. 89° 16' W., a calculated distance of 731.25 feet to the angle point on the digitized 2003 right bank ordinary high-water mark on the projected line between sections 1 and 12 and the POINT OF BEGINNING, Not monumented, upstream along said meander line;

THENCE, upstream along afore said mark N. 40° 44' W., 436.92 feet,

THENCE, N. 48° 45' W., 652.02 feet,

THENCE, N. 71° 36' W., 283.20 feet to the calculated point of intersection with the line between sections 1 and 2. Not monumented.

THENCE, S. 00° 23' E., along the projected line between section 1 and 2, a calculated distance 835.62 feet, to the calculated corner of sections 1, 2, 11 and 12. Not monumented,

THENCE, N. 89° 50' E., along the projected line between sections 1 and 12, a calculated distance of 1018.73 feet to the **POINT OF BEGINNING**, containing +/-11.66 acres.

BASIS OF BEARINGS: As shown on the official BLM plat, approved September 30, 2011, referenced to the true meridian.

Meaning and intending to describe the parcel derived from the Official Bureau of Land Management plats and field notes of the Dependent Resurvey and Survey of the Arkansas River Bed approved September 30, 2011. The purpose of this description is to delineate the upland claim areas from the full claim areas as shown on the plat. This is exclusively for use by the Arkansas Riverbed Authority and the Choctaw Nation of Oklahoma. Accuracy and acreages defined by the original survey documentation.

Note: See Exhibit "A" enlargement of the official Bureau of Land Management Plat attached.

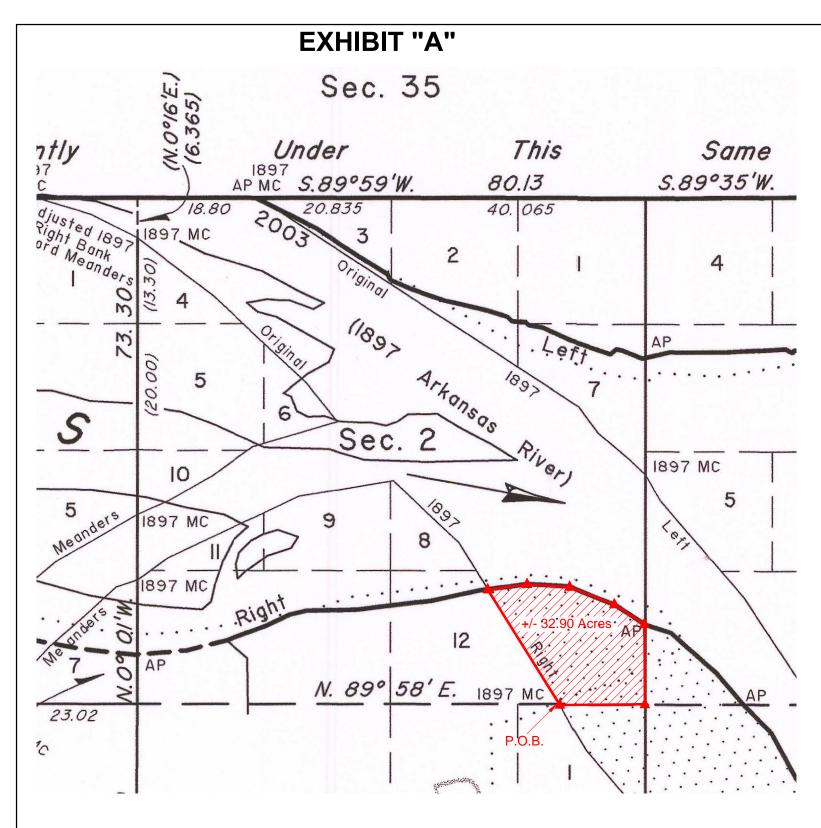
David L. Page, Jr. (9/13/19) LS #1566

9-13-19

DAVID L. PAGE, JR. P.L.S

DATE SIGNED

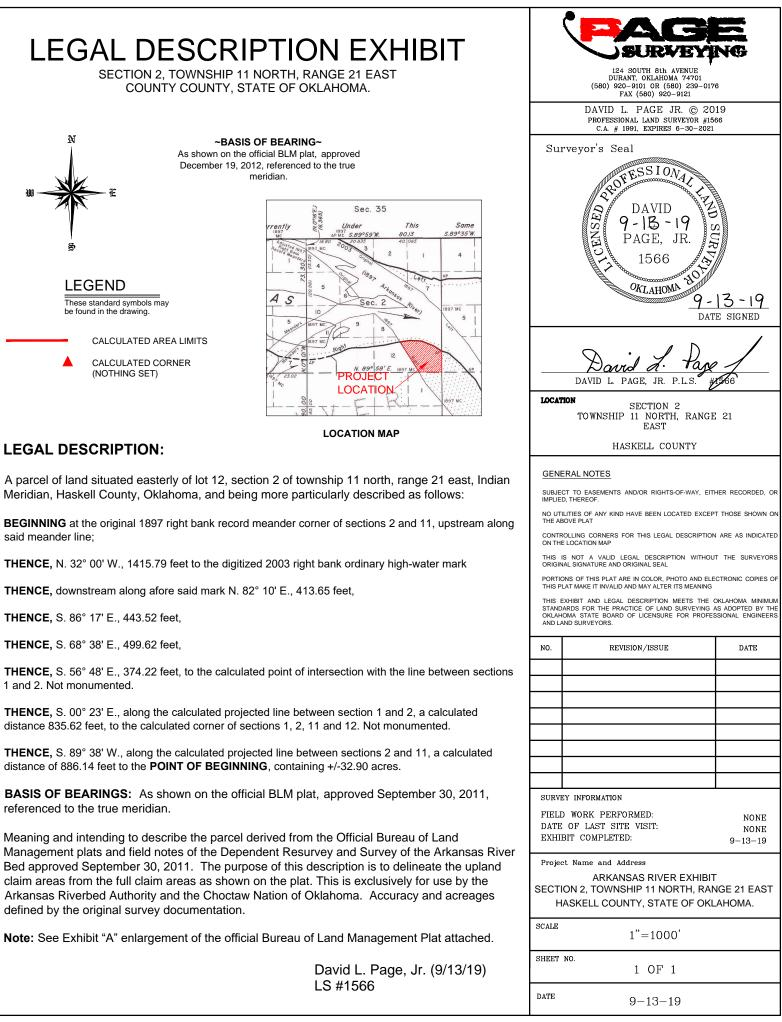




1. MEANING AND INTENDING TO DESCRIBE THE PARCEL DERIVED FROM THE OFFICIAL BUREAU OF LAND MANAGEMENT PLATS AND FIELDNOTES OF THE DEPENDENT RESURVEY AND SURVEY OF THE ARKANSAS RIVER BED APPROVED DECEMBER 19, 2012. THE PURPOSE OF THIS DESCRIPTION IS TO DELINEATE THE UPLAND CLAIM AREAS FROM THE FULL CLAIM AREAS AS SHOWN ON THE PLAT. THIS IS EXCLUSIVELY FOR USE BY THE ARKANSAS RIVERBED AUTHORITY AND THE CHOCTAW NATION OF OKLAHOMA. ACCURACY AND ACREAGES DEFINED BY THE ORIGINAL SURVEY DOCUMENTATION.

2. THIS IS NOT A BOUNDARY SURVEY AND IS NOT INTENDED TO BE USED AS A BOUNDARY SURVEY. NO FIELD WORK HAS BEEN DONE AND NO MONUMENTS HAVE BEEN VERIFIED OTHER THAN THOSE SHOWN ON THIS EXHIBIT.





LEGAL DESCRIPTION:

said meander line:

THENCE, S. 86° 17' E., 443.52 feet,

THENCE, S. 68° 38' E., 499.62 feet,

1 and 2. Not monumented.

distance of 886.14 feet to the POINT OF BEGINNING, containing +/-32.90 acres.

referenced to the true meridian.

defined by the original survey documentation.

A parcel of land situated easterly of lot 12, section 2 of township 11 north, range 21 east, Indian Meridian, Haskell County, Oklahoma, and being more particularly described as follows:

BEGINNING at the original 1897 right bank record meander corner of sections 2 and 11, upstream along said meander line;

THENCE, N. 32° 00' W., 1415.79 feet to the digitized 2003 right bank ordinary high-water mark

THENCE, downstream along afore said mark N. 82° 10' E., 413.65 feet,

THENCE, S. 86° 17' E., 443.52 feet,

THENCE, S. 68° 38' E., 499.62 feet,

THENCE, S. 56° 48' E., 374.22 feet, to the calculated point of intersection with the line between sections 1 and 2. Not monumented.

THENCE, S. 00° 23' E., along the calculated projected line between section 1 and 2, a calculated distance 835.62 feet, to the calculated corner of sections 1, 2, 11 and 12. Not monumented.

THENCE, S. 89° 38' W., along the calculated projected line between sections 2 and 11, a calculated distance of 886.14 feet to the **POINT OF BEGINNING**, containing +/-32.90 acres.

BASIS OF BEARINGS: As shown on the official BLM plat, approved September 30, 2011, referenced to the true meridian.


Meaning and intending to describe the parcel derived from the Official Bureau of Land Management plats and field notes of the Dependent Resurvey and Survey of the Arkansas River Bed approved September 30, 2011. The purpose of this description is to delineate the upland claim areas from the full claim areas as shown on the plat. This is exclusively for use by the Arkansas Riverbed Authority and the Choctaw Nation of Oklahoma. Accuracy and acreages defined by the original survey documentation.

Note: See Exhibit "A" enlargement of the official Bureau of Land Management Plat attached.

David L. Page, Jr. (9/13/19) LS #1566

9-13-19 DAVID L. PAGE, JR. P.L.S DATE SIGNED

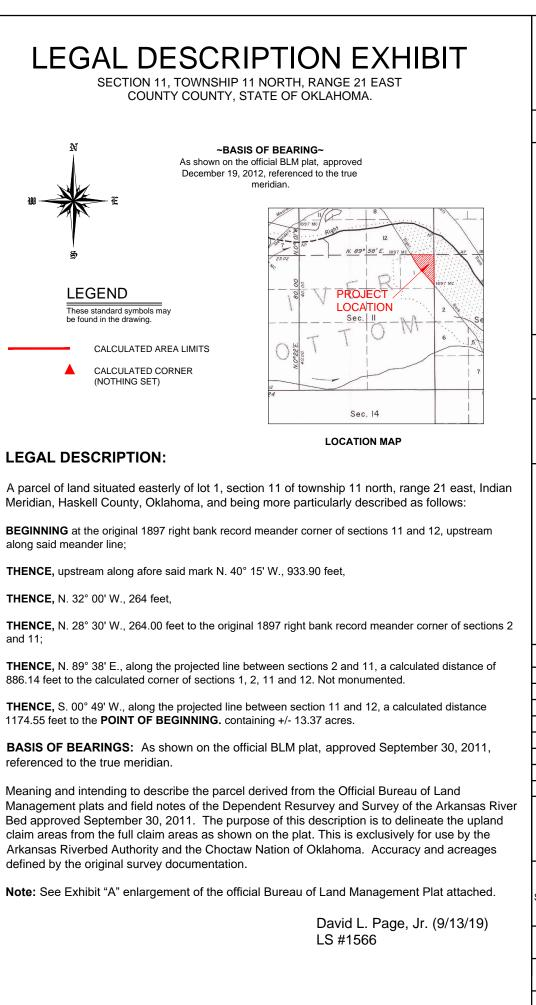




1. MEANING AND INTENDING TO DESCRIBE THE PARCEL DERIVED FROM THE OFFICIAL BUREAU OF LAND MANAGEMENT PLATS AND FIELDNOTES OF THE DEPENDENT RESURVEY AND SURVEY OF THE ARKANSAS RIVER BED APPROVED DECEMBER 19, 2012. THE PURPOSE OF THIS DESCRIPTION IS TO DELINEATE THE UPLAND CLAIM AREAS FROM THE FULL CLAIM AREAS AS SHOWN ON THE PLAT. THIS IS EXCLUSIVELY FOR USE BY THE ARKANSAS RIVERBED AUTHORITY AND THE CHOCTAW NATION OF OKLAHOMA. ACCURACY AND ACREAGES DEFINED BY THE ORIGINAL SURVEY DOCUMENTATION.

2. THIS IS NOT A BOUNDARY SURVEY AND IS NOT INTENDED TO BE USED AS A BOUNDARY SURVEY. NO FIELD WORK HAS BEEN DONE AND NO MONUMENTS HAVE BEEN VERIFIED OTHER THAN THOSE SHOWN ON THIS EXHIBIT.





LEGAL DESCRIPTION:

along said meander line:

THENCE, upstream along afore said mark N. 40° 15' W., 933.90 feet,

THENCE, N. 32° 00' W., 264 feet,

and 11;

886.14 feet to the calculated corner of sections 1, 2, 11 and 12. Not monumented.

1174.55 feet to the **POINT OF BEGINNING.** containing +/- 13.37 acres.

referenced to the true meridian.

defined by the original survey documentation.

124 SOUTH 8th AVENUE DURANT, OKLAHOMA 74701 (580) 920-9101 OR (580) 239-0176 FAX (580) 920-9121				
	DAVID L. PAGE JR. © 20 PROFESSIONAL LAND SURVEYOR #15 C.A. # 1991, EXPIRES 6-30-2021			
Su	rveyor's Seal			
	OFESSION			
	$\begin{array}{c} \begin{array}{c} \begin{array}{c} \begin{array}{c} \begin{array}{c} \begin{array}{c} \end{array} \\ \end{array} \\ \end{array} \\ \end{array} \\ \begin{array}{c} \begin{array}{c} \end{array} \\ \end{array} \\ \end{array} \\ \end{array} \\ \begin{array}{c} \begin{array}{c} \end{array} \\ \end{array} \\ \end{array} \\ \end{array} \\ \begin{array}{c} \begin{array}{c} \end{array} \\ \end{array} \\ \end{array} \\ \end{array} \\ \begin{array}{c} \end{array} \\ \end{array} \\ \end{array} \\ \begin{array}{c} \begin{array}{c} \end{array} \\ \end{array} \\ \end{array} \\ \end{array} \\ \begin{array}{c} \end{array} \\ \end{array} \\ \begin{array}{c} \end{array} \\ \end{array} \\ \end{array} \\ \begin{array}{c} \end{array} \\ \end{array} \\ \end{array} \\ \begin{array}{c} \end{array} \\ \end{array} \\ \begin{array}{c} \end{array} \\ \end{array} \\ \end{array} \\ \begin{array}{c} \end{array} \\ \end{array} \\ \begin{array}{c} \end{array} \\ \end{array} \\ \begin{array}{c} \end{array} \\ \end{array} \\ \end{array} \\ \begin{array}{c} \end{array} \\ \end{array} \\ \begin{array}{c} \end{array} \\ \end{array} \\ \end{array} \\ \begin{array}{c} \end{array} \\ \end{array} \\ \end{array} \\ \begin{array}{c} \end{array} \\ \end{array} \\ \end{array} \\ \end{array} \\ \begin{array}{c} \end{array} \\ \end{array} \\ \end{array} \\ \end{array} \\ \begin{array}{c} \end{array} \\ \end{array} \\ \end{array} \\ \end{array} \\ \begin{array}{c} \end{array} \\ \end{array} $	CTID.		
	9-	13 - 19 e signed		
	David A. Page DAVID L. PAGE, JR. P.L.S.	1566		
LOCATION SECTION 11 TOWNSHIP 11 NORTH, RANGE 21 EAST				
	HASKELL COUNTY			
GEN	ERAL NOTES			
SUBJE	CT TO EASEMENTS AND/OR RIGHTS-OF-WAY, EITI D, THEREOF.	HER RECORDED, OR		
NO UT THE AI	ILITIES OF ANY KIND HAVE BEEN LOCATED EXCEP BOVE PLAT	T THOSE SHOWN ON		
ON TH	ROLLING CORNERS FOR THIS LEGAL DESCRIPTION E LOCATION MAP			
ORIGI	IS NOT A VALID LEGAL DESCRIPTION WITHOU			
THIS P	ONS OF THIS PLAT ARE IN COLOR, PHOTO AND ELE LAT MAKE IT INVALID AND MAY ALTER ITS MEANING EXHIBIT AND LEGAL DESCRIPTION MEETS THE (
STANE	AND I AND LEGAL DESCRIPTION MELTS THE AARDS FOR THE PRACTICE OF LAND SURVEYING J IOMA STATE BOARD OF LICENSURE FOR PROFES AND SURVEYORS.	AS ADOPTED BY THE		
NO.	REVISION/ISSUE	DATE		
SURV	EY INFORMATION			
FIELD WORK PERFORMED: NONE DATE OF LAST SITE VISIT: NONE EXHIBIT COMPLETED: 9-13-19				
Project Name and Address ARKANSAS RIVER EXHIBIT SECTION 11, TOWNSHIP 11 NORTH, RANGE 21 EAST HASKELL COUNTY, STATE OF OKLAHOMA.				
SCALE	1"=1000'			
SHEET	NO. 1 OF 1			
DATE	9-13-19			

A parcel of land situated easterly of lot 1, section 11 of township 11 north, range 21 east, Indian Meridian, Haskell County, Oklahoma, and being more particularly described as follows:

BEGINNING at the original 1897 right bank record meander corner of sections 11 and 12, upstream along said meander line;

THENCE, upstream along afore said mark N. 40° 15' W., 933.90 feet,

THENCE, N. 32° 00' W., 264 feet,

THENCE, N. 28° 30' W., 264.00 feet to the original 1897 right bank record meander corner of sections 2 and 11;

THENCE, N. 89° 38' E., along the projected line between sections 2 and 11, a calculated distance of 886.14 feet to the calculated corner of sections 1, 2, 11 and 12. Not monumented.

THENCE, S. 00° 49' W., along the projected line between section 11 and 12, a calculated distance 1174.55 feet to the POINT OF BEGINNING. containing +/- 13.37 acres.

BASIS OF BEARINGS: As shown on the official BLM plat, approved September 30, 2011, referenced to the true meridian.

Meaning and intending to describe the parcel derived from the Official Bureau of Land Management plats and field notes of the Dependent Resurvey and Survey of the Arkansas River Bed approved September 30, 2011. The purpose of this description is to delineate the upland claim areas from the full claim areas as shown on the plat. This is exclusively for use by the Arkansas Riverbed Authority and the Choctaw Nation of Oklahoma. Accuracy and acreages defined by the original survey documentation.

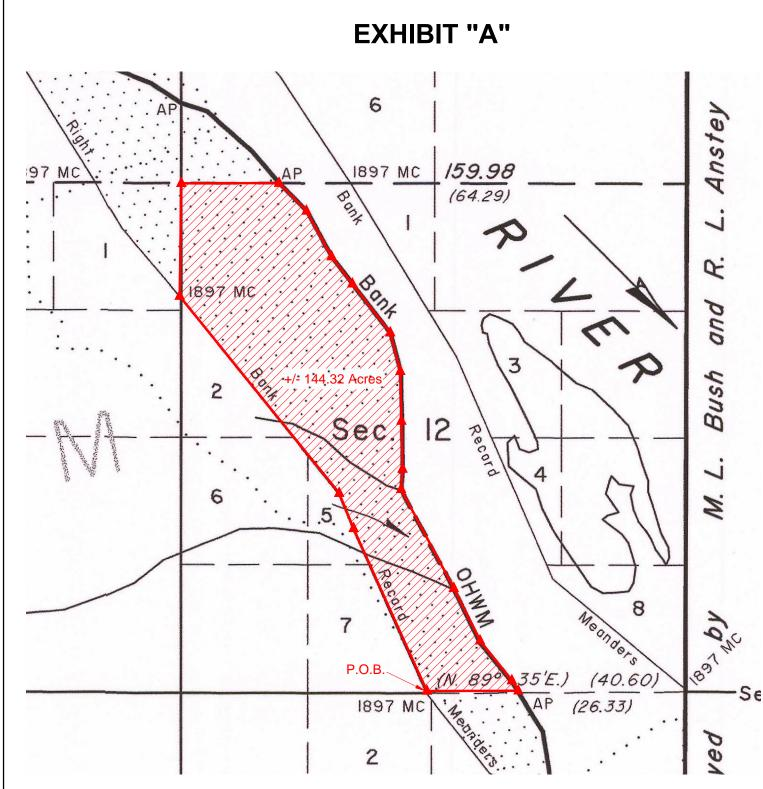
Note: See Exhibit "A" enlargement of the official Bureau of Land Management Plat attached.

David L. Page, Jr. (9/13/19) LS #1566

DAVID L. PAGE, JR. P.L.S


9-13-19 DATE SIGNED





1. MEANING AND INTENDING TO DESCRIBE THE PARCEL DERIVED FROM THE OFFICIAL BUREAU OF LAND MANAGEMENT PLATS AND FIELDNOTES OF THE DEPENDENT RESURVEY AND SURVEY OF THE ARKANSAS RIVER BED APPROVED DECEMBER 19, 2012. THE PURPOSE OF THIS DESCRIPTION IS TO DELINEATE THE UPLAND CLAIM AREAS FROM THE FULL CLAIM AREAS AS SHOWN ON THE PLAT. THIS IS EXCLUSIVELY FOR USE BY THE ARKANSAS RIVERBED AUTHORITY AND THE CHOCTAW NATION OF OKLAHOMA. ACCURACY AND ACREAGES DEFINED BY THE ORIGINAL SURVEY DOCUMENTATION.

2. THIS IS NOT A BOUNDARY SURVEY AND IS NOT INTENDED TO BE USED AS A BOUNDARY SURVEY. NO FIELD WORK HAS BEEN DONE AND NO MONUMENTS HAVE BEEN VERIFIED OTHER THAN THOSE SHOWN ON THIS EXHIBIT.



LEGAL DESCRIPTION EXI

SECTION 12, TOWNSHIP 11 NORTH, RANGE 21 EAS COUNTY COUNTY, STATE OF OKLAHOMA.

> ~BASIS C As shown on the off December 19, 2012

> > m

LEGAL DESCRIPTION:

A parcel of land situated in section 12 of township 11 north, range 21 east, Inc County, Oklahoma, and being more particularly described as follows:

BEGINNING at the original 1897 right bank record meander corner of sections 12 ar said meander line;

THENCE, upstream along afore said meander line, N. 24°15' W., 1857.90 feet,

THENCE, N. 22°15' W., 396.00 feet,

THENCE, N. 39°00' W., 2640.00 feet to the original 1897 right bank record meande and 12,

THENCE, N. 00°49' E. along the projected line between sections 11 and 12, a calcu feet to the calculated corner of sections 1, 2, 11 and 12. Not monumented,

THENCE, N. 89°50' E., 1018.73 feet to the angle point on the digitized 2003 right bamark of sections 1 and 12,

THENCE, downstream along afore said mark S. 44°31' E., 407.22 feet,

THENCE,	S. 28°44' E., 541.20 feet,
THENCE,	S. 37°30' E., 357.06 feet,
THENCE,	S. 37°47' E., 645.48 feet,
THENCE,	S. 14°39' E., 414.48 feet,
THENCE,	S. 01°15' E., 518.76 feet,
THENCE,	S. 01°15' E., 499.62 feet,
THENCE,	S. 03°57' W., 211.86 feet,
THENCE,	S. 28°02' E., 1168.20 feet,
THENCE,	S. 26°35' E., 609.84 feet,
THENCE,	S. 38°34' E., 531.96 feet,



LUCAI

THENCE, S. 32°23' E., 125.40 feet to the angle point on the digitized 2003 right bar mark of sections 12 and 13,

THENCE, S. 89°52' W, along the projected line between sections 12 and 13, a calcu feet to **POINT OF BEGINNING**, containing +/- 144.32 acres.

BASIS OF BEARINGS: As shown on the official BLM plat, approved Septem referenced to the true meridian.

Meaning and intending to describe the parcel derived from the Official Bureau plats and field notes of the Dependent Resurvey and Survey of the Arkansas September 30, 2011. The purpose of this description is to delineate the uplar full claim areas as shown on the plat. This is exclusively for use by the Arkansa and the Choctaw Nation of Oklahoma. Accuracy and acreages defined by the documentation.

Note: See Exhibit "A" enlargement of the official Bureau of Land Managemen

David L. Page, LS #1566

HIBIT	124 SOUTH 8th AVENUE DURANT, OKLAHOMA 74701 (580) 920-910 OR (580) 920-910 OR (580) 920-9176	
OF BEARING~ fficial BLM plat, approved 12, referenced to the true neridian.	DAVID L. PAGE JR. © 2019 PROFESSIONAL LAND SURVEYOR #1566 C.A. # 1991, EXPIRES 6-30-2021 Surveyor's Seal	
ndian Meridian, Haskell	SPORESSIONAL	
and 13, upstream along	DAVID 9-16-19 PAGE, JR. 1566 OKLAHOMA 80	
er corner of sections 11	DATE SIC	-19 Fined
culated distance of 1174.55	David A. Page - DAVID L. PAGE, JR. P.L.S. #566	
oank ordinary high-water	LOCATION SECTION 12 TOWNSHIP 11 NORTH, RANGE 21 EAST	
	HASKELL COUNTY	
PROJECT DCATION 10 10 10 10 10 10 10 10 10 10 10 10 10	SUBJECT TO EASEMENTS AND/OR RIGHTS-OF-WAY, EITHER REI IMPLIED, THEREOF. NO UTILITIES OF ANY KIND HAVE BEEN LOCATED EXCEPT THOSE THE ABOVE PLAT CONTROLLING CORNERS FOR THIS LEGAL DESCRIPTION ARE A ON THE LOCATION MAP THIS IS NOT A VALID LEGAL DESCRIPTION WITHOUT THE ORIGINAL SIGNATURE AND ORIGINAL SEAL PORTIONS OF THIS PLAT ARE IN COLOR, PHOTO AND ELECTRONIU THIS PLAT MAKE IT INVALID AND MAY ALTER ITS MEANING THIS EXHIBIT AND LEGAL DESCRIPTION MEETS THE OKLAHOI STANDARDS FOR THE PRACTICE OF LAND SURVEYING AS ADOF OKLAHOMA STATE BOARD OF LICENSURE FOR PROFESSIONAL AND LAND SURVEYORS. NO. REVISION/ISSUE	E SHOWN ON S INDICATED SURVEYORS C COPIES OF MA MINIMUM YTED BY THE
rveyed		
МАР		
ank ordinary high-water		
culated distance of 952.85		
	SURVEY INFORMATION FIELD WORK PERFORMED: DATE OF LAST SITE VISIT:	NONE
mber 30, 2011,		NONE -13–19
mber 30, 2011, u of Land Management s River Bed approved and claim areas from the asas Riverbed Authority be original survey		-13–19 21 EAST
u of Land Management River Bed approved and claim areas from the	EXHIBIT COMPLETED: 9- Project Name and Address ARKANSAS RIVER EXHIBIT SECTION 12, TOWNSHIP 11 NORTH, RANGE 2	-13–19 21 EAST
u of Land Management River Bed approved and claim areas from the asas Riverbed Authority	EXHIBIT COMPLETED: 9- Project Name and Address ARKANSAS RIVER EXHIBIT SECTION 12, TOWNSHIP 11 NORTH, RANGE 2 HASKELL COUNTY, STATE OF OKLAHOI SCALE	-13–19 21 EAST

A parcel of land situated in section 12 of township 11 north, range 21 east, Indian Meridian, Haskell County, Oklahoma, and being more particularly described as follows:

BEGINNING at the original 1897 right bank record meander corner of sections 12 and 13, upstream along said meander line;

THENCE, upstream along afore said meander line, N. 24°15' W., 1857.90 feet,

THENCE, N. 22°15' W., 396.00 feet,

THENCE, N. 39°00' W., 2640.00 feet to the original 1897 right bank record meander corner of sections 11 and 12,

THENCE, N. 00°49' E. along the projected line between sections 11 and 12, a calculated distance of 1174.55 feet to the calculated corner of sections 1, 2, 11 and 12. Not monumented,

THENCE, N. 89°50' E., 1018.73 feet to the angle point on the digitized 2003 right bank ordinary high-water mark of sections 1 and 12,

THENCE, downstream along afore said mark S. 44°31' E., 407.22 feet,

THENCE, S. 28°44' E., 541.20 feet,

THENCE, S. 37°30' E., 357.06 feet,

THENCE, S. 37°47' E., 645.48 feet,

THENCE, S. 14°39' E., 414.48 feet,

THENCE, S. 01°15' E., 518.76 feet,

- THENCE, S. 01°15' E., 499.62 feet,
- THENCE, S. 03°57' W., 211.86 feet,
- THENCE, S. 28°02' E., 1168.20 feet,

THENCE, S. 26°35' E., 609.84 feet,

THENCE, S. 38°34' E., 531.96 feet,

THENCE, S. 32°23' E., 125.40 feet to the angle point on the digitized 2003 right bank ordinary high-water mark of sections 12 and 13,

THENCE, S. 89°52' W, along the projected line between sections 12 and 13, a calculated distance of 952.85 feet to POINT OF BEGINNING, containing +/- 144.32 acres.

BASIS OF BEARINGS: As shown on the official BLM plat, approved September 30, 2011, referenced to the true meridian.

Meaning and intending to describe the parcel derived from the Official Bureau of Land Management plats and field notes of the Dependent Resurvey and Survey of the Arkansas River Bed approved September 30, 2011. The purpose of this description is to delineate the upland claim areas from the full claim areas as shown on the plat. This is exclusively for use by the Arkansas Riverbed Authority and the Choctaw Nation of Oklahoma. Accuracy and acreages defined by the original survey documentation.

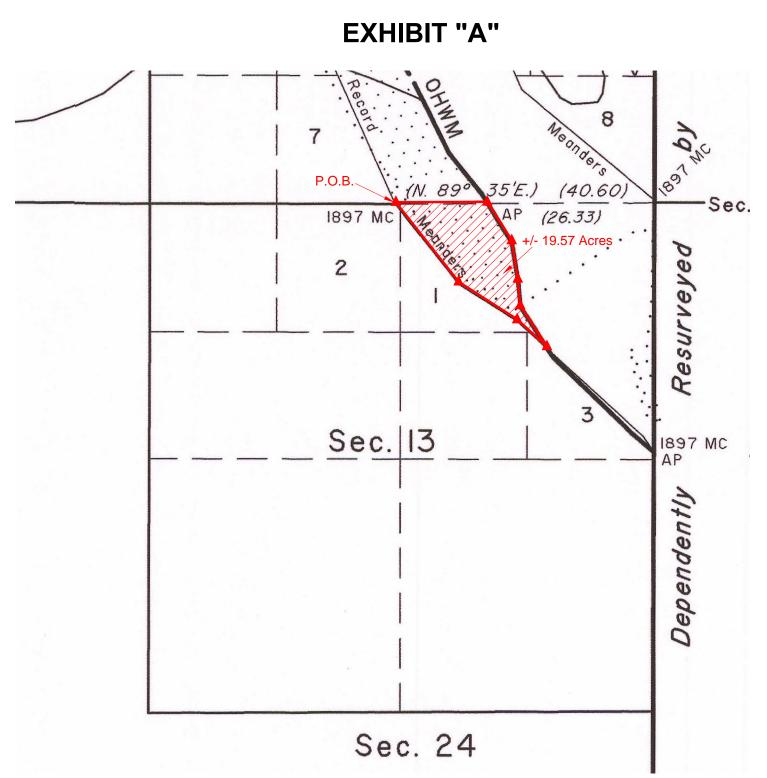
Note: See Exhibit "A" enlargement of the official Bureau of Land Management Plat attached.

David L. Page, Jr. (9/13/19) LS #1566

David A. Page -DAVID L. PAGE, JR. P.L.S. #150


9-13-19



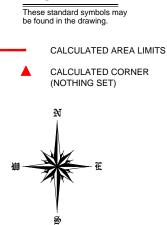


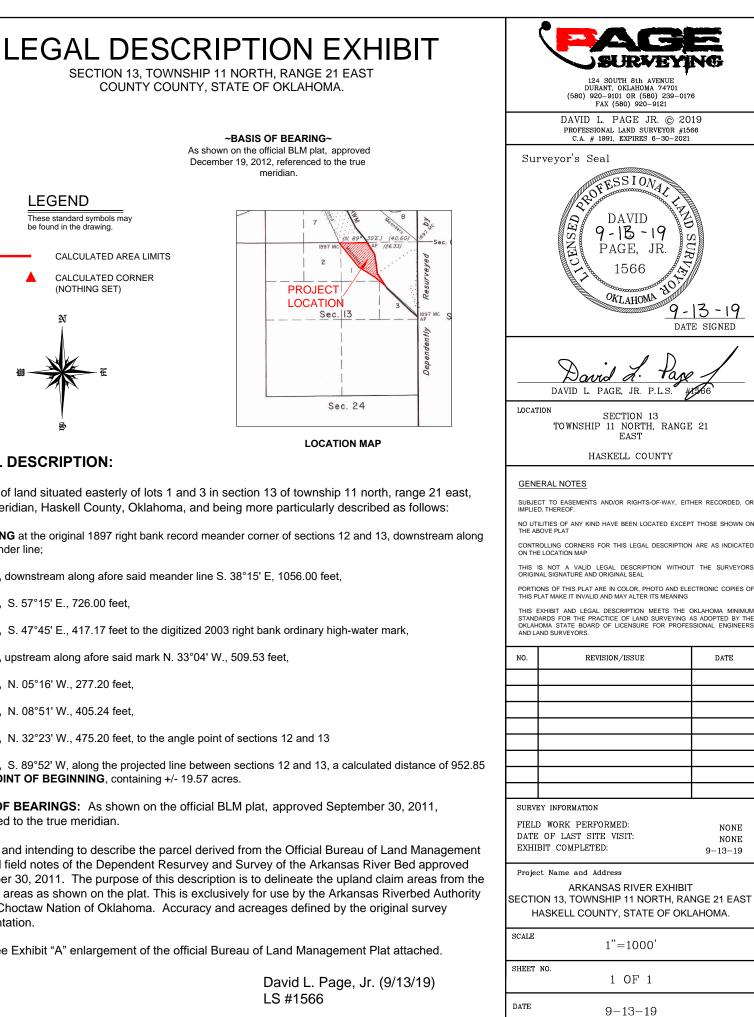
1. MEANING AND INTENDING TO DESCRIBE THE PARCEL DERIVED FROM THE OFFICIAL BUREAU OF LAND MANAGEMENT PLATS AND FIELDNOTES OF THE DEPENDENT RESURVEY AND SURVEY OF THE ARKANSAS RIVER BED APPROVED DECEMBER 19, 2012. THE PURPOSE OF THIS DESCRIPTION IS TO DELINEATE THE UPLAND CLAIM AREAS FROM THE FULL CLAIM AREAS AS SHOWN ON THE PLAT THIS IS EXCLUSIVELY FOR USE BY THE ARKANSAS RIVERBED AUTHORITY AND THE CHOCTAW NATION OF OKLAHOMA. ACCURACY AND ACREAGES DEFINED BY THE ORIGINAL SURVEY DOCUMENTATION.

2. THIS IS NOT A BOUNDARY SURVEY AND IS NOT INTENDED TO BE USED AS A BOUNDARY SURVEY. NO FIELD WORK HAS BEEN DONE AND NO MONUMENTS HAVE BEEN VERIFIED OTHER THAN THOSE SHOWN ON THIS EXHIBIT.



SECTION 13, TOWNSHIP 11 NORTH, RANGE 21 EAST COUNTY COUNTY, STATE OF OKLAHOMA. ~BASIS OF BEARING~ As shown on the official BLM plat, approved December 19, 2012, referenced to the true meridian LEGEND





NONE

NONE

LEGAL DESCRIPTION:

A parcel of land situated easterly of lots 1 and 3 in section 13 of township 11 north, range 21 east, Indian Meridian, Haskell County, Oklahoma, and being more particularly described as follows:

BEGINNING at the original 1897 right bank record meander corner of sections 12 and 13, downstream along said meander line:

THENCE, downstream along afore said meander line S. 38°15' E, 1056.00 feet,

THENCE, S. 57°15' E., 726.00 feet,

THENCE, S. 47°45' E., 417.17 feet to the digitized 2003 right bank ordinary high-water mark,

THENCE, upstream along afore said mark N. 33°04' W., 509.53 feet,

THENCE, N. 05°16' W., 277.20 feet,

THENCE, N. 08°51' W., 405.24 feet,

THENCE, N. 32°23' W., 475.20 feet, to the angle point of sections 12 and 13

THENCE, S. 89°52' W, along the projected line between sections 12 and 13, a calculated distance of 952.85 feet to POINT OF BEGINNING, containing +/- 19.57 acres.

BASIS OF BEARINGS: As shown on the official BLM plat, approved September 30, 2011, referenced to the true meridian.

Meaning and intending to describe the parcel derived from the Official Bureau of Land Management plats and field notes of the Dependent Resurvey and Survey of the Arkansas River Bed approved September 30, 2011. The purpose of this description is to delineate the upland claim areas from the full claim areas as shown on the plat. This is exclusively for use by the Arkansas Riverbed Authority and the Choctaw Nation of Oklahoma. Accuracy and acreages defined by the original survey documentation.

Note: See Exhibit "A" enlargement of the official Bureau of Land Management Plat attached.

A parcel of land situated easterly of lots 1 and 3 in section 13 of township 11 north, range 21 east, Indian Meridian, Haskell County, Oklahoma, and being more particularly described as follows:

BEGINNING at the original 1897 right bank record meander corner of sections 12 and 13, downstream along said meander line:

THENCE, downstream along afore said meander line S. 38°15' E, 1056.00 feet,

THENCE, S. 57°15' E., 726.00 feet,

THENCE, S. 47°45' E., 417.17 feet to the digitized 2003 right bank ordinary high-water mark,

THENCE, upstream along afore said mark N. 33°04' W., 509.53 feet,

THENCE, N. 05°16' W., 277.20 feet,

THENCE, N. 08°51' W., 405.24 feet,

THENCE, N. 32°23' W., 475.20 feet, to the angle point of sections 12 and 13

THENCE, S. 89°52' W, along the projected line between sections 12 and 13, a calculated distance of 952.85 feet to POINT OF BEGINNING, containing +/- 19.57 acres.

BASIS OF BEARINGS: As shown on the official BLM plat, approved September 30, 2011, referenced to the true meridian.

Meaning and intending to describe the parcel derived from the Official Bureau of Land Management plats and field notes of the Dependent Resurvey and Survey of the Arkansas River Bed approved September 30, 2011. The purpose of this description is to delineate the upland claim areas from the full claim areas as shown on the plat. This is exclusively for use by the Arkansas Riverbed Authority and the Choctaw Nation of Oklahoma. Accuracy and acreages defined by the original survey documentation.

Note: See Exhibit "A" enlargement of the official Bureau of Land Management Plat attached.

David L. Page, Jr. (9/13/19) LS #1566

David L. 9-13-19

DAVID L. PAGE, JR. P.L.S

DATE SIGNED

