
### ~BASIS OF BEARING~

As shown on the official BLM plat, approved April 20, 2012, referenced to the true meridian.

## LEGAL DESCRIPTION EXHIBIT

SECTION 24, TOWNSHIP 13 NORTH, RANGE 19 EAST MUSKOGEE COUNTY, STATE OF OKLAHOMA.



#### LEGAL DESCRIPTION:

A parcel of land situated in section 24 of township 13 north, range 19 east, Indian Meridian, Muskogee County, Oklahoma, being the wet bed acres of section 24, and being more particularly described as follows:

**BEGINNING** at the angle point of section 24 of range 19E and section 19 of range 20E, at the digitized 2003 right bank ordinary high-water mark, upstream along said mark in section 24:

**THENCE**, upstream along aforesaid mark, N. 69°19' W., 255.42 feet;

THENCE, N. 78°06' W., 334.62 feet;

THENCE, N. 73°28' W., 286.44 feet;

THENCE, N. 81°18' W., 322.74 feet;

THENCE, N. 44°11' W., 235.62 feet;

THENCE. N. 64°44' W., 317,46 feet:

THENCE, N. 72°42' W., 184.80 feet;

THENCE, N. 79°13' W., 509.52 feet;

**THENCE**, S. 79°09' W., 104.94 feet;

 $\textbf{THENCE}, \, \text{S. } 89^{\circ}42' \, \, \text{W., } 245.52 \, \text{feet};$ 

**THENCE**, N. 72°05' W., 300.30 feet;

**THENCE**, N. 87°04' W., 267.96 feet;

THENCE, N. 69°26' W., 386.76 feet;

THENCE, N. 79°43' W., 326.70 feet;

THENCE, S. 81°43' W., 202.62 feet;

THENCE, N. 70°49' W., 299.64 feet;

THENCE, N. 42°34' W., 319.44 feet;

THENCE, N. 58°03' W., 574.86 feet;

**THENCE**, N. 54°14' W., 248.16 feet to the angle point of sections 23 and 24, at the digitized 2003 right bank ordinary high-water mark;

**THENCE**, N. 00°01' E., along the line between sections 23 and 24, 1552.32 feet to the corner of sections 13, 14, 23, and 24;

**THENCE**, S. 89°39' E., along the line between sections 13 and 24, 307.758 feet to the angle point of sections 13 and 24, at the digitized 2003 right bank ordinary high-water mark:

**THENCE**, upstream along aforesaid mark, S. 08°28' E., 36.30 feet;

### LEGAL DESCRIPTION CONTINUED:

THENCE, S. 55°35' E., 95.04 feet;

THENCE, N. 84°25' E., 186.12 feet;

**THENCE**, S. 57°37' E., 186.78 feet;

THENCE, S. 54°27' E., 231.00 feet; THENCE, S. 72°13' E., 143.22 feet:

THENCE, S. 81°14' E., 85.14 feet:

THENCE, S. 18°14' E., 83.16 feet:

THENCE. S. 59°51' E., 90.42 feet:

**THENCE**, S. 66°52' E., 74.58 feet;

**THENCE**, N. 43°11' E., 76.56 feet;

**THENCE**, N. 68°51' W., 131.34 feet;

**THENCE**, N. 44°55' W., 196.68 feet;

THENCE. N. 19°51' W., 116.82 feet:

THENCE, N. 74°12' W., 83.82 feet;

**THENCE**, N. 19°34' W., 145.86 feet to the angle point of sections 13 and 24, at the digitized 2003 right bank ordinary high-water mark;

**THENCE**, S. 89°39' E., along the line between sections 13 and 24, 4329.006 feet to the corner of sections 13 and 24 of range 19E and sections 18 and 19 of range 20E;

**THENCE**, S.  $00^{\circ}02^{\circ}$  W., along the line between sections 19 and 24, 3297.36 feet to the **POINT OF BEGINNING**, containing  $\pm 304.93$  acres.

**BASIS OF BEARINGS:** As shown on the official BLM plat, approved April 20, 2012, referenced to the true meridian.

Meaning and intending to describe the parcel derived from the Official Bureau of Land Management plats and field notes of the Dependent Resurvey and Survey of the Arkansas River Bed approved April 20, 2012. The purpose of this description is to describe the wet bed areas as shown on the plat. This is exclusively for use by the Arkansas Riverbed Authority and the Cherokee Nation of Oklahoma. Accuracy and acreages defined by the original survey documentation.

**Note:** See Exhibit "A" enlargement of the official Bureau of Land Management Plat attached.

David L. Page, Jr. (6/30/22)

## SURVEYOR'S SPECIAL NOTE:

1. MEANING AND INTENDING TO DESCRIBE THE PARCEL DERIVED FROM THE OFFICIAL BUREAU OF LAND MANAGEMENT PLATS AND FIELDNOTES OF THE DEPENDENT RESURVEY AND SURVEY OF THE ARKANSAS RIVER BED APPROVED APRIL 20, 2012. THE PURPOSE OF THIS DESCRIPTION IS TO DESCRIBE THE WET BED AREAS AS SHOWN ON THE PLAT. THIS IS EXCLUSIVELY FOR USE BY THE ARKANSAS RIVERBED AUTHORITY AND THE CHEROKEE NATION OF OKLAHOMA. ACCURACY AND ACREAGES DEFINED BY THE ORIGINAL SURVEY DOCUMENTATION.

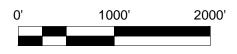
2. THIS IS NOT A BOUNDARY SURVEY AND IS NOT INTENDED TO BE USED AS A BOUNDARY SURVEY. NO FIELD WORK HAS BEEN DONE AND NO MONUMENTS HAVE BEEN VERIFIED.

## LEGEND

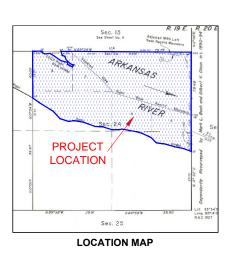
These standard symbols may be found in the drawing.

CALCULATED AREA LIMITS

CALCULATED CORNER








# SURVEYING

124 SOUTH 8th AVENUE DURANT, OKLAHOMA 74701 (580) 920-9101 OR (580) 239-0176 FAX (580) 920-9121

DAVID L. PAGE JR. © 2022 PROFESSIONAL LAND SURVEYOR #1566 C.A. # 1991, EXPIRES 6-30-2023

Surveyor's Seal



David J. Page Jage JR. P.L.S. #566

LOCATION

SECTION 24 TOWNSHIP 13 NORTH, RANGE 19 EAST

MUSKOGEE COUNTY

## GENERAL NOTES

SUBJECT TO EASEMENTS AND/OR RIGHTS-OF-WAY, EITHER RECORDED, O

CONTROLLING CORNERS FOR THIS LEGAL DESCRIPTION ARE AS INDICATED ON THE LOCATION MAP

THIS IS NOT A VALID LEGAL DESCRIPTION WITHOUT THE SURVEYORS ORIGINAL SIGNATURE AND ORIGINAL SEAL

PORTIONS OF THIS PLAT ARE IN COLOR, PHOTO AND ELECTRONIC COPIES OF

THIS PLAT MAKE IT INVALID AND MAY ALTER ITS MEANING

THIS EXHIBIT AND LEGAL DESCRIPTION MEETS THE OKLAHOMA MINIMUM STANDARDS FOR THE PRACTICE OF LAND SURVEYING AS ADOPTED BY THE OKLAHOMA STATE BOARD OF LICENSURE FOR PROFESSIONAL ENGINEERS AND LAND SURVEYORS.

NO.	REVISION/ISSUE	DATE
CHDV	EV INFORMATION	

SURVEY INFORMATION

FIELD WORK PERFORMED:
DATE OF LAST SITE VISIT:
EXHIBIT COMPLETED:

NONE 6-30-22

NONE

Project Name and Address

ARKANSAS RIVER EXHIBIT SECTION 24, TOWNSHIP 13 NORTH, RANGE 19 EAST MUSKOGEE COUNTY, STATE OF OKLAHOMA.

SCALE

1"=1000'

SHEET NO

1 OF 1

DATE 6-30-22

A parcel of land situated in section 24 of township 13 north, range 19 east, Indian Meridian, Muskogee County, Oklahoma, being the wet bed acres of section 24, and being more particularly described as follows:

**BEGINNING** at the angle point of section 24 of range 19E and section 19 of range 20E, at the digitized 2003 right bank ordinary high-water mark, upstream along said mark in section 24·

**THENCE**, upstream along aforesaid mark, N. 69°19' W., 255.42 feet:

THENCE, N. 78°06' W., 334.62 feet;

THENCE, N. 73°28' W., 286.44 feet;

THENCE, N. 81°18' W., 322.74 feet;

THENCE, N. 44°11' W., 235.62 feet;

THENCE, N. 64°44' W., 317.46 feet;

THENCE, N. 72°42' W., 184.80 feet;

THENCE, N. 79°13' W., 509.52 feet;

**THENCE**, S. 79°09' W., 104.94 feet;

THENCE, S. 89°42' W., 245.52 feet;

THENCE, N. 72°05' W., 300.30 feet;

**THENCE**, N. 87°04' W., 267.96 feet;

**THENCE**, N. 69°26' W., 386.76 feet;

 $\textbf{THENCE},\,N.\,79^{\circ}43'\,W.,\,326.70\,\,\text{feet};$ 

**THENCE**, S. 81°43' W., 202.62 feet;

**THENCE**, N. 70°49' W., 299.64 feet; **THENCE**, N. 42°34' W., 319.44 feet;

**THENCE**, N. 58°03' W., 574.86 feet;

**THENCE**, N. 54°14' W., 248.16 feet to the angle point of sections 23 and 24, at the digitized 2003 right bank ordinary high-water mark;

**THENCE**, N. 00°01' E., along the line between sections 23 and 24, 1552.32 feet to the corner of sections 13, 14, 23, and 24:

**THENCE**, S. 89°39' E., along the line between sections 13 and 24, 307.758 feet to the angle point of sections 13 and 24, at the digitized 2003 right bank ordinary high-water mark;

**THENCE**, upstream along aforesaid mark, S. 08°28' E., 36.30 feet;

### LEGAL DESCRIPTION CONTINUED:

THENCE, S. 55°35' E., 95.04 feet;

THENCE, N. 84°25' E., 186.12 feet;

THENCE, S. 57°37' E., 186.78 feet;

THENCE, S. 54°27' E., 231.00 feet;

THENCE, S. 72°13' E., 143.22 feet;

 $\textbf{THENCE}, \, S. \, 81^{\circ}14' \, E., \, 85.14 \, feet;$ 

**THENCE**, S. 18°14' E., 83.16 feet;

**THENCE**, S. 59°51' E., 90.42 feet;

**THENCE**, S. 66°52' E., 74.58 feet;

 $\textbf{THENCE}, \, \text{N. } 43^{\circ} 11^{\prime} \, \text{E., } 76.56 \, \text{feet};$ 

 $\textbf{THENCE},\,N.\,68^{\circ}51'\,W.,\,131.34\;\text{feet};$ 

**THENCE**, N. 44°55' W., 196.68 feet;

 $\textbf{THENCE},\,N.\,\,19^{\circ}51'\,\,W.,\,\,116.82\,\,feet;$ 

THENCE, N. 74°12' W., 83.82 feet;

**THENCE**, N. 19°34' W., 145.86 feet to the angle point of sections 13 and 24, at the digitized 2003 right bank ordinary high-water mark:

**THENCE**, S. 89°39' E., along the line between sections 13 and 24, 4329.006 feet to the corner of sections 13 and 24 of range 19E and sections 18 and 19 of range 20E;

**THENCE**, S. 00°02' W., along the line between sections 19 and 24, 3297.36 feet to the **POINT OF BEGINNING**, containing ±304.93 acres.

**BASIS OF BEARINGS:** As shown on the official BLM plat, approved April 20, 2012, referenced to the true meridian.

Meaning and intending to describe the parcel derived from the Official Bureau of Land Management plats and field notes of the Dependent Resurvey and Survey of the Arkansas River Bed approved April 20, 2012. The purpose of this description is to describe the wet bed areas as shown on the plat. This is exclusively for use by the Arkansas Riverbed Authority and the Cherokee Nation of Oklahoma. Accuracy and acreages defined by the original survey documentation.

**Note:** See Exhibit "A" enlargement of the official Bureau of Land Management Plat attached.

David L. Page, Jr. (6/30/22) LS #1566

David d. Page / DAVID L. PAGE, JR. P.L.S. #5566

6-30-22

DATE SIGNED




## ~BASIS OF BEARING~

As shown on the official BLM plat, approved April 20, 2012, referenced to the true meridian.

# LEGAL DESCRIPTION EXHIBIT

SECTION 13, TOWNSHIP 13 NORTH, RANGE 19 EAST MUSKOGEE COUNTY, STATE OF OKLAHOMA.



### **LEGAL DESCRIPTION:**

A parcel of land situated in section 13 of township 13 north, range 19 east, Indian Meridian, Muskogee County, Oklahoma, being the wet bed acres of section 13, and being more particularly described as follows:

**BEGINNING** at the angle point of sections 12 and 13, at the digitized 2003 left bank ordinary high-water mark, upstream along said mark in section 13;

THENCE, upstream along aforesaid mark, S. 54°47' W., 59,40 feet:

THENCE, S. 84°01' W., 191,40 feet:

THENCE, N. 58°07' W., 106,26 feet to the angle point of sections 12 and 13, at the digitized 2003 left bank ordinary high-water mark;

THENCE, N. 89°41' W., along the line between sections 12 and 13, 260.70 feet to the angle point of sections 12 and 13, at the digitized 2003 left bank ordinary high-water mark, upstream along said mark in section

THENCE, upstream along aforesaid mark, S. 53°29' W., 106,92 feet:

**THENCE**, S. 07°51' W., 54.78 feet;

THENCE, S. 39°58' W., 56.76 feet;

THENCE, S. 77°40' W., 494.34 feet;

THENCE, N. 88°28' W., 157.74 feet;

THENCE, S. 49°20' W., 143.88 feet;

THENCE, S. 77°12' W., 52.14 feet;

THENCE, N. 62°54' W., 97.02 feet;

THENCE, N. 28°04' W., 376.20 feet to the angle point of sections 12 and 13, at the digitized 2003 left bank ordinary high-water mark;

THENCE, N. 89°41' W., along the line between sections 12 and 13. 1664.52 feet to the corner of sections 11. 12.

THENCE, S. 00°03' E., along the line between sections 13 and 14, 4725.60 feet to the angle point of sections 13 and 14, at the digitized 2003 right bank ordinary high-water mark, downstream along said mark in section 13:

#### LEGAL DESCRIPTION CONTINUED:

E., 30,36 feet:

THENCE, S. 40°02' E., 200.64 feet;

THENCE, S. 67°58' E., 387.42 feet;

THENCE, S. 69°38' E., 209.88 feet to the angle point of sections 13 and 24, at the digitized 2003 right bank ordinary high-water mark:

THENCE, S. 89°39' E., along the line between sections 13 and 24, 4329.006 feet to the corner of sections 13 and 24 of range 19E and sections 18 and 19 of range 20E:

THENCE, N. 00°02' E., along the line between sections 13 and 18, 5283.96 feet to the corner of sections 12 and 13 of range 19E and sections 7 and 18 of range

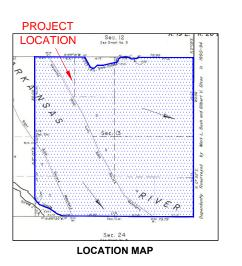
THENCE, N. 89°41' W., along the line between sections 12 and 13, 1821.60 feet to the POINT OF BEGINNING, containing ±627.36 acres.

BASIS OF BEARINGS: As shown on the official BLM plat, approved April 20, 2012, referenced to the true

Meaning and intending to describe the parcel derived from the Official Bureau of Land Management plats and field notes of the Dependent Resurvey and Survey of the Arkansas River Bed approved April 20, 2012. The purpose of this description is to describe the wet bed areas as shown on the plat. This is exclusively for use by the Arkansas Riverbed Authority and the Cherokee Nation of Oklahoma. Accuracy and acreages defined by the original survey documentation.

Note: See Exhibit "A" enlargement of the official Bureau of Land Management Plat attached.

> David L. Page, Jr. (6/30/22) LS #1566



THENCE, downstream along aforesaid mark, S. 42°39'

THENCE, S. 54°28' E., 192.72 feet;

THENCE, S. 54°26' E., 92.40 feet;

SCALE

FIELD WORK PERFORMED: DATE OF LAST SITE VISIT: EXHIBIT COMPLETED:

SURVEY INFORMATION

NONE 6 - 30 - 22

NONE

DATE

Project Name and Address

ARKANSAS RIVER EXHIBIT SECTION 13, TOWNSHIP 13 NORTH, RANGE 19 EAST MUSKOGEE COUNTY, STATE OF OKLAHOMA.

124 SOUTH 8th AVENUE DURANT, OKLAHOMA 74701 (580) 920-9101 OR (580) 239-0176 FAX (580) 920-9121

DAVID L. PAGE JR. © 2022

PROFESSIONAL LAND SURVEYOR #1566 C.A. # 1991, EXPIRES 6-30-2023

ESSION

6-30-22

PAGE, JR.

1566

OKLAHOMA

DAVID L. PAGE, JR. P.L.S.

SECTION 13 TOWNSHIP 13 NORTH, RANGE 19 EAST

MUSKOGEE COUNTY

SUBJECT TO EASEMENTS AND/OR RIGHTS-OF-WAY, EITHER RECORDED, OF

NO UTILITIES OF ANY KIND HAVE BEEN LOCATED EXCEPT THOSE SHOWN ON THE ABOVE PLAT

CONTROLLING CORNERS FOR THIS LEGAL DESCRIPTION ARE AS INDICATED ON THE LOCATION MAP

THIS IS NOT A VALID LEGAL DESCRIPTION WITHOUT THE SURVEYORS ORIGINAL SIGNATURE AND ORIGINAL SEAL

PORTIONS OF THIS PLAT ARE IN COLOR, PHOTO AND ELECTRONIC COPIES OF

THIS EXHIBIT AND LEGAL DESCRIPTION MEETS THE OKLAHOMA MINIMUM

STANDARDS FOR THE PRACTICE OF LAND SURVEYING AS ADOPTED BY THE OKLAHOMA STATE BOARD OF LICENSURE FOR PROFESSIONAL ENGINEERS

THIS PLAT MAKE IT INVALID AND MAY ALTER ITS MEANING

REVISION/ISSUE

LOCATION

GENERAL NOTES

6-30-22

DATE SIGNED

Surveyor's Seal

1"=1000 SHEET NO.

1 OF 1

DATE 6 - 30 - 22

## SURVEYOR'S SPECIAL NOTE:

1. MEANING AND INTENDING TO DESCRIBE THE PARCEL DERIVED FROM THE OFFICIAL BUREAU OF LAND MANAGEMENT PLATS AND FIELDNOTES OF THE DEPENDENT RESURVEY AND SURVEY OF THE ARKANSAS RIVER BED APPROVED APRIL 20, 2012. THE PURPOSE OF THIS DESCRIPTION IS TO DESCRIBE THE WET BED AREAS AS SHOWN ON THE PLAT. THIS IS EXCLUSIVELY FOR USE BY THE ARKANSAS RIVERBED AUTHORITY AND THE CHEROKEE NATION OF OKLAHOMA. ACCURACY AND ACREAGES DEFINED BY THE ORIGINAL SURVEY DOCUMENTATION.

2. THIS IS NOT A BOUNDARY SURVEY AND IS NOT INTENDED TO BE USED AS A BOUNDARY SURVEY. NO FIELD WORK HAS BEEN DONE AND NO MONUMENTS HAVE BEEN VERIFIED.

## LEGEND

These standard symbols may

CALCULATED AREA LIMITS CALCULATED CORNER



A parcel of land situated in section 13 of township 13 north, range 19 east, Indian Meridian, Muskogee County, Oklahoma, being the wet bed acres of section 13, and being more particularly described as follows:

**BEGINNING** at the angle point of sections 12 and 13, at the digitized 2003 left bank ordinary high-water mark, upstream along said mark in section 13;

**THENCE**, upstream along aforesaid mark, S. 54°47′ W., 59.40 feet

THENCE, S. 84°01' W., 191.40 feet;

**THENCE**, N. 58°07' W., 106.26 feet to the angle point of sections 12 and 13, at the digitized 2003 left bank ordinary high-water mark:

**THENCE**, N. 89°41' W., along the line between sections 12 and 13, 260.70 feet to the angle point of sections 12 and 13, at the digitized 2003 left bank ordinary high-water mark, upstream along said mark in section 13:

**THENCE**, upstream along aforesaid mark, S. 53°29' W., 106.92 feet:

THENCE, S. 07°51' W., 54.78 feet;

THENCE, S. 39°58' W., 56,76 feet:

THENCE, S. 77°40' W., 494.34 feet;

THENCE, N. 88°28' W., 157.74 feet;

THENCE, S. 49°20' W., 143.88 feet;

THENCE, S. 77°12' W., 52.14 feet;

THENCE, N. 62°54' W., 97.02 feet;

**THENCE**, N. 28°04' W., 376.20 feet to the angle point of sections 12 and 13, at the digitized 2003 left bank ordinary high-water mark;

**THENCE**, N. 89°41' W., along the line between sections 12 and 13, 1664.52 feet to the corner of sections 11, 12, 13, and 14;

**THENCE**, S. 00°03′ E., along the line between sections 13 and 14, 4725.60 feet to the angle point of sections 13 and 14, at the digitized 2003 right bank ordinary high-water mark, downstream along said mark in section 13;

### **LEGAL DESCRIPTION CONTINUED:**

**THENCE**, downstream along aforesaid mark, S. 42°39' E., 30.36 feet:

THENCE, S. 40°02' E., 200.64 feet;

THENCE, S. 67°58' E., 387.42 feet;

THENCE, S. 54°28' E., 192.72 feet;

THENCE, S. 54°26' E., 92.40 feet;

**THENCE**, S. 69°38' E., 209.88 feet to the angle point of sections 13 and 24, at the digitized 2003 right bank ordinary high-water mark;

**THENCE**, S. 89°39' E., along the line between sections 13 and 24, 4329.006 feet to the corner of sections 13 and 24 of range 19E and sections 18 and 19 of range 20E;

**THENCE**, N. 00°02' E., along the line between sections 13 and 18, 5283.96 feet to the corner of sections 12 and 13 of range 19E and sections 7 and 18 of range 20E;

**THENCE**, N. 89°41' W., along the line between sections 12 and 13, 1821.60 feet to the POINT OF BEGINNING, containing ±627.36 acres.

**BASIS OF BEARINGS:** As shown on the official BLM plat, approved April 20, 2012, referenced to the true meridian.

Meaning and intending to describe the parcel derived from the Official Bureau of Land Management plats and field notes of the Dependent Resurvey and Survey of the Arkansas River Bed approved April 20, 2012. The purpose of this description is to describe the wet bed areas as shown on the plat. This is exclusively for use by the Arkansas Riverbed Authority and the Cherokee Nation of Oklahoma. Accuracy and acreages defined by the original survey documentation.

**Note:** See Exhibit "A" enlargement of the official Bureau of Land Management Plat attached.

David L. Page, Jr. (6/30/22) LS #1566

David J. Page / DAVID L. PAGE, JR. P.L.S. #566

DATE SIGNED

DAVID
G-30-22
PAGE, JR.
1566
OKLAHOMA
801

Sec. 12

See Sheet No. 3

N.89°41'W. AI

18.32

## ~BASIS OF BEARING~

K. ZU L

9

.0661

K. 19 E.

As shown on the official BLM plat, approved April 20, 2012, referenced to the true meridian.

## LEGAL DESCRIPTION EXHIBIT

SECTION 13, TOWNSHIP 13 NORTH, RANGE 19 EAST MUSKOGEE COUNTY, STATE OF OKLAHOMA.

## LEGAL DESCRIPTION:

A parcel of land situated in section 13 of township 13 north, range 19 east, Indian Meridian, Muskogee County, Oklahoma, being the wet bed acres of section 13, and being more particularly described as follows:

**BEGINNING** at the angle point of sections 13 and 14, at the digitized 2003 right bank ordinary high-water mark, downstream along said mark in section 13;

THENCE, downstream along aforesaid mark, S. 48°42' E., 68.64 feet;

THENCE, S. 54°26' E., 123.42 feet; THENCE, S. 28°30' E., 120.12 feet; THENCE, S. 45°12' E., 134.64 feet;

**THENCE**, S. 08°28' E., 22.44 feet to the angle point of sections 13 and 24, at the digitized 2003 right bank ordinary high-water mark;

**THENCE**, N. 89°39' W., along the line between sections 13 and 24, 307.758 feet to the corner of sections 13, 14, 23, and 24:

**THENCE**, N. 00°03' W., along the line between sections 13 and 14, 337.92 feet to the **POINT OF BEGINNING**, containing ±1.34 acres.

**BASIS OF BEARINGS:** As shown on the official BLM plat, approved April 20, 2012, referenced to the true meridian.

Meaning and intending to describe the parcel derived from the Official Bureau of Land Management plats and field notes of the Dependent Resurvey and Survey of the Arkansas River Bed approved April 20, 2012. The purpose of this description is to describe the wet bed areas as shown on the plat. This is exclusively for use by the Arkansas Riverbed Authority and the Cherokee Nation of Oklahoma. Accuracy and acreages defined by the original survey documentation.

Note: See Exhibit "A" enlargement of the official Bureau of Land Management Plat attached.

David L. Page, Jr. (6/30/22) LS #1566

# W






124 SOUTH 8th AVENUE DURANT, OKLAHOMA 74701 (580) 920-9101 OR (580) 239-0176 FAX (580) 920-9121

DAVID L. PAGE JR. © 2022 PROFESSIONAL LAND SURVEYOR #1566 C.A. # 1991, EXPIRES 6-30-2023

Surveyor's Seal



David d. Page

DAVID L. PAGE, JR. P.L.S. #566

DATE SIGNED

## LOCATION

SECTION 13 TOWNSHIP 13 NORTH, RANGE 19 EAST

MUSKOGEE COUNTY

## GENERAL NOTES

SUBJECT TO EASEMENTS AND/OR RIGHTS-OF-WAY, EITHER RECORDED, OF

NO UTILITIES OF ANY KIND HAVE BEEN LOCATED EXCEPT THOSE SHOWN OF THE ABOVE PLAT

CONTROLLING CORNERS FOR THIS LEGAL DESCRIPTION ARE AS INDICATED ON THE LOCATION MAP

THIS IS NOT A VALID LEGAL DESCRIPTION WITHOUT THE SURVEYORS ORIGINAL SIGNATURE AND ORIGINAL SEAL

PORTIONS OF THIS PLAT ARE IN COLOR, PHOTO AND ELECTRONIC COPIES OF THIS PLAT MAKE IT INVALID AND MAY ALTER ITS MEANING

THIS EXHIBIT AND LEGAL DESCRIPTION MEETS THE OKLAHOMA MINIMUM STANDARDS FOR THE PRACTICE OF LAND SURVEYING AS ADOPTED BY THE OKLAHOMA STATE BOARD OF LICENSURE FOR PROFESSIONAL ENGINEERS AND LAND SURVEYORS.

NO.	REVISION/ISSUE	DATE	
OLIDATIV INTODUCATION			

SURVEY INFORMATION

FIELD WORK PERFORMED: DATE OF LAST SITE VISIT: EXHIBIT COMPLETED:

NONE 6-30-22

NONE

Project Name and Address

ARKANSAS RIVER EXHIBIT SECTION 13, TOWNSHIP 13 NORTH, RANGE 19 EAST MUSKOGEE COUNTY, STATE OF OKLAHOMA.

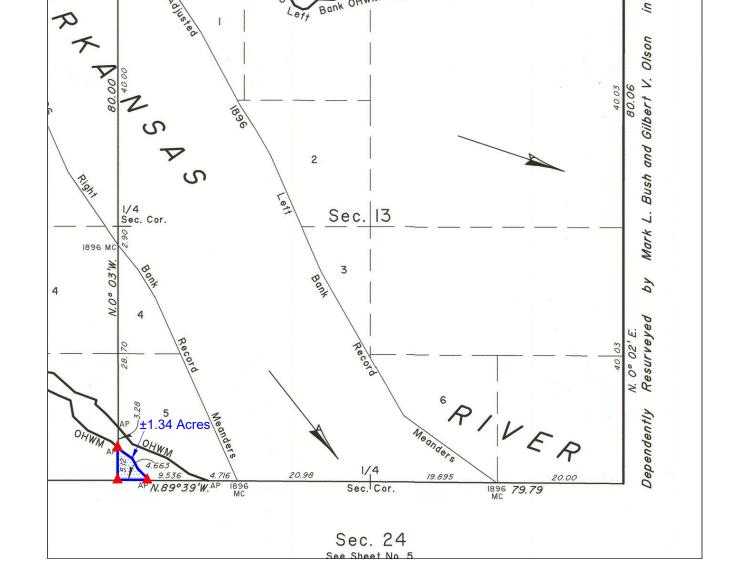
SCALE 1"=

1"=1000'

SHEET NO.

1 OF 1

6-30-22



## SURVEYOR'S SPECIAL NOTE:

- 1. MEANING AND INTENDING TO DESCRIBE THE PARCEL DERIVED FROM THE OFFICIAL BUREAU OF LAND MANAGEMENT PLATS AND FIELDNOTES OF THE DEPENDENT RESURVEY AND SURVEY OF THE ARKANSAS RIVER BED APPROVED APRIL 20, 2012. THE PURPOSE OF THIS DESCRIPTION IS TO DESCRIBE THE WET BED AREAS AS SHOWN ON THE PLAT. THIS IS EXCLUSIVELY FOR USE BY THE ARKANSAS RIVERBED AUTHORITY AND THE CHEROKEE NATION OF OKLAHOMA. ACCURACY AND ACREAGES DEFINED BY THE ORIGINAL SURVEY DOCUMENTATION.
- 2. THIS IS NOT A BOUNDARY SURVEY AND IS NOT INTENDED TO BE USED AS A BOUNDARY SURVEY. NO FIELD WORK HAS BEEN DONE AND NO MONUMENTS HAVE BEEN VERIFIED.

## LEGEND

These standard symbols may

CALCULATED AREA LIMITS

CALCULATED CORNER



A parcel of land situated in section 13 of township 13 north, range 19 east, Indian Meridian, Muskogee County, Oklahoma, being the wet bed acres of section 13, and being more particularly described as follows:

**BEGINNING** at the angle point of sections 13 and 14, at the digitized 2003 right bank ordinary high-water mark, downstream along said mark in section 13;

THENCE, downstream along aforesaid mark, S. 48°42' E., 68.64 feet;

THENCE, S. 54°26' E., 123.42 feet;

THENCE, S. 28°30' E., 120.12 feet;

THENCE, S. 45°12' E., 134.64 feet;

**THENCE**, S. 08°28' E., 22.44 feet to the angle point of sections 13 and 24, at the digitized 2003 right bank ordinary high-water mark;

**THENCE**, N. 89°39' W., along the line between sections 13 and 24, 307.758 feet to the corner of sections 13, 14, 23, and 24;

**THENCE**, N.  $00^{\circ}03'$  W., along the line between sections 13 and 14, 337.92 feet to the **POINT OF BEGINNING**, containing  $\pm 1.34$  acres.

BASIS OF BEARINGS: As shown on the official BLM plat, approved April 20, 2012, referenced to the true meridian

Meaning and intending to describe the parcel derived from the Official Bureau of Land Management plats and field notes of the Dependent Resurvey and Survey of the Arkansas River Bed approved April 20, 2012. The purpose of this description is to describe the wet bed areas as shown on the plat. This is exclusively for use by the Arkansas Riverbed Authority and the Cherokee Nation of Oklahoma. Accuracy and acreages defined by the original survey documentation.

Note: See Exhibit "A" enlargement of the official Bureau of Land Management Plat attached.

David L. Page, Jr. (6/30/22) LS #1566

David L. Page / DAVID L. PAGE, JR. P.L.S. #5566

6-30-22

ESSIONA

DAVID **6-30-22** 

PAGE, JR 1566

OKLAHOMA

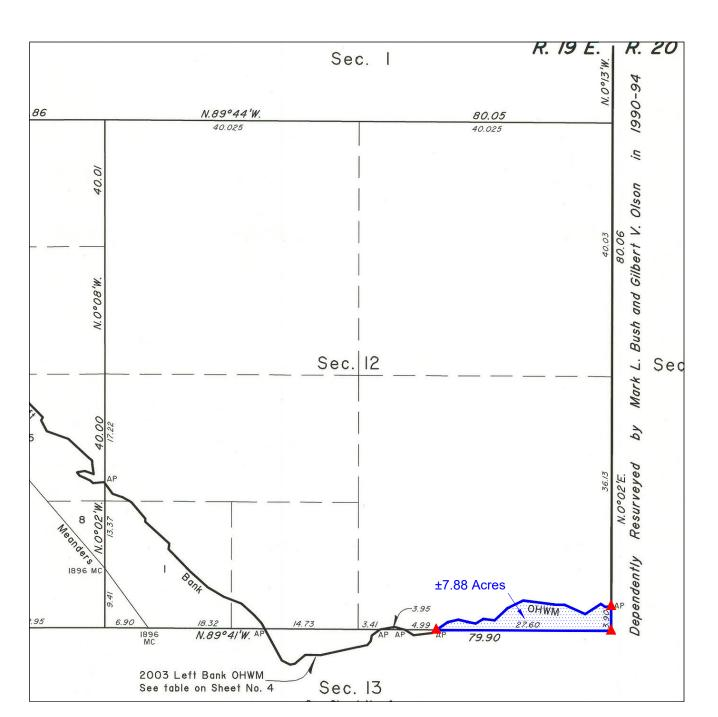
DATE SIGNED

### ~BASIS OF BEARING~

As shown on the official BLM plat, approved April 20, 2012, referenced to the true meridian.

## LEGAL DESCRIPTION EXHIBIT

SECTION 12. TOWNSHIP 13 NORTH, RANGE 19 EAST MUSKOGEE COUNTY, STATE OF OKLAHOMA.



## SURVEYOR'S SPECIAL NOTE:

. MEANING AND INTENDING TO DESCRIBE THE PARCEL DERIVED FROM THE OFFICIAL BUREAU OF LAND MANAGEMENT PLATS AND FIELDNOTES OF THE DEPENDENT RESURVEY AND SURVEY OF THE ARKANSAS RIVER BED APPROVED APRIL 20, 2012. THE PURPOSE OF THIS DESCRIPTION IS TO DESCRIBE THE WET BED AREAS AS SHOWN ON THE PLAT. THIS IS EXCLUSIVELY FOR USE BY THE ARKANSAS RIVERBED AUTHORITY AND THE CHEROKEE NATION OF OKLAHOMA. ACCURACY AND ACREAGES DEFINED BY THE ORIGINAL SURVEY DOCUMENTATION.

2. THIS IS NOT A BOUNDARY SURVEY AND IS NOT INTENDED TO BE USED AS A BOUNDARY SURVEY. NO FIELD WORK HAS BEEN DONE AND NO MONUMENTS HAVE BEEN VERIFIED.

## LEGEND These standard symbols may CALCULATED AREA LIMITS CALCULATED CORNER



## LEGAL DESCRIPTION:

A parcel of land situated in section 12 of township 13 north, range 19 east, Indian Meridian, Muskogee County, Oklahoma, being the wet bed acres of section 12, and being more particularly described as

BEGINNING at the angle point of sections 12 of range 19E and section 7 of range 20E, at the digitized 2003 left bank ordinary high-water mark, upstream along said mark in section 12;

THENCE, upstream along aforesaid mark, S. 84°45' W., 64.68 feet;

THENCE, N. 54°43' W., 52.14 feet;

THENCE, S. 57°19' W., 196.02 feet;

THENCE, N. 65°27' W., 231.66 feet;

THENCE, N. 89°19' W., 99.66 feet;

THENCE, N. 82°43' W., 337.26 feet;

THENCE, S. 64°04' W., 178.86 feet;

THENCE, S. 47°14' W., 188.76 feet;

THENCE, N. 82°16' W., 116.16 feet;

THENCE, S. 59°05' W., 95.04 feet;

THENCE, N. 77°43' W., 81.18 feet;

THENCE, N. 76°41' W., 102.96 feet:

THENCE, S. 76°35' W., 111.54 feet;

THENCE, S. 55°57' W., 145.86 feet to the angle point of sections 12 and 13, at the digitized 2003 left bank ordinary high-water mark;

THENCE, S. 89°41' E., along the line between sections 12 and 13, 1821.60 feet to the corner of sections 12 and 13 of range 19E and sections 7 and 18 of range 20E;

THENCE, N. 00°02' E., along the line between sections 7 and 12, 257.40 feet to the POINT OF BEGINNING, containing ±7.88 acres.

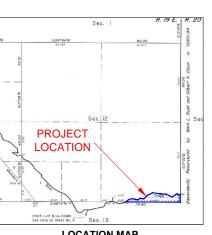
BASIS OF BEARINGS: As shown on the official BLM plat, approved April 20, 2012, referenced to the true meridian

Meaning and intending to describe the parcel derived from the Official Bureau of Land Management plats and field notes of the Dependent Resurvey and Survey of the Arkansas River Bed approved April 20, 2012. The purpose of this description is to describe the wet bed areas as shown on the plat. This is exclusively for use by the Arkansas Riverbed Authority and the Cherokee Nation of Oklahoma. Accuracy and acreages defined by the original survey documentation.

Note: See Exhibit "A" enlargement of the official Bureau of Land Management Plat attached.

David L. Page, Jr. (6/30/22) LS #1566






**LOCATION MAP** 



124 SOUTH 8th AVENUE DURANT, OKLAHOMA 74701 (580) 920-9101 OR (580) 239-0176 FAX (580) 920-9121

DAVID L. PAGE JR. © 2022 PROFESSIONAL LAND SURVEYOR #1566 C.A. # 1991, EXPIRES 6-30-2023

Surveyor's Seal



DAVID L. PAGE, JR. P.L.S.

DATE SIGNED

LOCATION

SECTION 12 TOWNSHIP 13 NORTH, RANGE 19 EAST

MUSKOGEE COUNTY

## GENERAL NOTES

SUBJECT TO EASEMENTS AND/OR RIGHTS-OF-WAY, EITHER RECORDED, OF

NO UTILITIES OF ANY KIND HAVE BEEN LOCATED EXCEPT THOSE SHOWN OF THE ABOVE PLAT

CONTROLLING CORNERS FOR THIS LEGAL DESCRIPTION ARE AS INDICATED ON THE LOCATION MAP

THIS IS NOT A VALID LEGAL DESCRIPTION WITHOUT THE SURVEYORS ORIGINAL SIGNATURE AND ORIGINAL SEAL PORTIONS OF THIS PLAT ARE IN COLOR, PHOTO AND ELECTRONIC COPIES OF

THIS PLAT MAKE IT INVALID AND MAY ALTER ITS MEANING

THIS EXHIBIT AND LEGAL DESCRIPTION MEETS THE OKLAHOMA MINIMUM STANDARDS FOR THE PRACTICE OF LAND SURVEYING AS ADOPTED BY THE OKLAHOMA STATE BOARD OF LICENSURE FOR PROFESSIONAL ENGINEERS

NO.	REVISION/ISSUE	DATE
GUDU	DV INDODUCTION	-

SURVEY INFORMATION

FIELD WORK PERFORMED: DATE OF LAST SITE VISIT: EXHIBIT COMPLETED:

NONE 6-30-22

NONE

Project Name and Address

ARKANSAS RIVER EXHIBIT SECTION 12, TOWNSHIP 13 NORTH, RANGE 19 EAST MUSKOGEE COUNTY, STATE OF OKLAHOMA.

SCALE

1"=1000'

SHEET NO.

1 OF 1

DATE 6 - 30 - 22

A parcel of land situated in section 12 of township 13 north, range 19 east, Indian Meridian, Muskogee County, Oklahoma, being the wet bed acres of section 12, and being more particularly described as follows:

**BEGINNING** at the angle point of sections 12 of range 19E and section 7 of range 20E, at the digitized 2003 left bank ordinary high-water mark, upstream along said mark in section 12;

THENCE, upstream along aforesaid mark, S. 84°45' W., 64.68 feet;

THENCE, N. 54°43' W., 52.14 feet;

THENCE, S. 57°19' W., 196.02 feet;

THENCE, N. 65°27' W., 231.66 feet;

THENCE, N. 89°19' W., 99.66 feet;

THENCE, N. 82°43' W., 337.26 feet;

**THENCE**, S. 64°04' W., 178.86 feet;

THENCE, S. 47°14' W., 188.76 feet;

THENCE, N. 82°16' W., 116.16 feet;

THENCE, S. 59°05' W., 95.04 feet;

THENCE, N. 77°43' W., 81.18 feet;

THENCE, N. 76°41' W., 102.96 feet;

THENCE, S. 76°35' W., 111.54 feet;

**THENCE**, S. 55°57' W., 145.86 feet to the angle point of sections 12 and 13, at the digitized 2003 left bank ordinary high-water mark;

**THENCE**, S. 89°41′ E., along the line between sections 12 and 13, 1821.60 feet to the corner of sections 12 and 13 of range 19E and sections 7 and 18 of range 20E;

**THENCE**, N. 00°02′ E., along the line between sections 7 and 12, 257.40 feet to the POINT OF BEGINNING, containing ±7.88 acres.

BASIS OF BEARINGS: As shown on the official BLM plat, approved April 20, 2012, referenced to the true meridian.

Meaning and intending to describe the parcel derived from the Official Bureau of Land Management plats and field notes of the Dependent Resurvey and Survey of the Arkansas River Bed approved April 20, 2012. The purpose of this description is to describe the wet bed areas as shown on the plat. This is exclusively for use by the Arkansas Riverbed Authority and the Cherokee Nation of Oklahoma. Accuracy and acreages defined by the original survey documentation.

Note: See Exhibit "A" enlargement of the official Bureau of Land Management Plat attached.

David L. Page, Jr. (6/30/22) LS #1566

DAVID L. PAGE, JR. P.L.S. #2

DATE SIGNED

**6-30-22** PAGE, JR. 1566

DAVID

ESSION

pooroommoo.

OKLAHOMA

Sec. I

Sec. 12

N.89°44'W

40.025

### ~BASIS OF BEARING~

R. 20

90

0

12

Gilber

pup

Bush

0

R. 19 E. 1

80.05

40.025

As shown on the official BLM plat, approved April 20, 2012, referenced to the true meridian.


## LEGAL DESCRIPTION EXHIBIT

SECTION 12, TOWNSHIP 13 NORTH, RANGE 19 EAST MUSKOGEE COUNTY, STATE OF OKLAHOMA.

124 SOUTH 8th AVENUE DURANT, OKLAHOMA 74701 (580) 920-9101 OR (580) 239-0176 FAX (580) 920-9121

DAVID L. PAGE JR. © 2022 PROFESSIONAL LAND SURVEYOR #1566 C.A. # 1991, EXPIRES 6-30-2023

Surveyor's Seal



DAVID L. PAGE, JR. P.L.S.

DATE SIGNED

LOCATION

SECTION 12 TOWNSHIP 13 NORTH, RANGE 19 EAST

MUSKOGEE COUNTY

## GENERAL NOTES

SUBJECT TO EASEMENTS AND/OR RIGHTS-OF-WAY, EITHER RECORDED, OF

NO UTILITIES OF ANY KIND HAVE BEEN LOCATED EXCEPT THOSE SHOWN OF THE ABOVE PLAT

CONTROLLING CORNERS FOR THIS LEGAL DESCRIPTION ARE AS INDICATED ON THE LOCATION MAP

THIS IS NOT A VALID LEGAL DESCRIPTION WITHOUT THE SURVEYORS ORIGINAL SIGNATURE AND ORIGINAL SEAL

PORTIONS OF THIS PLAT ARE IN COLOR, PHOTO AND ELECTRONIC COPIES OF THIS PLAT MAKE IT INVALID AND MAY ALTER ITS MEANING

THIS EXHIBIT AND LEGAL DESCRIPTION MEETS THE OKLAHOMA MINIMUM STANDARDS FOR THE PRACTICE OF LAND SURVEYING AS ADOPTED BY THE OKLAHOMA STATE BOARD OF LICENSURE FOR PROFESSIONAL ENGINEERS AND LAND SURVEYORS.

NO.	REVISION/ISSUE	DATE	
OUDUDY INDODUCATION			

SURVEY INFORMATION

FIELD WORK PERFORMED: DATE OF LAST SITE VISIT: EXHIBIT COMPLETED:

NONE 6-30-22

NONE

Project Name and Address

ARKANSAS RIVER EXHIBIT SECTION 12, TOWNSHIP 13 NORTH, RANGE 19 EAST MUSKOGEE COUNTY, STATE OF OKLAHOMA.

SCALE

1"=1000'

SHEET NO.

1 OF 1

DATE 6 - 30 - 22

# **LEGAL DESCRIPTION:** described as follows:

A parcel of land situated in section 12 of township 13 north, range 19 east, Indian Meridian, Muskogee County, Oklahoma, being the wet bed acres of section 12, and being more particularly

BEGINNING at the angle point of sections 12 and 13, at the digitized 2003 left bank ordinary high-water mark, upstream along said mark in section 12;

THENCE, upstream along aforesaid mark, N. 75°44' W., 112.20 feet;

THENCE, S. 80°13' W., 154.44 feet to the angle point of sections 12 and 13, at the digitized 2003 left bank ordinary high-water mark;

THENCE, S. 89°41' E., along the line between sections 12 and 13, 260.70 feet to the POINT OF BEGINNING, containing ±0.08 acres.

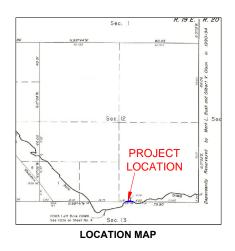
BASIS OF BEARINGS: As shown on the official BLM plat, approved April 20, 2012, referenced

Meaning and intending to describe the parcel derived from the Official Bureau of Land Management plats and field notes of the Dependent Resurvey and Survey of the Arkansas River Bed approved April 20, 2012. The purpose of this description is to describe the wet bed areas as shown on the plat. This is exclusively for use by the Arkansas Riverbed Authority and the Cherokee Nation of Oklahoma. Accuracy and acreages defined by the original survey

Note: See Exhibit "A" enlargement of the official Bureau of Land Management Plat attached.

David L. Page, Jr. (6/30/22) LS #1566





## 1896 M ±0.08 Acres 18.32 N.89°41'W. 79.90 2003 Left Bank OHWM Sec. 13 See table on Sheet No. 4

## SURVEYOR'S SPECIAL NOTE:

86

. MEANING AND INTENDING TO DESCRIBE THE PARCEL DERIVED FROM THE OFFICIAL BUREAU OF LAND MANAGEMENT PLATS AND FIELDNOTES OF THE DEPENDENT RESURVEY AND SURVEY OF THE ARKANSAS RIVER BED APPROVED APRIL 20, 2012. THE PURPOSE OF THIS DESCRIPTION IS TO DESCRIBE THE WET BED AREAS AS SHOWN ON THE PLAT. THIS IS EXCLUSIVELY FOR USE BY THE ARKANSAS RIVERBED AUTHORITY AND THE CHEROKEE NATION OF OKLAHOMA. ACCURACY AND ACREAGES DEFINED BY THE ORIGINAL SURVEY DOCUMENTATION.

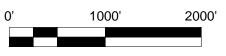
2. THIS IS NOT A BOUNDARY SURVEY AND IS NOT INTENDED TO BE USED AS A BOUNDARY SURVEY. NO FIELD WORK HAS BEEN DONE AND NO MONUMENTS HAVE BEEN VERIFIED.

## LEGEND

These standard symbols may

CALCULATED CORNER

CALCULATED AREA LIMITS



A parcel of land situated in section 12 of township 13 north, range 19 east, Indian Meridian, Muskogee County, Oklahoma, being the wet bed acres of section 12, and being more particularly described as follows:

**BEGINNING** at the angle point of sections 12 and 13, at the digitized 2003 left bank ordinary high-water mark, upstream along said mark in section 12;

THENCE, upstream along aforesaid mark, N. 75°44' W., 112.20 feet;

**THENCE**, S. 80°13' W., 154.44 feet to the angle point of sections 12 and 13, at the digitized 2003 left bank ordinary high-water mark;

**THENCE**, S. 89°41' E., along the line between sections 12 and 13, 260.70 feet to the **POINT OF BEGINNING**, containing ±0.08 acres.

BASIS OF BEARINGS: As shown on the official BLM plat, approved April 20, 2012, referenced to the true meridian.

Meaning and intending to describe the parcel derived from the Official Bureau of Land Management plats and field notes of the Dependent Resurvey and Survey of the Arkansas River Bed approved April 20, 2012. The purpose of this description is to describe the wet bed areas as shown on the plat. This is exclusively for use by the Arkansas Riverbed Authority and the Cherokee Nation of Oklahoma. Accuracy and acreages defined by the original survey documentation.

Note: See Exhibit "A" enlargement of the official Bureau of Land Management Plat attached.

David L. Page, Jr. (6/30/22) LS #1566

David L. Page / DAVID L. PAGE, JR. P.L.S. #566

6-50-22

1566 OKLAHOMA

PAGE, JR

ESSIONA

DAVID **6-30-22** 

### ~BASIS OF BEARING~

As shown on the official BLM plat, approved April 20, 2012, referenced to the true meridian.

# LEGAL DESCRIPTION EXHIBIT

SECTION 12, TOWNSHIP 13 NORTH, RANGE 19 EAST MUSKOGEE COUNTY, STATE OF OKLAHOMA.

# R. 19 E. 1 R. 20 Sec. I 90 86 N.89°44'W 80.05 9 40.025 40.025 12 Gilber Bush Sec. 12 Sed 0 N.O° Resur 1896 MI ±27.48 Acres N.89°41'W. 79.90

Sec. 13

## SURVEYOR'S SPECIAL NOTE:

. MEANING AND INTENDING TO DESCRIBE THE PARCEL DERIVED FROM THE OFFICIAL BUREAU OF LAND MANAGEMENT PLATS AND FIELDNOTES OF THE DEPENDENT RESURVEY AND SURVEY OF THE ARKANSAS RIVER BED APPROVED APRIL 20, 2012. THE PURPOSE OF THIS DESCRIPTION IS TO DESCRIBE THE WET BED AREAS AS SHOWN ON THE PLAT. THIS IS EXCLUSIVELY FOR USE BY THE ARKANSAS RIVERBED AUTHORITY AND THE CHEROKEE NATION OF OKLAHOMA. ACCURACY AND ACREAGES DEFINED BY THE ORIGINAL SURVEY DOCUMENTATION.

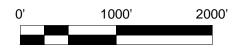
2003 Left Bank OHWM

See table on Sheet No. 4

2. THIS IS NOT A BOUNDARY SURVEY AND IS NOT INTENDED TO BE USED AS A BOUNDARY SURVEY. NO FIELD WORK HAS BEEN DONE AND NO MONUMENTS HAVE BEEN VERIFIED.

## LEGEND These standard symbols may

CALCULATED AREA LIMITS CALCULATED CORNER



## **LEGAL DESCRIPTION:**

A parcel of land situated in section 12 of township 13 north, range 19 east, Indian Meridian. Muskogee County, Oklahoma, being the wet bed acres of section 12, and being more particularly described as follows:

**BEGINNING** at the angle point of sections 12 and 13, at the digitized 2003 left bank ordinary high-water mark, upstream along said mark in section 12;

THENCE, upstream along aforesaid mark, N. 28°41' W., 64.02 feet;

THENCE, N. 41°40' W., 117.48 feet;

THENCE, N. 48°29' W., 177.54 feet;

THENCE, N. 68°59' W., 194.04 feet;

THENCE, N. 59°44' W., 195.36 feet;

THENCE, N. 48°01' W., 248.16 feet;

THENCE. N. 44°08' W., 320,76 feet:

THENCE, N. 07°45' E., 60.72 feet;

THENCE, N. 48°10' W., 339.90 feet;

THENCE, N. 00°09' E., 33.66 feet;

THENCE, N. 40°02' W., 222.42 feet;

THENCE, N. 62°10' W., 103.62 feet;

THENCE. N. 70°05' W., 112.86 feet:

THENCE, N. 36°23' W., 134.64 feet to the angle point of sections 11 and 12, at the digitized 2003 left bank ordinary high-water mark;

THENCE, S. 00°02' E., along the line between sections 11 and 12, 1503.48 feet to the corner of sections 11, 12, 13, and 14;


THENCE, S. 89°41' E., along the line between sections 12 and 13, 1664.52 feet to the POINT OF **BEGINNING**, containing ±27.48 acres.

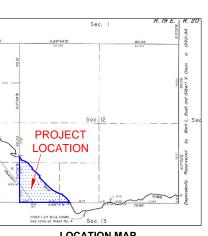
BASIS OF BEARINGS: As shown on the official BLM plat, approved April 20, 2012, referenced to

Meaning and intending to describe the parcel derived from the Official Bureau of Land Management plats and field notes of the Dependent Resurvey and Survey of the Arkansas River Bed approved April 20, 2012. The purpose of this description is to describe the wet bed areas as shown on the plat. This is exclusively for use by the Arkansas Riverbed Authority and the Cherokee Nation of Oklahoma. Accuracy and acreages defined by the original survey documentation.

Note: See Exhibit "A" enlargement of the official Bureau of Land Management Plat attached.

David L. Page, Jr. (6/30/22)








124 SOUTH 8th AVENUE DURANT, OKLAHOMA 74701 (580) 920-9101 OR (580) 239-0176 FAX (580) 920-9121

DAVID L. PAGE JR. © 2022 PROFESSIONAL LAND SURVEYOR #1566 C.A. # 1991, EXPIRES 6-30-2023

Surveyor's Seal



DAVID L. PAGE, JR. P.L.S.

DATE SIGNED

LOCATION

SECTION 12 TOWNSHIP 13 NORTH, RANGE 19 EAST

MUSKOGEE COUNTY

## GENERAL NOTES

SUBJECT TO EASEMENTS AND/OR RIGHTS-OF-WAY, EITHER RECORDED, OF

NO UTILITIES OF ANY KIND HAVE BEEN LOCATED EXCEPT THOSE SHOWN OF THE ABOVE PLAT CONTROLLING CORNERS FOR THIS LEGAL DESCRIPTION ARE AS INDICATED ON THE LOCATION MAP

THIS IS NOT A VALID LEGAL DESCRIPTION WITHOUT THE SURVEYORS ORIGINAL SIGNATURE AND ORIGINAL SEAL

PORTIONS OF THIS PLAT ARE IN COLOR, PHOTO AND ELECTRONIC COPIES O THIS PLAT MAKE IT INVALID AND MAY ALTER ITS MEANING

THIS EXHIBIT AND LEGAL DESCRIPTION MEETS THE OKLAHOMA MINIMUM STANDARDS FOR THE PRACTICE OF LAND SURVEYING AS ADOPTED BY THE OKLAHOMA STATE BOARD OF LICENSURE FOR PROFESSIONAL ENGINEERS

NO.	REVISION/ISSUE	DATE
QUDV	DV INDODUCTION	

SURVEY INFORMATION

FIELD WORK PERFORMED: DATE OF LAST SITE VISIT: EXHIBIT COMPLETED:

NONE 6-30-22

NONE

Project Name and Address

ARKANSAS RIVER EXHIBIT SECTION 12, TOWNSHIP 13 NORTH, RANGE 19 EAST MUSKOGEE COUNTY, STATE OF OKLAHOMA.

SCALE

1"=1000'

SHEET NO.

1 OF 1

DATE 6 - 30 - 22

**LOCATION MAP** 

A parcel of land situated in section 12 of township 13 north, range 19 east, Indian Meridian, Muskogee County, Oklahoma, being the wet bed acres of section 12, and being more particularly described as follows:

**BEGINNING** at the angle point of sections 12 and 13, at the digitized 2003 left bank ordinary high-water mark, upstream along said mark in section 12;

THENCE, upstream along aforesaid mark, N. 28°41' W., 64.02 feet;

THENCE, N. 41°40' W., 117.48 feet;

THENCE, N. 48°29' W., 177.54 feet;

THENCE, N. 68°59' W., 194.04 feet;

**THENCE**, N. 59°44' W., 195.36 feet;

THENCE, N. 48°01' W., 248.16 feet;

**THENCE**, N. 44°08' W., 320.76 feet;

THENCE, N. 07°45' E., 60.72 feet;

THENCE, N. 48°10' W., 339.90 feet;

**THENCE**, N. 00°09' E., 33.66 feet;

**THENCE**, N. 40°02' W., 222.42 feet;

THENCE, N. 62°10' W., 103.62 feet;

THENCE, N. 70°05' W., 112.86 feet;

**THENCE**, N. 36°23' W., 134.64 feet to the angle point of sections 11 and 12, at the digitized 2003 left bank ordinary high-water mark;

**THENCE**, S. 00°02′ E., along the line between sections 11 and 12, 1503.48 feet to the corner of sections 11, 12, 13, and 14;

**THENCE**, S. 89°41′ E., along the line between sections 12 and 13, 1664.52 feet to the **POINT OF BEGINNING**, containing ±27.48 acres.

BASIS OF BEARINGS: As shown on the official BLM plat, approved April 20, 2012, referenced to the true meridian.

Meaning and intending to describe the parcel derived from the Official Bureau of Land Management plats and field notes of the Dependent Resurvey and Survey of the Arkansas River Bed approved April 20, 2012. The purpose of this description is to describe the wet bed areas as shown on the plat. This is exclusively for use by the Arkansas Riverbed Authority and the Cherokee Nation of Oklahoma. Accuracy and acreages defined by the original survey documentation.

Note: See Exhibit "A" enlargement of the official Bureau of Land Management Plat attached.

David L. Page, Jr. (6/30/22) LS #1566

David J. Page / DAVID L. PAGE, JR. P.L.S. #566

DATE SIGNED

1

ESSION

6-30-22

PAGE, JR 1566

OKLAHOMA