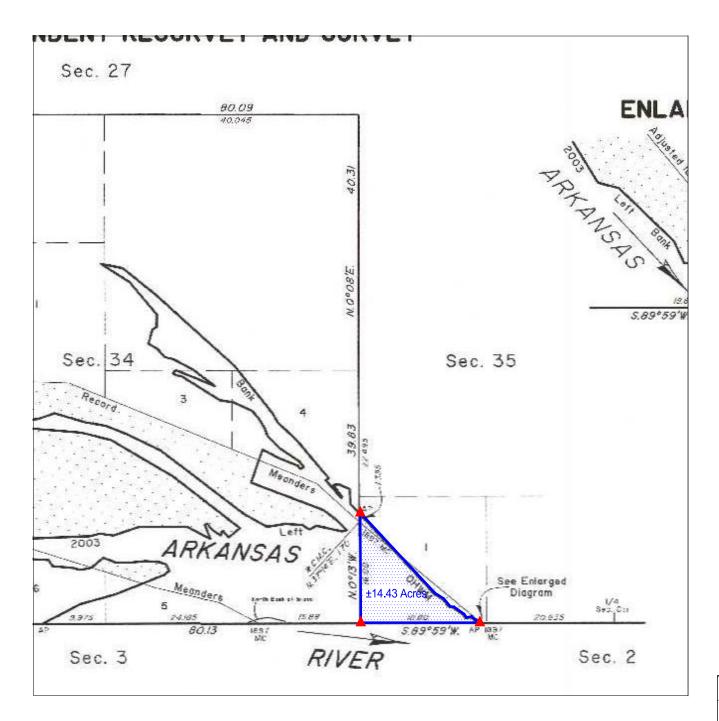
~BASIS OF BEARING~

As shown on the official BLM plat, approved September 30, 2011, referenced to the true meridian.

LEGAL DESCRIPTION EXHIBIT

SECTION 35, TOWNSHIP 12 NORTH, RANGE 21 EAST SEQUOYAH AND MUSKOGEE COUNTY, STATE OF OKLAHOMA.

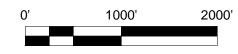


SURVEYOR'S SPECIAL NOTE:

I. MEANING AND INTENDING TO DESCRIBE THE PARCEL DERIVED FROM THE OFFICIAL BUREAU OF LAND MANAGEMENT PLATS AND FIELDNOTES OF THE DEPENDENT RESURVEY AND SURVEY OF THE ARKANSAS RIVER BED APPROVED SEPTEMBER 30, 2011. THE PURPOSE OF THIS DESCRIPTION IS TO DESCRIBE THE WET BED AREAS AS SHOWN ON THE PLAT. THIS IS EXCLUSIVELY FOR USE BY THE ARKANSAS RIVERBED AUTHORITY AND CHEROKEE NATION OF OKLAHOMA. ACCURACY AND ACREAGES DEFINED BY THE ORIGINAL SURVEY DOCUMENTATION.

2. THIS IS NOT A BOUNDARY SURVEY AND IS NOT INTENDED TO BE USED AS A BOUNDARY SURVEY. NO FIELD WORK HAS BEEN DONE AND NO MONUMENTS HAVE BEEN VERIFIED.

LEGEND These standard symbols may CALCULATED AREA LIMITS CALCULATED CORNER



PROJECT LOCATION ARKANSAS See Enlarged Diogram

RIVER **LOCATION MAP**

County, Oklahoma, being the wet bed acres of section 35, and being more particularly described as follows:

BEGINNING at the angle point of section 2 of township 11N and section 35 of township 12N, at the digitized 2003 left bank ordinary high-water mark, upstream along said mark in section 35;

A parcel of land situated in section 35 of township 12 north, range 21 east, Indian Meridian, Sequoyah and Muskogee

THENCE, upstream along said mark, N. 54°51' W., 108.90 feet;

THENCE, S. 78°56' W., 52.14 feet;

LEGAL DESCRIPTION:

THENCE, N. 33°12' W., 42.24 feet;

THENCE, N. 54°39' W., 132.00 feet;

THENCE, N. 84°21' W., 37.62 feet;

THENCE, N. 39°59' W., 107.58 feet;

THENCE, N. 58°17' W., 104.94 feet;

THENCE, N. 42°54' W., 444.18 feet;

THENCE, N. 42°54' W., 178.20 feet to the Adjusted 1897 Left Bank Record Meanders;

THENCE, N. 42°54' W., 193.38 feet;

THENCE, N. 42°54' W., 328.02 feet to the angle point of sections 34 and 35, at the digitized 2003 right bank ordinary

THENCE, S. 00°13' E., along the line between sections 34 and 35, 1144.11 feet to the corner of sections 34 and 35 of township 12N and sections 2 and 3 of township 11N;

THENCE, N. 89°59' E., along the line between sections 2 and 35, 1240.80 feet to the POINT OF BEGINNING, containing ±14.43 acres.

BASIS OF BEARINGS: As shown on the official BLM plat, approved September 30, 2011, referenced to the true

Meaning and intending to describe the parcel derived from the Official Bureau of Land Management plats and field notes of the Dependent Resurvey and Survey of the Arkansas River Bed approved September 30, 2011. The purpose of this description is to describe the wet bed areas as shown on the plat. This is exclusively for use by the Arkansas Riverbed Authority and Cherokee Nation of Oklahoma. Accuracy and acreages defined by the original

Note: See Exhibit "A" enlargement of the official Bureau of Land Management Plat attached.

David L. Page, Jr. (6/30/22) LS #1566






124 SOUTH 8th AVENUE DURANT, OKLAHOMA 74701 (580) 920-9101 OR (580) 239-0176 FAX (580) 920-9121

DAVID L. PAGE JR. © 2022

PROFESSIONAL LAND SURVEYOR #1566 C.A. # 1991, EXPIRES 6-30-2023



DAVID L. PAGE, JR. P.L.S.

LOCATION

SECTION 35 TOWNSHIP 12 NORTH, RANGE 21 EAST

SEQUOYAH AND MUSKOGEE COUNTY

GENERAL NOTES

SUBJECT TO EASEMENTS AND/OR RIGHTS-OF-WAY, EITHER RECORDED, O

NO UTILITIES OF ANY KIND HAVE BEEN LOCATED EXCEPT THOSE SHOWN OF THE ABOVE PLAT CONTROLLING CORNERS FOR THIS LEGAL DESCRIPTION ARE AS INDICATED ON THE LOCATION MAP

THIS IS NOT A VALID LEGAL DESCRIPTION WITHOUT THE SURVEYORS ORIGINAL SIGNATURE AND ORIGINAL SEAL

PORTIONS OF THIS PLAT ARE IN COLOR, PHOTO AND ELECTRONIC COPIES OF

THIS PLAT MAKE IT INVALID AND MAY ALTER ITS MEANING THIS EXHIBIT AND LEGAL DESCRIPTION MEETS THE OKLAHOMA MINIMUM

STANDARDS FOR THE PRACTICE OF LAND SURVEYING AS ADOPTED BY THE OKLAHOMA STATE BOARD OF LICENSURE FOR PROFESSIONAL ENGINEERS AND LAND SURVEYORS.

NO.	REVISION/ISSUE	DATE
·		
, and the second		

SURVEY INFORMATION

FIELD WORK PERFORMED: DATE OF LAST SITE VISIT: EXHIBIT COMPLETED:

NONE 6-30-22

NONE

Project Name and Address ARKANSAS RIVER EXHIBIT SECTION 35, TOWNSHIP 12 NORTH, RANGE 21 EAST SEQUOYAH AND MUSKOGEE COUNTY. STATE OF OKLAHOMA.

SCALE 1"=1000' SHEET NO 1 OF 1 DATE 6 - 30 - 22

A parcel of land situated in section 35 of township 12 north, range 21 east, Indian Meridian, Sequoyah and Muskogee County, Oklahoma, being the wet bed acres of section 35, and being more particularly described as follows:

BEGINNING at the angle point of section 2 of township 11N and section 35 of township 12N, at the digitized 2003 left bank ordinary high-water mark, upstream along said mark in section 35;

THENCE, upstream along said mark, N. 54°51' W., 108.90 feet;

THENCE, S. 78°56' W., 52.14 feet;

THENCE, N. 33°12' W., 42.24 feet;

THENCE, N. 54°39' W., 132.00 feet;

THENCE, N. 84°21' W., 37.62 feet;

THENCE, N. 39°59' W., 107.58 feet;

THENCE, N. 58°17' W., 104.94 feet;

THENCE, N. 42°54' W., 444.18 feet;

THENCE, N. 42°54' W., 178.20 feet to the Adjusted 1897 Left Bank Record Meanders;

THENCE, N. 42°54' W., 193.38 feet;

THENCE, N. 42°54' W., 328.02 feet to the angle point of sections 34 and 35, at the digitized 2003 right bank ordinary high-water mark;

THENCE, S. 00°13' E., along the line between sections 34 and 35, 1144.11 feet to the corner of sections 34 and 35 of township 12N and sections 2 and 3 of township 11N;

THENCE, N. 89°59' E., along the line between sections 2 and 35, 1240.80 feet to the POINT OF BEGINNING, containing ± 14.43 acres.

BASIS OF BEARINGS: As shown on the official BLM plat, approved September 30, 2011, referenced to the true meridian.

Meaning and intending to describe the parcel derived from the Official Bureau of Land Management plats and field notes of the Dependent Resurvey and Survey of the Arkansas River Bed approved September 30, 2011. The purpose of this description is to describe the wet bed areas as shown on the plat. This is exclusively for use by the Arkansas Riverbed Authority and Cherokee Nation of Oklahoma. Accuracy and acreages defined by the original survey documentation.

Note: See Exhibit "A" enlargement of the official Bureau of Land Management Plat attached.

David L. Page, Jr. (6/30/22) LS #1566

DAVID L. PAGE, JR. P.L.S. #156

DATE SIGNED

PAGE, JR 1566

ESSION

6-30-22

80.09

Sec. 27

34

Sec.

2003

Sec. 3

S.89°59'W

N.89°57'W

~BASIS OF BEARING~

As shown on the official BLM plat, approved September 30, 2011, referenced to the true meridian.

LEGAL DESCRIPTION

A parcel of land situated in section 34 of township 12 north, range 21 east, Indian Meridian, Sequoyah and Muskogee County, Oklahoma, being the wet bed acres of section 34, and being more particularly described as follows:

BEGINNING at the angle point of section 34 and 35, at the digitized 2003 left bank ordinary high-water mark, upstream along said mark in section 34;

THENCE, upstream along said mark, N. 42°54' W.,

THENCE, N. 01°18' W., 152,46 feet:

THENCE, N. 67°41' W., 124.08 feet;

THENCE, S. 28°10' W., 15.84 feet:

THENCE, N. 38°46' W., 630,96 feet:

THENCE, N. 47°51' W., 1109.46 feet:

THENCE, S. 57°07' E., 356.40 feet;

THENCE, S. 40°08' E., 440.88 feet;

THENCE, S. 16°25' W., 154.44 feet; THENCE, S. 57°18' E., 107.58 feet;

THENCE, S. 43°33' E., 115.50 feet;

THENCE, S. 75°57' E., 85.80 feet:

THENCE, S. 62°27' E., 227.70 feet: THENCE, S. 53°19' E., 292.38 feet;

THENCE, N. 68°08' W., 438,90 feet:

THENCE, S. 42°10' W., 42.90 feet

THENCE, S. 60°04' E., 46.20 feet;

THENCE, S. 84°56' E., 42.90 feet;

THENCE, S. 57°53' E., 478.50 feet;

THENCE, S. 82°03' E., 138.60 feet;

THENCE, S. 65°28' E., 213.84 feet; THENCE, S. 40°31' E., 105.60 feet;

THENCE, S. 32°04' E., 119.46 feet;

THENCE, S. 17°57' E., 79.86 feet;

THENCE, S. 45°16' E., 190,74 feet: THENCE, S. 55°34' E., 248.82 feet:

5.89

RIVER

THENCE S 37°10' F 66 66 feet:

THENCE S 61°09' W 40.92 feet

THENCE N 37°38' W 45.54 feet

THENCE, N. 68°09' W., 210.54 feet: THENCE, N. 62°38' W., 190,74 feet:

1897 Left Bank Record Meanders

THENCE, S. 86°10' W., 56.76 feet:

THENCE, S. 35°31' E., 152,46 feet:

THENCE N 41°16' W 247.50 feet:

THENCE N 58°22' F 39 60 feet:

THENCE N 39°52' W 506 88 feet:

THENCE, N. 46°57' W., 282.48 feet;

THENCE, N. 28°57' W., 111,54 feet:

THENCE, N. 51°06' W., 430.98 feet:

THENCE, N. 78°12' W., 231.66 feet;

THENCE, S. 01°29' W., 129.36 feet;

THENCE, S. 60°32' W., 48.18 feet;

THENCE, S. 84°58' E., 559.02 feet;

THENCE, S. 75°44' E., 320.10 feet;

THENCE, S. 59°37' E., 748.44 feet;

THENCE, S. 61°09' W., 20,46 feet:

THENCE, S. 09°50' W., 36,30 feet:

THENCE, S. 49°15' W., 25.74 feet;

THENCE, S. 22°01' E., 151.14 feet;

THENCE, N. 89°54' W., 497.64 feet:

THENCE, S. 71°32' W., 283.80 feet:

THENCE S 75°23' W 106 26 feet:

SECTION 34, TOWNSHIP 12 NORTH, RANGE 21 EAST SEQUOYAH AND MUSKOGEE COUNTY, STATE OF OKLAHOMA.

LEGAL DESCRIPTION EXHIBIT

LEGAL DESCRIPTION CONTINUED:

THENCE, S. 19°13' W., 114.84 feet to the Adjusted

THENCE, S. 19°13' W., 246.84 feet;

THENCE, S. 69°07' E., 797.28 feet; THENCE, S. 54°24' E., 146.52 feet;

THENCE, S. 45°13' E., 180.18 feet;

THENCE, S. 75°57' W., 50.82 feet:

THENCE, N. 77°39' W., 271.26 feet;

THENCE, S. 63°34' W., 83.82 feet

THENCE, N. 56°49' W., 83,82 feet:

THENCE, N. 86°34' W., 176.88 feet;

THENCE, S. 81°02' W., 192.72 feet; THENCE, N. 61°17' W., 269.94 feet;

THENCE, N. 52°34' W., 1090.98 feet;

THENCE, N. 64°30' W., 396.66 feet;

THENCE, N. 68°14' W., 230.34 feet;

THENCE, N. 79°50' W., 215.16 feet: THENCE, N. 73°50' W., 337.92 feet:

THENCE S 71°06' W 171.60 feet:

THENCE, S. 81°40' W., 77,22 feet:

THENCE, N. 66°05' W., 210.54 feet;

THENCE, N. 72°22' W., 67.32 feet;

THENCE, N. 40°18' W., 53.46 feet;

THENCE, N. 86°50' W., 114.18 feet:

THENCE, S. 40°47' E., 104.94 feet: THENCE, S. 57°49' E., 155.76 feet;

THENCE, S. 29°02' E., 70.62 feet;

THENCE, S. 03°41' E., 52.14 feet;

THENCE, N. 73°52' E., 134.64 feet;

THENCE, S. 52°11' E., 871.86 feet;

THENCE, S. 50°12' W., 149.16 feet;

THENCE, N. 41°48' W., 87,78 feet:

THENCE, N. 57°31' W., 97.02 feet

THENCE, N. 41°28' W., 97.02 feet;

THENCE, N. 67°02' W., 62.04 feet;

THENCE, N. 62°13' W., 209.22 feet;

THENCE N 82°19' W 140 58 feet:

THENCE, S. 88°06' W., 664.62 feet:

LEGAL DESCRIPTION CONTINUED:

THENCE, S. 53°44' W., 106.59 feet to the Adjusted 1897 Right Bank Record Meanders;

THENCE, S. 53°44' W., 93.39 feet;

THENCE, S. 14°27' E., 106.26 feet;

THENCE, N. 83°47' E., 128.70 feet;

THENCE, S. 86°03' E., 241.56 feet;

THENCE, S. 30°08' E., 75.24 feet;

THENCE, S. 85°40' E., 221.76 feet THENCE, S. 73°01' E., 72.60 feet:

THENCE, N. 78°33' E., 116.89 feet to the Adjusted 1897 Right Bank Record Meanders;

THENCE, N. 49°59' E., 159.06 feet;

THENCE, S. 67°43' E., 137.28 feet THENCE, N. 89°31' E., 165.00 feet;

THENCE, N. 84°52' E., 144,54 feet:

THENCE, S. 85°56' E., 147.84 feet

THENCE, S. 71°49' E., 76.56 feet; THENCE, S. 25°06' E., 75.24 feet;

THENCE, S. 54°30' W., 71.94 feet:

THENCE, S. 68°24' W., 240.24 feet to the Adjusted 1897 Right Bank Record Meanders;

THENCE, S. 68°24' W., 298,32 feet;

and 3 of township 11N:

true meridian.

THENCE, S. 74°42' W., 384,78 feet: THENCE, S. 62°33' W., 445.50 feet to the angle point of section 34 of township 12N and section 3 o

township 11N: THENCE, N. 89°59' E., along the line between sections 3 and 34, 2254 56 feet to the Adjusted 1897

Right Bank Record Meanders; THENCE, N. 89°59' E., continuing along the line between sections 3 and 34, 1048.08 feet to the corner of sections 34 and 35 of township 12N and sections 2

THENCE, N. 00°13' W., along the line between sections 34 and 35, 1056.00 feet to the Adjusted 1897 Left Bank Record Meanders;

THENCE, N. 00°13' W., continuing along the line between sections 34 and 35, 88.11 feet; to the POINT OF BEGINNING, containing ±98.11 acres. BASIS OF BEARINGS: As shown on the official BLM plat, approved September 30, 2011, referenced to the

Meaning and intending to describe the parcel derived from the Official Bureau of Land Management plats and field notes of the Dependent Resurvey and Survey of the Arkansas River Bed approved September 30, 2011. The purpose of this description is to describe the wet bed areas as shown on the plat. This is exclusively for use by the Arkansas Riverbed Authority and the Cherokee Nation of Oklahoma. Accuracy and acreages defined by the original survey

Note: See Exhibit "A" enlargement of the official Bureau of Land Management Plat attached

> David L. Page, Jr. (6/30/22) LS #1566

SURVEYOR'S SPECIAL NOTE:

Sec Cor

937 MC

Bonk

. MEANING AND INTENDING TO DESCRIBE THE PARCEL DERIVED FROM THE OFFICIAL BUREAU OF LAND MANAGEMENT PLATS AND FIELDNOTES OF THE DEPENDENT RESURVEY AND SURVEY OF THE ARKANSAS RIVER BED APPROVED SEPTEMBER 30, 2011. THE PURPOSE OF THIS DESCRIPTION IS TO DESCRIBE THE WET BED AREAS AS SHOWN ON THE PLAT. THIS IS EXCLUSIVELY FOR USE BY THE ARKANSAS RIVERBED AUTHORITY AND THE CHEROKEE NATION OF OKLAHOMA. ACCURACY AND ACREAGES DEFINED BY THE ORIGINAL SURVEY DOCUMENTATION.

2. THIS IS NOT A BOUNDARY SURVEY AND IS NOT INTENDED TO BE USED AS A BOUNDARY SURVEY. NO FIELD WORK HAS BEEN DONE AND NO MONUMENTS HAVE BEEN VERIFIED.

LEGEND

ARKANSAS

80.13

±98.11 Acres

CALCULATED AREA LIMITS

These standard symbols may

CALCULATED CORNER

2000 1000'

PROJECT LOCATION ANSAS

LOCATION MAP


Sec. 27

124 SOUTH 8th AVENUE DURANT, OKLAHOMA 74701 (580) 920-9101 OR (580) 239-0176

DAVID L. PAGE JR. © 2022 PROFESSIONAL LAND SURVEYOR #1566 C.A. # 1991, EXPIRES 6-30-2023

FAX (580) 920-9121

Surveyor's Seal



DATE SIGNED

DAVID L. PAGE, JR. P.L.S. LOCATION

SECTION 34

TOWNSHIP 12 NORTH, RANGE 21 EAST

SEQUOYAH AND MUSKOGEE COUNTY

GENERAL NOTES

SUBJECT TO EASEMENTS AND/OR RIGHTS-OF-WAY, EITHER RECORDED, O

NO UTILITIES OF ANY KIND HAVE BEEN LOCATED EXCEPT THOSE SHOWN ON THE ABOVE PLAT CONTROLLING CORNERS FOR THIS LEGAL DESCRIPTION ARE AS INDICATED ON THE LOCATION MAP

THIS IS NOT A VALID LEGAL DESCRIPTION WITHOUT THE SURVEYORS ORIGINAL SIGNATURE AND ORIGINAL SEAL PORTIONS OF THIS PLAT ARE IN COLOR, PHOTO AND ELECTRONIC COPIES OF

THIS PLAT MAKE IT INVALID AND MAY ALTER ITS MEANING THIS EXHIBIT AND LEGAL DESCRIPTION MEETS THE OKLAHOMA MINIMUM STANDARDS FOR THE PRACTICE OF LAND SURVEYING AS ADOPTED BY THE OKLAHOMA STATE BOARD OF LICENSURE FOR PROFESSIONAL ENGINEERS

NO.	REVISION/ISSUE	DATE

NONE EXHIBIT COMPLETED: 6-30-22 Project Name and Address ARKANSAS RIVER EXHIBIT

NONE

SECTION 34, TOWNSHIP 12 NORTH, RANGE 21 EAST SEQUOYAH AND MUSKOGEE COUNTY. STATE OF OKLAHOMA.

1"=1000

SHEET NO.

SCALE

SURVEY INFORMATION

FIELD WORK PERFORMED:

DATE OF LAST SITE VISIT

1 OF 1

DATE 6 - 30 - 22

A parcel of land situated in section 34 of township 12 north, range 21 east, Indian Meridian, Sequoyah and Muskogee County, Oklahoma, being the wet bed acres of section 34, and being more particularly described as follows:

BEGINNING at the angle point of section 34 and 35, at the digitized 2003 left bank ordinary high-water mark, upstream along said mark in section 34;

THENCE, upstream along said mark, N. 42°54' W., 135.96 feet;

THENCE, N. 01°18' W., 152,46 feet:

THENCE, N. 67°41' W., 124.08 feet;

THENCE, S. 86°10' W., 56.76 feet;

THENCE, S. 35°31' E., 152.46 feet;

THENCE, S. 28°10' W., 15.84 feet;

THENCE. N. 41°16' W., 247.50 feet:

THENCE, N. 58°22' E., 39.60 feet;

THENCE, N. 39°52' W., 506.88 feet;

THENCE, N. 46°57' W., 282.48 feet;

THENCE, N. 28°57' W., 111.54 feet;

THENCE, N. 38°46' W., 630.96 feet;

THENCE, N. 47°51' W., 1109.46 feet;

THENCE, N. 51°06' W., 430.98 feet;

THENCE, N. 78°12' W., 231.66 feet;

THENCE, S. 57°07' E., 356.40 feet;

THENCE, S. 40°08' E., 440.88 feet;

THENCE, S. 01°29' W., 129.36 feet;

THENCE, S. 60°32' W., 48.18 feet;

THENCE. S. 16°25' W., 154,44 feet:

THENCE, S. 57°18' E., 107.58 feet:

THENCE, S. 43°33' E., 115.50 feet:

THENCE, S. 75°57' E., 85.80 feet;

THENCE S 62°27' F 227 70 feet

THENCE, S. 53°19' E., 292.38 feet:

THENCE, N. 68°08' W., 438.90 feet;

THENCE, S. 42°10' W., 42.90 feet;

 $\textbf{THENCE},\,S.\,60^{\circ}04^{\prime}\,E.,\,46.20\,feet;$

THENCE, S. 84°56′ E., 42.90 feet;

THENCE, S. 57°53' E., 478.50 feet;

THENCE, S. 82°03′ E., 138.60 feet;

THENCE, S. 65°28' E., 213.84 feet; **THENCE**, S. 40°31' F. 105.60 feet:

THENCE, S. 40 31 E., 105.60 leet,

THENCE, S. 32°04' E., 119.46 feet; THENCE, S. 17°57' E., 79.86 feet:

THENCE, S. 45°16' E., 190.74 feet:

THENCE, S. 55°34' E., 248.82 feet;

 $\textbf{THENCE},\,S.\,\,37^{\circ}10^{\prime}\,\,E.,\,66.66\,\,\text{feet};$

 $\textbf{THENCE}\,,\,S.\,\,61^{\circ}09'\,\,W.,\,40.92\,\,\text{feet};$

THENCE, N. 37°38' W., 45.54 feet;

THENCE, N. 68°09' W., 210.54 feet;

THENCE, N. 62°38' W., 190.74 feet;

LEGAL DESCRIPTION CONTINUED:

THENCE, S. 19°13' W., 114.84 feet to the Adjusted 1897 Left Bank Record Meanders;

THENCE, S. 19°13' W., 246.84 feet;

THENCE, S. 69°07' E., 797.28 feet;

THENCE, S. 54°24' E., 146.52 feet;

THENCE. S. 45°13' E., 180.18 feet:

THENCE, S. 75°57' W., 50.82 feet;

THENCE, N. 77°39' W., 271.26 feet; **THENCE**, S. 63°34' W., 83.82 feet;

THENCE, N. 56°49' W., 83.82 feet;

THENCE, N. 86°34' W., 176.88 feet;

THENCE, S. 81°02' W., 192.72 feet;

THENCE, N. 61°17' W., 269.94 feet;

THENCE, N. 52°34' W., 1090.98 feet;

THENCE, N. 64°30' W., 396.66 feet;

THENCE, N. 68°14' W., 230.34 feet;

THENCE, N. 79°50' W., 215.16 feet;

THENCE, N. 73°50' W., 337.92 feet;

THENCE, S. 71°06' W., 171.60 feet;

THENCE, S. 81°40' W., 77,22 feet:

THENCE, N. 66°05' W., 210.54 feet:

THENCE, N. 72°22' W., 67.32 feet;

THENCE, N. 40°18' W., 53.46 feet:

THENCE, N. 86°50' W., 114.18 feet;

THENCE, S. 40°47' E., 104.94 feet;

THENCE, S. 57°49' E., 155.76 feet; **THENCE**, S. 29°02' E., 70.62 feet:

THENCE, S. 03°41' E., 52.14 feet; THENCE, N. 73°52' E., 134.64 feet;

THENCE, S. 84°58' E., 559.02 feet;

THENCE, S. 75°44' E., 320.10 feet:

THENCE. S. 59°37' E., 748.44 feet:

THENCE, S. 52°11' E., 871.86 feet;

THENCE, S. 50°12' W., 149.16 feet;

THENCE, N. 41°48' W., 87.78 feet;

THENCE, S. 61°09' W., 20.46 feet;

THENCE, S. 09°50' W., 36.30 feet;

THENCE, N. 57°31' W., 97.02 feet;

THENCE, N. 41°28' W., 97.02 feet;

THENCE, S. 49°15' W., 25.74 feet;

THENCE, S. 22°01' E., 151.14 feet;

THENCE. N. 67°02' W., 62.04 feet:

THENCE, N. 62°13' W., 209.22 feet;

THENCE, N. 89°54' W., 497.64 feet;

THENCE, S. 71°32' W., 283.80 feet;

THENCE, N. 82°19' W., 140.58 feet;

THENCE, S. 75°23' W., 106.26 feet;

THENCE, S. 88°06' W., 664.62 feet;

LEGAL DESCRIPTION CONTINUED:

THENCE, S. 53°44' W., 106.59 feet to the Adjusted 1897 Right Bank Record Meanders;

THENCE, S. 53°44' W., 93.39 feet;

THENCE, S. 14°27' E., 106.26 feet;

THENCE, N. 83°47' E., 128.70 feet;

THENCE, S. 86°03' E., 241.56 feet;

THENCE, S. 30°08' E., 75.24 feet; **THENCE**, S. 85°40' E., 221.76 feet;

THENCE, S. 73°01' E., 72.60 feet;

THENCE, N. 78°33' E., 116.89 feet to the Adjusted 1897 Right Bank Record Meanders:

THENCE. N. 78°33' E.. 3.23 feet:

THENCE, N. 49°59' E., 159.06 feet;

THENCE. S. 67°43' E., 137,28 feet:

THENCE, N. 89°31' E., 165.00 feet;

THENCE, N. 84°52' E., 144.54 feet;

THENCE, S. 85°56' E., 147.84 feet;

THENCE, S. 71°49' E., 76.56 feet;

THENCE, S. 25°06' E., 75.24 feet;

THENCE, S. 54°30' W., 71.94 feet:

THENCE, S. 68°24' W., 240.24 feet to the Adjusted 1897 Right Bank Record Meanders;

THENCE, S. 68°24' W., 298.32 feet;

THENCE, S. 74°42' W., 384.78 feet:

THENCE, S. 62°33' W., 445.50 feet to the angle point of section 34 of township 12N and section 3 of township 11N;

THENCE, N. 89°59' E., along the line between sections 3 and 34, 2254.56 feet to the Adjusted 1897 Right Bank Record Meanders;

THENCE, N. 89°59' E., continuing along the line between sections 3 and 34, 1048.08 feet to the corner of sections 34 and 35 of township 12N and sections 2 and 3 of township 11N:

THENCE, N. 00°13' W., along the line between sections 34 and 35, 1056.00 feet to the Adjusted 1897 Left Bank Record Meanders;

THENCE, N. 00°13' W., continuing along the line between sections 34 and 35, 88.11 feet; to the POINT OF BEGINNING, containing ±98.11 acres.

BASIS OF BEARINGS: As shown on the official BLM plat, approved September 30, 2011, referenced to the true meridian.

Meaning and intending to describe the parcel derived from the Official Bureau of Land Management plats and field notes of the Dependent Resurvey and Survey of the Arkansas River Bed approved September 30, 2011. The purpose of this description is to describe the wet bed areas as shown on the plat. This is exclusively for use by the Arkansas Riverbed Authority and the Cherokee Nation of Oklahoma. Accuracy and acreages defined by the original survey documentation.

Note: See Exhibit "A" enlargement of the official Bureau of Land Management Plat attached.

David L. Page, Jr, LS #1566 (6/30/22)

David J. Page J. Page J. #566

6-30-22 DATE SIGNED



~BASIS OF BEARING~

5.89

RIVER

As shown on the official BLM plat, approved September 30, 2011, referenced to the true meridian.


LEGAL DESCRIPTION EXHIBIT

SECTION 34, TOWNSHIP 12 NORTH, RANGE 21 EAST SEQUOYAH AND MUSKOGEE COUNTY, STATE OF OKLAHOMA.

124 SOUTH 8th AVENUE
DURANT, OKLAHOMA 74701
(580) 920-9101 OR (580) 239-0176
FAX (580) 920-9121

DAVID L. PAGE JR. © 2022 PROFESSIONAL LAND SURVEYOR #1566 C.A. # 1991, EXPIRES 6-30-2023

Surveyor's Seal



DAVID L. PAGE, JR. P.L.S.

DATE SIGNED

LOCATION

SECTION 34 TOWNSHIP 12 NORTH, RANGE 21 EAST

SEQUOYAH AND MUSKOGEE COUNTY

GENERAL NOTES

SUBJECT TO EASEMENTS AND/OR RIGHTS-OF-WAY, EITHER RECORDED, OI IMPLIED, THEREOF.

NO UTILITIES OF ANY KIND HAVE BEEN LOCATED EXCEPT THOSE SHOWN OF THE ABOVE PLAT

CONTROLLING CORNERS FOR THIS LEGAL DESCRIPTION ARE AS INDICATED ON THE LOCATION MAP

THIS IS NOT A VALID LEGAL DESCRIPTION WITHOUT THE SURVEYORS ORIGINAL SIGNATURE AND ORIGINAL SEAL

PORTIONS OF THIS PLAT ARE IN COLOR, PHOTO AND ELECTRONIC COPIES OF THIS PLAT MAKE IT INVALID AND MAY ALTER ITS MEANING

THIS EXHIBIT AND LEGAL DESCRIPTION MEETS THE OKLAHOMA MINIMUM STANDARDS FOR THE PRACTICE OF LAND SURVEYING AS ADOPTED BY THE OKLAHOMA STATE BOARD OF LICENSURE FOR PROFESSIONAL ENGINEERS

NO.	REVISION/ISSUE	DATE
		·

SURVEY INFORMATION

FIELD WORK PERFORMED: DATE OF LAST SITE VISIT: EXHIBIT COMPLETED:

NONE 6-30-22

NONE

Project Name and Address ARKANSAS RIVER EXHIBIT SECTION 34, TOWNSHIP 12 NORTH, RANGE 21 EAST SEQUOYAH AND MUSKOGEE COUNTY. STATE OF OKLAHOMA.

SCALE

1"=1000'

SHEET NO.

DATE

1 OF 1

6 - 30 - 22

LEGAL DESCRIPTION:

A parcel of land situated in section 34 of township 12 north, range 21 east, Indian Meridian, Sequoyah and Muskogee County, Oklahoma, being the wet bed acres of section 34, and being more particularly described as follows:

BEGINNING at the angle point of section 34 and 35, at the digitized 2003 left bank ordinary high-water mark, upstream along said mark in section 34;

THENCE, upstream along said mark, N. 54°25' W., 62.04 feet;

THENCE, N. 70°29' W., 337.13 feet to the angle point of sections 33 and 34, at the digitized 2003 left bank ordinary high-water mark;

THENCE, S. 00°01' E., along the line between sections 33 and 34, 148.83 feet to the corner of sections 33 and 34 of township 12N and sections 3 and 4 of township 11N;

THENCE, N. 89°59' E., along the line between sections 3 and 34, 367.95 feet to the POINT OF **BEGINNING**, containing ±0.70 of an acre.

BASIS OF BEARINGS: As shown on the official BLM plat, approved September 30, 2011, referenced to the true meridian.

Meaning and intending to describe the parcel derived from the Official Bureau of Land Management plats and field notes of the Dependent Resurvey and Survey of the Arkansas River Bed approved September 30, 2011. The purpose of this description is to describe the wet bed areas as shown on the plat. This is exclusively for use by the Arkansas Riverbed Authority and the Cherokee Nation of Oklahoma. Accuracy and acreages defined by the original survey documentation.

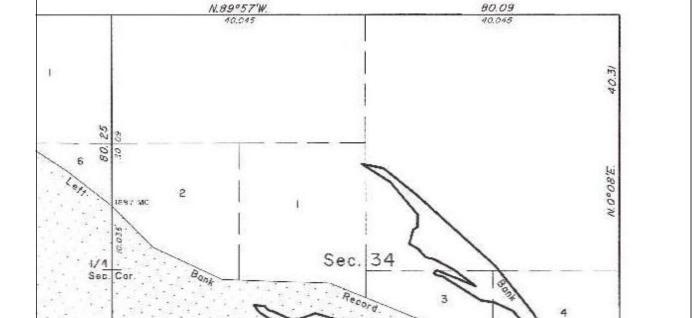
Note: See Exhibit "A" enlargement of the official Bureau of Land Management Plat attached.

David L. Page, Jr. (6/30/22) LS #1566

Sec. 27 **PROJECT LOCATION** RIVER

LOCATION MAP





Sec. 3

Sec. 27

SURVEYOR'S SPECIAL NOTE:


Bonk

937 MC

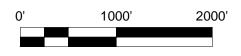
±0.70 Acres

5.89°59'W

- 1. MEANING AND INTENDING TO DESCRIBE THE PARCEL DERIVED FROM THE OFFICIAL BUREAU OF LAND MANAGEMENT PLATS AND FIELDNOTES OF THE DEPENDENT RESURVEY AND SURVEY OF THE ARKANSAS RIVER BED APPROVED SEPTEMBER 30, 2011. THE PURPOSE OF THIS DESCRIPTION IS TO DESCRIBE THE WET BED AREAS AS SHOWN ON THE PLAT. THIS IS EXCLUSIVELY FOR USE BY THE ARKANSAS RIVERBED AUTHORITY AND THE NATION OF OKLAHOMA. ACCURACY AND ACREAGES DEFINED BY THE ORIGINAL SURVEY DOCUMENTATION.
- 2. THIS IS NOT A BOUNDARY SURVEY AND IS NOT INTENDED TO BE USED AS A BOUNDARY SURVEY. NO FIELD WORK HAS BEEN DONE AND NO MONUMENTS HAVE BEEN VERIFIED.



ARKANSAS



A parcel of land situated in section 34 of township 12 north, range 21 east, Indian Meridian, Sequoyah and Muskogee County, Oklahoma, being the wet bed acres of section 34, and being more particularly described as follows:

BEGINNING at the angle point of section 34 and 35, at the digitized 2003 left bank ordinary high-water mark, upstream along said mark in section 34;

THENCE, upstream along said mark, N. 54°25' W., 62.04 feet;

THENCE, N. 70°29' W., 337.13 feet to the angle point of sections 33 and 34, at the digitized 2003 left bank ordinary high-water mark;

THENCE, S. 00°01' E., along the line between sections 33 and 34, 148.83 feet to the corner of sections 33 and 34 of township 12N and sections 3 and 4 of township 11N;

THENCE, N. 89°59' E., along the line between sections 3 and 34, 367.95 feet to the **POINT OF BEGINNING**, containing ±0.70 of an acre.

BASIS OF BEARINGS: As shown on the official BLM plat, approved September 30, 2011, referenced to the true meridian.

Meaning and intending to describe the parcel derived from the Official Bureau of Land Management plats and field notes of the Dependent Resurvey and Survey of the Arkansas River Bed approved September 30, 2011. The purpose of this description is to describe the wet bed areas as shown on the plat. This is exclusively for use by the Arkansas Riverbed Authority and the Cherokee Nation of Oklahoma. Accuracy and acreages defined by the original survey documentation.

Note: See Exhibit "A" enlargement of the official Bureau of Land Management Plat attached.

David L. Page, Jr. (6/30/22) LS #1566

David d. Page / DAVID L. PAGE, JR. P.L.S. #1566

6-30-22

DATE SIGNED

PAGE, JR 1566

DAVID **6-30-22**

OKLAHOMA

ESSIONAL

80.04

40.02

80.13

Sec. 28

See Steel No. 4

±295.18 Acres

B

5.89°59'W.

Sec. 33

Sec. 4

2007 Astanage Diver in Sections 33 and 3/

S.89°58 W

4

~BASIS OF BEARING~

As shown on the official BLM plat, approved September 30, 2011, referenced to the true meridian.

LEGAL DESCRIPTION EXHIBIT

SECTION 33, TOWNSHIP 12 NORTH, RANGE 21 EAST SEQUOYAH AND MUSKOGEE COUNTY, STATE OF OKLAHOMA.

LEGAL DESCRIPTION:

A parcel of land situated in section 33 of township 12 north, range 21 east, Indian Meridian, Seguovah and Muskogee County, Oklahoma, being the wet bed acres of section 33, and being more particularly described as follows:

BEGINNING at the angle point of section 33 and 34, at the digitized 2003 left bank ordinary high-water mark, upstream along said mark in section 33;

THENCE, upstream along said mark, N. 70°29' W., 94.51 feet;

THENCE, N. 53°43' W., 300.96 feet; THENCE, N. 48°21' W., 267.30 feet;

THENCE, N. 27°05' W., 240.88 feet;

THENCE, N. 07°49' W., 521.136 feet to the Adjusted 1897

THENCE, N. 07°49' W., 32,604 feet:

THENCE, S. 76°46' W., 70.488 feet to the Adjusted 1897 Right Bank Record Meanders:

THENCE, S. 76°46' W., 22.572 feet

THENCE, S. 02°53' E., 329.34 feet;

Right Bank Record Meanders:

THENCE, S. 39°13' E., 83.16 feet:

THENCE, S. 17°53' W., 48.84 feet;

THENCE, N. 37°46' W., 64.02 feet:

THENCE, N. 69°21' W., 61.38 feet:

THENCE, N. 34°54' W., 369.60 feet:

THENCE, N. 24°03' W., 162.822 feet to the Adjusted 1897 Right Bank Record Meanders;

THENCE, N. 24°03' W., 22.638 feet;

THENCE, N. 47°12' W., 184.14 feet;

THENCE, N. 22°07' E., 25.74 feet;

THENCE, N. 50°26' W., 191,40 feet:

THENCE, N. 31°37' W., 179.52 feet;

THENCE, N. 20°25' W., 817.74 feet;

THENCE, S. 80°38' E., 116.16 feet:

THENCE, S. 57°24' E., 234.30 feet;

THENCE, N. 16°55' E., 100.32 feet; THENCE, N. 67°10' E., 49.50 feet;

THENCE, S. 82°23' E., 50.82 feet:

THENCE, N. 49°44' E., 86,46 feet:

THENCE, N. 22°04' W., 195,36 feet:

THENCE, N. 50°01' W., 92.40 feet:

THENCE, N. 14°57' E., 62.04 feet:

THENCE, N. 88°05' E., 112.86 feet

THENCE, N. 41°27' E., 53,46 feet:

THENCE N 01°34' F 214 50 feet

THENCE S 68°36' W 62.70 feet:

THENCE. N. 44°28' W., 60,72 feet: THENCE, N. 88°59' W., 223.08 feet:

THENCE, N. 55°34' W., 56.76 feet;

THENCE, N. 21°03' E., 201.96 feet

THENCE, N. 38°01' E., 87.78 feet;

PROJECT LOCATION

LOCATION MAP

LEGAL DESCRIPTION CONTINUED: THENCE, N. 49°13' W., 116.82 feet;

THENCE, S. 70°23' W., 161.04 feet;

THENCE, S. 58°13' W., 155.10 feet; THENCE, N. 18°55' W., 656.04 feet;

THENCE, N. 36°39' W., 628.32 feet;

THENCE, N. 67°14' E., 48.84 feet;

THENCE, S. 39°26' E., 438.90 feet; THENCE, S. 55°24' E., 562.98 feet:

THENCE, S. 51°39' E., 114.84 feet;

THENCE, N. 68°48' E., 44.88 feet

THENCE, N. 06°34' W., 62.04 feet

THENCE, N. 46°45' W., 291.06 feet;

THENCE, N. 49°00' W., 753.72 feet;

THENCE, N. 38°31' W., 108,24 feet:

THENCE, N. 44°40' W., 50,16 feet

THENCE, S. 78°29' W., 42.90 feet; THENCE, S. 47°09' W., 46.20 feet;

THENCE, S. 19°53' E., 74.58 feet

THENCE, S. 53°53' W., 40.92 feet;

THENCE, N. 87°34' W., 90.42 feet;

THENCE, N. 21°24' W., 318.20 feet;

THENCE, N. 28°06' W., 455.40 feet;

THENCE, N. 30°18' E., 21.12 feet to the angle point of sections 28 and 33, at the digitized 2003 left bank ordinary high-water

THENCE, S. 89°58' W., along the line between sections 28 and 33, 1762.20 feet to the angle point of sections 28 and 33 at the digitized 2003 right bank ordinary high-water mark, downstream along said mark in section 33;

THENCE, downstream along aforesaid mark, S. 21°01' E., 908.16 feet:

THENCE, S. 19°12' E., 477.84 feet;

THENCE, S. 60°01' W., 9.834 feet to the Adjusted 1897 Right Bank Record Meanders

THENCE, S. 60°01' W., 110.946 feet;

THENCE, S. 15°42' E., 67.32 feet

THENCE, S. 62°22' E., 79.20 feet

THENCE, S. 45°59' W., 65.34 feet;

THENCE, S. 15°42' E., 296.34 feet;

THENCE, S. 02°27' E., 110.88 feet;

THENCE, S. 29°22' E., 209.88 feet:

THENCE, S. 00°07' W., 149.16 feet:

THENCE, S. 35°57' E., 93.06 feet; THENCE, S. 08°09' E., 345.18 feet;

THENCE, S. 67°20' E., 58.08 feet;

THENCE, S. 13°14' E., 2084.94 feet;

THENCE, S. 16°29' E., 263.34 feet;

THENCE, S. 22°04' E., 366.96 feet to the angle point of section 33 of township 12N and section 4 of township 11N;

THENCE, N. 89°59' E., along the line between sections 4 and 33. 3233.67 feet to the corner of sections 33 and 34 of township 12N and sections 3 and 4 of township 11N;

THENCE, N. 00°01' W., along the line between sections 33 and 34, 148.83 feet to the POINT OF BEGINNING, containing ±295.18 acres

BASIS OF BEARINGS: As shown on the official BLM plat, approved September 30, 2011, referenced to the true meridian

Meaning and intending to describe the parcel derived from the Official Bureau of Land Management plats and field notes of the Dependent Resurvey and Survey of the Arkansas River Bed approved September 30, 2011. The purpose of this description is to describe the wet bed areas as shown on the plat. This is exclusively for use by the Arkansas Riverbed Authority and the Cherokee Nation of Oklahoma. Accuracy and acreages defined by the original survey documentation

Note: See Exhibit "A" enlargement of the official Bureau of Land Management Plat attached.

> David L. Page, Jr. (6/30/22) LS #1566



124 SOUTH 8th AVENUE DURANT, OKLAHOMA 74701 (580) 920-9101 OR (580) 239-0176 FAX (580) 920-9121

DAVID L. PAGE JR. © 2022 PROFESSIONAL LAND SURVEYOR #1566 C.A. # 1991, EXPIRES 6-30-2023

Surveyor's Seal



DAVID L. PAGE, JR. P.L.S.

DATE SIGNED

LOCATION

SECTION 33 TOWNSHIP 12 NORTH, RANGE 21 EAST

SEQUOYAH AND MUSKOGEE COUNTY

GENERAL NOTES

SUBJECT TO EASEMENTS AND/OR RIGHTS-OF-WAY, EITHER RECORDED, OF

NO UTILITIES OF ANY KIND HAVE BEEN LOCATED EXCEPT THOSE SHOWN ON THE ABOVE PLAT

CONTROLLING CORNERS FOR THIS LEGAL DESCRIPTION ARE AS INDICATED ON THE LOCATION MAP THIS IS NOT A VALID LEGAL DESCRIPTION WITHOUT THE SURVEYORS ORIGINAL SIGNATURE AND ORIGINAL SEAL

PORTIONS OF THIS PLAT ARE IN COLOR, PHOTO AND ELECTRONIC COPIES O

THIS PLAT MAKE IT INVALID AND MAY ALTER ITS MEANING THIS EXHIBIT AND LEGAL DESCRIPTION MEETS THE OKLAHOMA MINIMUM STANDARDS FOR THE PRACTICE OF LAND SURVEYING AS ADOPTED BY THE OKLAHOMA STATE BOARD OF LICENSURE FOR PROFESSIONAL ENGINEERS

REVISION/ISSUE DATE

SURVEY INFORMATION

FIELD WORK PERFORMED: DATE OF LAST SITE VISIT EXHIBIT COMPLETED:

NONE 6-30-22

NONE

Project Name and Address ARKANSAS RIVER EXHIBIT

SECTION 33, TOWNSHIP 12 NORTH, RANGE 21 EAST SEQUOYAH AND MUSKOGEE COUNTY. STATE OF OKLAHOMA.

1"=1000

SHEET NO.

SCALE

1 OF 1

DATE 6 - 30 - 22

SURVEYOR'S SPECIAL NOTE:


12 N.

// N.

03 Arkansas River

. MEANING AND INTENDING TO DESCRIBE THE PARCEL DERIVED FROM THE OFFICIAL BUREAU OF LAND MANAGEMENT PLATS AND FIELDNOTES OF THE DEPENDENT RESURVEY AND SURVEY OF THE ARKANSAS RIVER BED APPROVED SEPTEMBER 30, 2011. THE PURPOSE OF THIS DESCRIPTION IS TO DESCRIBE THE WET BED AREAS AS SHOWN ON THE PLAT. THIS IS EXCLUSIVELY FOR USE BY THE ARKANSAS RIVERBED AUTHORITY AND THE CHEROKEE NATION OF OKLAHOMA. ACCURACY AND ACREAGES DEFINED BY THE ORIGINAL SURVEY DOCUMENTATION.

2. THIS IS NOT A BOUNDARY SURVEY AND IS NOT INTENDED TO BE USED AS A BOUNDARY SURVEY. NO FIELD WORK HAS BEEN DONE AND NO MONUMENTS HAVE BEEN VERIFIED.

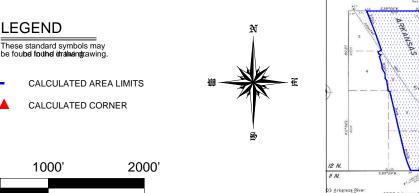


90

Sec. Cor.

897 MC

1997 MC



A parcel of land situated in section 33 of township 12 north, range 21 east, Indian Meridian, Sequoyah and Muskogee County, Oklahoma, being the wet bed acres of section 33, and being more particularly described as follows:

BEGINNING at the angle point of section 33 and 34, at the digitized 2003 left bank ordinary high-water mark, upstream along said mark in section 33:

THENCE, upstream along said mark, N. 70°29' W., 94.51 feet;

THENCE, N. 53°43' W., 300.96 feet;

THENCE, N. 48°21' W., 267.30 feet;

THENCE, N. 27°05' W., 240.88 feet;

THENCE, N. 07°49' W., 521.136 feet to the Adjusted 1897 Right Bank Record Meanders;

THENCE, N. 07°49' W., 32.604 feet;

THENCE, S. 76°46' W., 70.488 feet to the Adjusted 1897 Right Bank Record Meanders:

THENCE, S. 76°46' W., 22.572 feet;

THENCE, S. 02°53' E., 329.34 feet;

THENCE, S. 39°13' E., 83.16 feet;

THENCE, S. 17°53' W., 48.84 feet;

THENCE, N. 37°46' W., 64.02 feet;

THENCE, N. 69°21' W., 61.38 feet;

THENCE, N. 34°54' W., 369.60 feet;

THENCE, N. 24°03' W., 162.822 feet to the Adjusted 1897 Right Bank Record Meanders;

THENCE, N. 24°03' W., 22.638 feet;

THENCE, N. 47°12' W., 184.14 feet;

THENCE, N. 22°07' E., 25.74 feet;

THENCE, N. 50°26' W., 191.40 feet:

THENCE, N. 31°37' W., 179.52 feet;

THENCE, N. 20°25' W., 817.74 feet;

THENCE, S. 80°38' E., 116.16 feet;

THENCE. S. 57°24' E., 234,30 feet:

THENCE, N. 16°55' E., 100.32 feet;

THENCE, N. 67°10' E., 49.50 feet;

THENCE, S. 82°23' E., 50.82 feet;

THENCE, N. 49°44' E., 86.46 feet;

THENCE, N. 22°04' W., 195.36 feet;

THENCE, N. 50°01' W., 92.40 feet;

THENCE, N. 14°57' E., 62.04 feet;

THENCE, N. 88°05' E., 112.86 feet; **THENCE**, N. 41°27' E., 53.46 feet;

THENCE, N. 01°34' E., 214.50 feet;

THENCE. S. 68°36' W., 62,70 feet:

THENCE, N. 44°28' W., 60.72 feet;

THENCE, N. 88°59' W., 223.08 feet;

THENCE, N. 55°34' W., 56.76 feet;

THENCE, N. 21°03' E., 201.96 feet;

THENCE, N. 38°01' E., 87.78 feet;



LEGAL DESCRIPTION CONTINUED:

THENCE, N. 49°13' W., 116.82 feet;

THENCE, S. 70°23' W., 161.04 feet;

THENCE, S. 58°13' W., 155.10 feet;

THENCE, N. 18°55' W., 656.04 feet; **THENCE**, N. 36°39' W., 628.32 feet;

THENCE N 67°14' F 48 84 feet:

THENCE, S. 39°26' E., 438.90 feet;

THENCE. S. 55°24' E., 562.98 feet:

THENCE, S. 51°39' E., 114.84 feet:

THENCE. N. 68°48' E., 44.88 feet:

THENCE, N. 06°34' W., 62.04 feet;

THENCE, N. 46°45' W., 291.06 feet;

THENCE, N. 49°00' W., 753.72 feet;

THENCE, N. 38°31' W., 108.24 feet;

THENCE, N. 44°40' W., 50.16 feet;

...., ...,

THENCE, S. 78°29' W., 42.90 feet;

THENCE, S. 47°09' W., 46.20 feet;

THENCE, S. 19°53' E., 74.58 feet;

THENCE, S. 53°53' W., 40.92 feet;

THENCE, N. 87°34' W., 90.42 feet;

THENCE, N. 21°24' W., 318.20 feet;

THENCE. N. 28°06' W., 455,40 feet:

THENCE, N. $30^{\circ}18'$ E., 21.12 feet to the angle point of sections 28 and 33, at the digitized 2003 left bank ordinary high-water mark;

THENCE, S. 89°58' W., along the line between sections 28 and 33, 1762.20 feet to the angle point of sections 28 and 33 at the digitized 2003 right bank ordinary high-water mark, downstream along said mark in section 33;

THENCE, downstream along aforesaid mark, S. 21°01' E., 908.16 feet;

THENCE, S. 19°12' E., 477.84 feet;

THENCE, S. 60°01' W., 9.834 feet to the Adjusted 1897 Right Bank Record Meanders;

THENCE, S. 60°01' W., 110.946 feet;

THENCE, S. 15°42' E., 67.32 feet;

THENCE, S. 62°22' E., 79.20 feet;

THENCE, S. 45°59' W., 65.34 feet;

THENCE, S. 15°42' E., 296.34 feet;

THENCE, S. 02°27' E., 110.88 feet;

THENCE, S. 29°22' E., 209.88 feet;

THENCE, S. 00°07' W., 149.16 feet; **THENCE** S. 35°57' F. 93.06 feet:

THENCE, S. 08°09' E., 345.18 feet; **THENCE**. S. 67°20' E., 58.08 feet:

THENCE, S. 13°14' E., 2084.94 feet;

THENCE S 16°29' F 263 34 feet:

THENCE, S. 22°04' E., 366.96 feet to the angle point of section 33 of township 12N and section 4 of township 11N;

THENCE, N. 89°59' E., along the line between sections 4 and 33, 3233.67 feet to the corner of sections 33 and 34 of township 12N and sections 3 and 4 of township 11N;

THENCE, N. 00°01' W., along the line between sections 33 and 34, 148.83 feet to the **POINT OF BEGINNING**, containing ± 295.18 acres.

BASIS OF BEARINGS: As shown on the official BLM plat, approved September 30, 2011, referenced to the true meridian.

Meaning and intending to describe the parcel derived from the Official Bureau of Land Management plats and field notes of the Dependent Resurvey and Survey of the Arkansas River Bed approved September 30, 2011. The purpose of this description is to describe the wet bed areas as shown on the plat. This is exclusively for use by the Arkansas Riverbed Authority and the Cherokee Nation of Oklahoma. Accuracy and acreages defined by the original survey documentation.

Note: See Exhibit "A" enlargement of the official Bureau of Land Management Plat attached.

David L. Page, Jr. (6/30/22)

David J. Page / DAVID L. PAGE, JR. P.L.S. #566

6-30-22 date signed

79.90

Sec. 2

28

Sec.

SAC 33

N.89°56'W.

39.95

et No 3

rged

ram

0.74

S

1897

Sec. Cor.

103 / 60

0.02

SURVEYOR'S SPECIAL NOTE:

BY THE ORIGINAL SURVEY DOCUMENTATION.

MONUMENTS HAVE BEEN VERIFIED.

±116.58 Acres

. MEANING AND INTENDING TO DESCRIBE THE PARCEL DERIVED FROM

THE OFFICIAL BUREAU OF LAND MANAGEMENT PLATS AND FIELDNOTES OF

THE DEPENDENT RESURVEY AND SURVEY OF THE ARKANSAS RIVER BED

APPROVED SEPTEMBER 30, 2011. THE PURPOSE OF THIS DESCRIPTION IS

EXCLUSIVELY FOR USE BY THE ARKANSAS RIVERBED AUTHORITY AND THE CHEROKEE NATION OF OKLAHOMA. ACCURACY AND ACREAGES DEFINED

2. THIS IS NOT A BOUNDARY SURVEY AND IS NOT INTENDED TO BE USED

AS A BOUNDARY SURVEY. NO FIELD WORK HAS BEEN DONE AND NO

TO DESCRIBE THE WET BED AREAS AS SHOWN ON THE PLAT. THIS IS

S.89°58 W.

~BASIS OF BEARING~

NO006

Sec

As shown on the official BLM plat, approved September 30, 2011, referenced to the true meridian.

LEGAL DESCRIPTION EXHIBIT

SECTION 28, TOWNSHIP 12 NORTH, RANGE 21 EAST SEQUOYAH AND MUSKOGEE COUNTY, STATE OF OKLAHOMA.

LEGAL DESCRIPTION:

A parcel of land situated in section 28 of township 12 north, range 21 east, Indian Meridian, Sequoyah and Muskogee County, Oklahoma, being the wet bed acres of section 28, and being more particularly described as

BEGINNING at the angle point of section 28 and 33, at the digitized 2003 left bank ordinary high-water mark, upstream along said mark in section 28;

THENCE, upstream along said mark, N. 30°18' E., 62.04

THENCE, N. 20°33' W., 215.82 feet to the Adjusted 1897 Left Bank Record Meanders

THENCE, N. 20°33' W., 2.64 feet:

THENCE, N. 24°52' W., 320.10 feet;

THENCE, N. 24°52' W., 291,72 feet:

THENCE, N. 24°52' W., 434.94 feet;

THENCE, N. 29°16' W., 1838.76 feet;

THENCE, N. 31°55' W., 409.20 feet;

THENCE, S. 74°16' W., 63.36 feet;

THENCE, N. 14°48' W., 106.92 feet;

THENCE, N. 18°14' E., 37.62 feet;

THENCE, N. 74°46' W., 94.38 feet;

THENCE, N. 08°04' W., 159.06 feet;

THENCE. N. 79°11' W., 120,12 feet:

THENCE, N. 35°41' W., 394.02 feet;

THENCE, N. 11°24' W., 178.20 feet;

THENCE, N. 41°29' W., 122,10 feet:

THENCE, N. 14°11' W., 115.50 feet;

THENCE, N. 28°11' W., 65.34 feet;

THENCE, N. 52°41' W., 36.30 feet to the angle point of sections 28 and 29, at the digitized 2003 left bank ordinary high-water mark:

THENCE, S. 00°12' W., along the line between sections 28 and 29, 2649.90 feet to the angle point of sections 28 and 29, at the digitized 2003 right bank ordinary high-water mark, downstream along said mark in section

LEGAL DESCRIPTION CONTINUED:

THENCE, downstream along aforesaid mark, S. 22°50' E., 491.70 feet;

THENCE, S. 41°03' W., 25.74 feet;

THENCE, N. 66°01' W., 32.34 feet;

THENCE, N. 29°45' E., 25.08 feet:

THENCE, N. 33°25' W., 285.45 feet to the angle point of sections 28 and 29, at the digitized 2003 right bank ordinary high-water mark:

THENCE, S. 00°12' W., along the line between sections 28 and 29, 181.50 feet to the angle point of sections 28 and 29, at the digitized 2003 right bank ordinary high-water mark, downstream along said mark in section

THENCE, downstream along aforesaid mark, S. 32°25' E., 131.34 feet:

THENCE, S. 37°40' E., 278.52 feet;

THENCE, S. 21°11' E., 968.88 feet to the angle point of sections 28 and 33:

THENCE, N. 89°58' E., along the line between sections 28 and 33, 1762,20 feet to the POINT OF BEGINNING. containing ±116.58 acres.

BASIS OF BEARINGS: As shown on the official BLM plat, approved September 30, 2011, referenced to the true

Meaning and intending to describe the parcel derived from the Official Bureau of Land Management plats and field notes of the Dependent Resurvey and Survey of the Arkansas River Bed approved September 30, 2011. The purpose of this description is to describe the wet bed areas as shown on the plat. This is exclusively for use by the Arkansas Riverbed Authority and the Cherokee Nation of Oklahoma. Accuracy and acreages defined by the original survey documentation.


Note: See Exhibit "A" enlargement of the official Bureau of Land Management Plat attached.

> David L. Page, Jr. (6/30/22) LS #1566

124 SOUTH 8th AVENUE DURANT, OKLAHOMA 74701 (580) 920-9101 OR (580) 239-0176 FAX (580) 920-9121

DAVID L. PAGE JR. © 2022 PROFESSIONAL LAND SURVEYOR #1566 C.A. # 1991, EXPIRES 6-30-2023

Surveyor's Seal



DAVID L. PAGE, JR. P.L.S.

DATE SIGNED

LOCATION

SECTION 28 TOWNSHIP 12 NORTH, RANGE 21 EAST

SEQUOYAH AND MUSKOGEE COUNTY

GENERAL NOTES

SUBJECT TO EASEMENTS AND/OR RIGHTS-OF-WAY, EITHER RECORDED, OF

NO UTILITIES OF ANY KIND HAVE BEEN LOCATED EXCEPT THOSE SHOWN ON THE ABOVE PLAT

CONTROLLING CORNERS FOR THIS LEGAL DESCRIPTION ARE AS INDICATED ON THE LOCATION MAP

THIS IS NOT A VALID LEGAL DESCRIPTION WITHOUT THE SURVEYORS ORIGINAL SIGNATURE AND ORIGINAL SEAL

PORTIONS OF THIS PLAT ARE IN COLOR, PHOTO AND ELECTRONIC COPIES O THIS PLAT MAKE IT INVALID AND MAY ALTER ITS MEANING

THIS EXHIBIT AND LEGAL DESCRIPTION MEETS THE OKLAHOMA MINIMUM STANDARDS FOR THE PRACTICE OF LAND SURVEYING AS ADOPTED BY THE OKLAHOMA STATE BOARD OF LICENSURE FOR PROFESSIONAL ENGINEERS

NO.	REVISION/ISSUE	DATE
CUDVEY INFORMATION		

SURVEY INFORMATION

FIELD WORK PERFORMED: DATE OF LAST SITE VISIT EXHIBIT COMPLETED:

NONE 6-30-22

NONE

Project Name and Address ARKANSAS RIVER EXHIBIT SECTION 28, TOWNSHIP 12 NORTH, RANGE 21 EAST SEQUOYAH AND MUSKOGEE COUNTY. STATE OF OKLAHOMA.

SCALE

1"=1000'

SHEET NO.

1 OF 1

DATE 6 - 30 - 22

LEGEND CALCULATED AREA LIMITS

1000' 2000

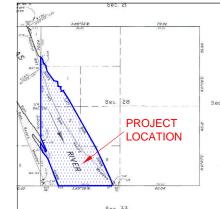
These standard symbols may

80.04

CALCULATED CORNER







LOCATION MAP

A parcel of land situated in section 28 of township 12 north, range 21 east, Indian Meridian, Seguoyah and Muskogee County, Oklahoma, being the wet bed acres of section 28, and being more particularly described as follows:

BEGINNING at the angle point of section 28 and 33, at the digitized 2003 left bank ordinary high-water mark, upstream along said mark in section 28:

THENCE, upstream along said mark, N. 30°18' E., 62.04 feet;

THENCE, N. 20°33' W., 215.82 feet to the Adjusted 1897 Left Bank Record Meanders;

THENCE, N. 20°33' W., 2.64 feet;

THENCE, N. 24°52' W., 320.10 feet;

THENCE, N. 24°52' W., 291.72 feet;

THENCE, N. 24°52' W., 434.94 feet;

THENCE, N. 29°16' W., 1838.76 feet;

THENCE N 31°55' W 409 20 feet:

THENCE, S. 74°16' W., 63.36 feet;

THENCE, N. 14°48' W., 106.92 feet;

THENCE, N. 18°14' E., 37.62 feet;

THENCE, N. 74°46' W., 94.38 feet;

THENCE, N. 08°04' W., 159.06 feet;

THENCE, N. 79°11' W., 120.12 feet;

THENCE, N. 35°41' W., 394.02 feet;

THENCE, N. 11°24' W., 178.20 feet;

THENCE, N. 41°29' W., 122.10 feet;

THENCE, N. 14°11' W., 115.50 feet;

THENCE, N. 28°11' W., 65.34 feet;

THENCE, N. 52°41' W., 36.30 feet to the angle point of sections 28 and 29, at the digitized 2003 left bank ordinary high-water mark;

THENCE, S. 00°12' W., along the line between sections 28 and 29, 2649.90 feet to the angle point of sections 28 and 29, at the digitized 2003 right bank ordinary high-water mark, downstream along said mark in section 28;

THENCE, downstream along aforesaid mark, S. 22°50' E., 491.70 feet;

THENCE, S. 41°03' W., 25.74 feet;

THENCE, N. 66°01' W., 32.34 feet;

THENCE, N. 29°45' E., 25.08 feet;

THENCE, N. 33°25' W., 285.45 feet to the angle point of sections 28 and 29, at the digitized 2003 right bank ordinary high-water mark;

THENCE, S. 00°12' W., along the line between sections 28 and 29, 181.50 feet to the angle point of sections 28 and 29, at the digitized 2003 right bank ordinary high-water mark, downstream along said mark in section 28;

THENCE, downstream along aforesaid mark, S. 32°25' E., 131.34 feet;

THENCE, S. 37°40' E., 278,52 feet;

THENCE, S. 21°11' E., 968.88 feet to the angle point of sections 28 and 33;

THENCE, N. 89°58' E., along the line between sections 28 and 33, 1762.20 feet to the POINT OF BEGINNING, containing ±116.58 acres.

BASIS OF BEARINGS: As shown on the official BLM plat, approved September 30, 2011, referenced to the true meridian.

Meaning and intending to describe the parcel derived from the Official Bureau of Land Management plats and field notes of the Dependent Resurvey and Survey of the Arkansas River Bed approved September 30, 2011. The purpose of this description is to describe the wet bed areas as shown on the plat. This is exclusively for use by the Arkansas Riverbed Authority and the Cherokee Nation of Oklahoma. Accuracy and acreages defined by the original survey documentation.

Note: See Exhibit "A" enlargement of the official Bureau of Land Management Plat attached.

David L. Page, Jr. (6/30/22) LS #1566

David A. Page / DAVID L. PAGE, JR. P.L.S. #1566

DATE SIGNED

ESSION

6-30-22 PAGE, JR

1897 MC

N.89°46'W.

Energed

Diagram

Sec

mar

40.02

80.20

Sec. ZU

See Sheet No. 3

Sec. 29

Sec. 32

~BASIS OF BEARING~

As shown on the official BLM plat, approved September 30, 2011, referenced to the true meridian.

LEGAL DESCRIPTION EXHIBIT

SECTION 29, TOWNSHIP 12 NORTH, RANGE 21 EAST SEQUOYAH AND MUSKOGEE COUNTY, STATE OF OKLAHOMA.

LEGAL DESCRIPTION:

A parcel of land situated in section 29 of township 12 north, range 21 east, Indian Meridian, Sequoyah and Muskogee County, Oklahoma, being the wet bed acres of section 29, and being more particularly described as follows:

BEGINNING at the angle point of section 28 and 29, at the digitized 2003 right bank ordinary high-water mark, upstream along said mark in section 29:

THENCE, upstream along said mark, N. 22°50' W., 48.18 feet;

THENCE, N. 31°40' W., 316.80 feet;

THENCE, N. 43°06' W., 218.46 feet;

THENCE, N. 31°12' W., 338.58 feet;

THENCE, N. 66°17' W., 40.92 feet;

THENCE, N. 30°22' W., 1000.56 feet to the Adjusted 1897 Right Bank Record Meanders;

THENCE, N. 30°22' W., 22.44 feet;

THENCE, N. 54°18' W., 432.30 feet;

THENCE, N. 59°10' W., 1022.34 feet;

THENCE, N. 81°55' W., 270.60 feet;

THENCE, N. 59°21' W., 432.30 feet;

THENCE, S. 79°26' W., 69.30 feet;

THENCE N 43°22' W 448 80 feet:

THENCE. N. 69°32' W., 82.50 feet:

THENCE, N. 51°19' W., 199.98 feet;

THENCE N 28°09' W 168 96 feet:

THENCE, N. 37°59' W., 168.96 feet;

THENCE, N. 47°51' W., 324.06 feet;

THENCE, N. 27°16' W., 14.52 feet to the angle point of sections 20 and 28, at the digitized 2003 right bank ordinary high-water mark;

THENCE, N. 89°57' E., along the line between sections 20 and 28, 3521.76 feet to the angle point of sections 20 and 28, at the digitized 2003 left bank ordinary high-water mark, downstream along said mark in section 29;

THENCE, downstream along aforesaid mark, S. 34°55' E., 25.08 feet;

THENCE, S. 21°12' E., 465.30 feet;

THENCE, S. 21°12' E., 550.44 feet to the Adjusted 1897 Left Bank Record Meanders;

THENCE, S. 52°41′ E., 102.30 feet to the angle point of sections 28 and 29, at the digitized 2003 left bank ordinary high-water mark;

THENCE, S. 00°12′ W., along the line between sections 28 and 29, 2649.90 feet to the POINT OF BEGINNING, containing ±139.81 acres.

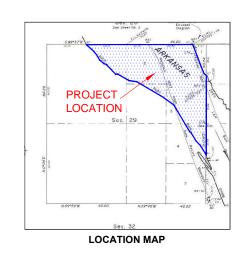
BASIS OF BEARINGS: As shown on the official BLM plat, approved September 30, 2011, referenced to the true meridian.

Meaning and intending to describe the parcel derived from the Official Bureau of Land Management plats and field notes of the Dependent Resurvey and Survey of the Arkansas River Bed approved September 30, 2011. The purpose of this description is to describe the wet bed areas as shown on the plat. This is exclusively for use by the Arkansas Riverbed Authority and the Cherokee Nation of Oklahoma. Accuracy and acreages defined by the original survey documentation.

Note: See Exhibit "A" enlargement of the official Bureau of Land Management Plat attached.

David L. Page, Jr. (6/30/22) LS #1566

m E



124 SOUTH 6th AVENUE
DURANT, OKLAHOMA 74701
(580) 920-9101 OR (580) 239-0176
FAX (580) 920-9121

DAVID L. PAGE JR. © 2022
PROFESSIONAL LAND SURVEYOR #1566
C.A. # 1991, EXPIRES 6-30-2023

Surveyor's Seal



David J. Page / DAVID L. PAGE, JR. P.L.S. #5566

LOCATION

SECTION 29 TOWNSHIP 12 NORTH, RANGE 21 EAST

SEQUOYAH AND MUSKOGEE COUNTY

GENERAL NOTES

SUBJECT TO EASEMENTS AND/OR RIGHTS-OF-WAY, EITHER RECORDED, O IMPLIED, THEREOF.

NO UTILITIES OF ANY KIND HAVE BEEN LOCATED EXCEPT THOSE SHOWN OF THE ABOVE PLAT $% \left(1,0\right) =0$

CONTROLLING CORNERS FOR THIS LEGAL DESCRIPTION ARE AS INDICATED ON THE LOCATION MAP

THIS IS NOT A VALID LEGAL DESCRIPTION WITHOUT THE SURVEYORS ORIGINAL SIGNATURE AND ORIGINAL SEAL

PORTIONS OF THIS PLAT ARE IN COLOR, PHOTO AND ELECTRONIC COPIES OF THIS PLAT MAKE IT INVALID AND MAY ALTER ITS MEANING

THIS EXHIBIT AND LEGAL DESCRIPTION MEETS THE OKLAHOMA MINIMUM STANDARDS FOR THE PRACTICE OF LAND SURVEYING AS ADOPTED BY THE OKLAHOMA STATE BOARD OF LICENSURE FOR PROFESSIONAL ENGINEERS AND LAND SURVEYORS

NO.	REVISION/ISSUE	DATE

SURVEY INFORMATION

FIELD WORK PERFORMED:
DATE OF LAST SITE VISIT:
EXHIBIT COMPLETED:

NONE 6-30-22

NONE

Project Name and Address
ARKANSAS RIVER EXHIBIT

SECTION 29, TOWNSHIP 12 NORTH, RANGE 21 EAST SEQUOYAH AND MUSKOGEE COUNTY, STATE OF OKLAHOMA.

SCALE

1"=1000'

SHEET NO.

DATE

1 OF 1

6-30-22

SURVEYOR'S SPECIAL NOTE:

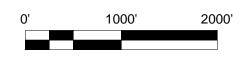
1. MEANING AND INTENDING TO DESCRIBE THE PARCEL DERIVED FROM THE OFFICIAL BUREAU OF LAND MANAGEMENT PLATS AND FIELDNOTES OF THE DEPENDENT RESURVEY AND SURVEY OF THE ARKANSAS RIVER BED APPROVED SEPTEMBER 30, 2011. THE PURPOSE OF THIS DESCRIPTION IS TO DESCRIBE THE WET BED AREAS AS SHOWN ON THE PLAT. THIS IS EXCLUSIVELY FOR USE BY THE ARKANSAS RIVERBED AUTHORITY AND THE CHEROKEE NATION OF OKLAHOMA. ACCURACY AND ACREAGES DEFINED BY THE ORIGINAL SURVEY DOCUMENTATION.

N.89°59'W.

40.00

2. THIS IS NOT A BOUNDARY SURVEY AND IS NOT INTENDED TO BE USED AS A BOUNDARY SURVEY. NO FIELD WORK HAS BEEN DONE AND NO MONUMENTS HAVE BEEN VERIFIED.





A parcel of land situated in section 29 of township 12 north, range 21 east, Indian Meridian, Sequoyah and Muskogee County, Oklahoma, being the wet bed acres of section 29, and being more particularly described as follows:

BEGINNING at the angle point of section 28 and 29, at the digitized 2003 right bank ordinary high-water mark, upstream along said mark in section 29:

THENCE, upstream along said mark, N. 22°50' W., 48.18 feet;

THENCE, N. 31°40' W., 316.80 feet;

THENCE, N. 43°06' W., 218.46 feet;

THENCE, N. 31°12' W., 338.58 feet;

THENCE, N. 66°17' W., 40.92 feet;

THENCE, N. 30°22' W., 1000.56 feet to the Adjusted 1897 Right Bank Record Meanders;

THENCE, N. 30°22' W., 22.44 feet;

THENCE. N. 54°18' W., 432.30 feet:

THENCE, N. 59°10' W., 1022.34 feet;

THENCE, N. 81°55' W., 270.60 feet;

THENCE, N. 59°21' W., 432.30 feet;

THENCE, S. 79°26' W., 69.30 feet;

THENCE, N. 43°22' W., 448.80 feet;

THENCE, N. 69°32' W., 82.50 feet;

THENCE, N. 51°19' W., 199.98 feet;

THENCE, N. 28°09' W., 168.96 feet;

THENCE, N. 37°59' W., 168.96 feet;

THENCE, N. 47°51' W., 324.06 feet;

THENCE, N. 27°16' W., 14.52 feet to the angle point of sections 20 and 28, at the digitized 2003 right bank ordinary high-water mark;

THENCE, N. 89°57′ E., along the line between sections 20 and 28, 3521.76 feet to the angle point of sections 20 and 28, at the digitized 2003 left bank ordinary high-water mark, downstream along said mark in section 29;

THENCE, downstream along aforesaid mark, S. 34°55' E., 25.08 feet;

THENCE, S. 21°12' E., 465.30 feet;

THENCE, S. 21°12' E., 550.44 feet to the Adjusted 1897 Left Bank Record Meanders;

THENCE, S. 52°41' E., 102.30 feet to the angle point of sections 28 and 29, at the digitized 2003 left bank ordinary high-water mark;

THENCE, S. 00°12' W., along the line between sections 28 and 29, 2649.90 feet to the POINT OF BEGINNING, containing ±139.81 acres.

BASIS OF BEARINGS: As shown on the official BLM plat, approved September 30, 2011, referenced to the true meridian.

Meaning and intending to describe the parcel derived from the Official Bureau of Land Management plats and field notes of the Dependent Resurvey and Survey of the Arkansas River Bed approved September 30, 2011. The purpose of this description is to describe the wet bed areas as shown on the plat. This is exclusively for use by the Arkansas Riverbed Authority and the Cherokee Nation of Oklahoma. Accuracy and acreages defined by the original survey documentation.

Note: See Exhibit "A" enlargement of the official Bureau of Land Management Plat attached.

David L. Page, Jr. (6/30/22) LS #1566

David A. Page 6-30-2

DAVID L. PAGE, JR. P.L.S. #1566 DATE SIGNE

1566

OKLAHOMA

ESSION

6-30-22 Page, Jr

~BASIS OF BEARING~

As shown on the official BLM plat, approved September 30, 2011, referenced to the true meridian.

LEGAL DESCRIPTION EXHIBIT

SECTION 29, TOWNSHIP 12 NORTH, RANGE 21 EAST SEQUOYAH AND MUSKOGEE COUNTY, STATE OF OKLAHOMA.

Sec. ZU Energed See Sheet No. 3 Diagram 1597 MC 80.20 Sec. 29 Sec. Cor. ±0.93 Acre 1037 N.89°59'W. 40.00 N.89°46'W. 40.02

Sec. 32

SURVEYOR'S SPECIAL NOTE:

1. MEANING AND INTENDING TO DESCRIBE THE PARCEL DERIVED FROM THE OFFICIAL BUREAU OF LAND MANAGEMENT PLATS AND FIELDNOTES OF THE DEPENDENT RESURVEY AND SURVEY OF THE ARKANSAS RIVER BED APPROVED SEPTEMBER 30, 2011. THE PURPOSE OF THIS DESCRIPTION IS TO DESCRIBE THE WET BED AREAS AS SHOWN ON THE PLAT. THIS IS EXCLUSIVELY FOR USE BY THE ARKANSAS RIVERBED AUTHORITY AND THE CHEROKEE NATION OF OKLAHOMA. ACCURACY AND ACREAGES DEFINED BY THE ORIGINAL SURVEY DOCUMENTATION.

2. THIS IS NOT A BOUNDARY SURVEY AND IS NOT INTENDED TO BE USED AS A BOUNDARY SURVEY. NO FIELD WORK HAS BEEN DONE AND NO MONUMENTS HAVE BEEN VERIFIED.

LEGEND These standard symbols may

CALCULATED AREA LIMITS CALCULATED CORNER



LEGAL DESCRIPTION:

A parcel of land situated in section 29 of township 12 north, range 21 east, Indian Meridian, Sequoyah and Muskogee County, Oklahoma, being the wet bed acres of section 29, and being more particularly

BEGINNING at the angle point of section 28 and 29, at the digitized 2003 right bank ordinary high-water mark, upstream along said mark in section 29;

THENCE, upstream along said mark, N. 33°25' W., 10.89 feet;

THENCE, N. 38°49' W., 371.58 feet;

THENCE, S. 70°21' W., 33.00 feet;

THENCE, S. 02°07' E., 73.92 feet;

THENCE, S. 32°25' E., 470.58 feet to the angle point of sections 28 and 29, at the digitized 2003 right bank ordinary high-water mark;

THENCE, N. 00°12' E., along the line between sections 28 and 29, 181.50 feet to the POINT OF BEGINNING, containing ±0.93 of an acre.

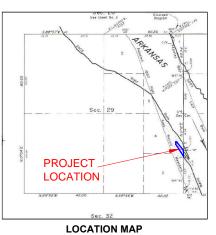
BASIS OF BEARINGS: As shown on the official BLM plat, approved September 30, 2011, referenced to the true meridian.

Meaning and intending to describe the parcel derived from the Official Bureau of Land Management plats and field notes of the Dependent Resurvey and Survey of the Arkansas River Bed approved September 30, 2011. The purpose of this description is to describe the wet bed areas as shown on the plat. This is exclusively for use by the Arkansas Riverbed Authority and the Cherokee Nation of Oklahoma. Accuracy and acreages defined by the original survey documentation.

Note: See Exhibit "A" enlargement of the official Bureau of Land Management Plat attached.

David L. Page, Jr. (6/30/22) LS #1566





124 SOUTH 8th AVENUE
DURANT, OKLAHOMA 74701
(580) 920-9101 OR (580) 239-0176
FAX (580) 920-9121

DAVID L. PAGE JR. © 2022 PROFESSIONAL LAND SURVEYOR #1566 C.A. # 1991, EXPIRES 6-30-2023

Surveyor's Seal



DAVID L. PAGE, JR. P.L.S.

DATE SIGNED

LOCATION

SECTION 29 TOWNSHIP 12 NORTH, RANGE 21 EAST

SEQUOYAH AND MUSKOGEE COUNTY

GENERAL NOTES

SUBJECT TO EASEMENTS AND/OR RIGHTS-OF-WAY, EITHER RECORDED, O

NO UTILITIES OF ANY KIND HAVE BEEN LOCATED EXCEPT THOSE SHOWN OF THE ABOVE PLAT

CONTROLLING CORNERS FOR THIS LEGAL DESCRIPTION ARE AS INDICATED ON THE LOCATION MAP THIS IS NOT A VALID LEGAL DESCRIPTION WITHOUT THE SURVEYORS ORIGINAL SIGNATURE AND ORIGINAL SEAL

PORTIONS OF THIS PLAT ARE IN COLOR, PHOTO AND ELECTRONIC COPIES OF

THIS PLAT MAKE IT INVALID AND MAY ALTER ITS MEANING THIS EXHIBIT AND LEGAL DESCRIPTION MEETS THE OKLAHOMA MINIMUM

STANDARDS FOR THE PRACTICE OF LAND SURVEYING AS ADOPTED BY THE OKLAHOMA STATE BOARD OF LICENSURE FOR PROFESSIONAL ENGINEERS

NO.	REVISION/ISSUE	DATE

SURVEY INFORMATION

FIELD WORK PERFORMED: DATE OF LAST SITE VISIT: EXHIBIT COMPLETED:

NONE 6-30-22

NONE

Project Name and Address ARKANSAS RIVER EXHIBIT SECTION 29, TOWNSHIP 12 NORTH, RANGE 21 EAST SEQUOYAH AND MUSKOGEE COUNTY. STATE OF OKLAHOMA.

SCALE 1"=1000' SHEET NO. 1 OF 1 DATE 6 - 30 - 22

A parcel of land situated in section 29 of township 12 north, range 21 east, Indian Meridian, Sequoyah and Muskogee County, Oklahoma, being the wet bed acres of section 29, and being more particularly described as follows:

BEGINNING at the angle point of section 28 and 29, at the digitized 2003 right bank ordinary high-water mark, upstream along said mark in section 29;

THENCE, upstream along said mark, N. 33°25' W., 10.89 feet;

THENCE, N. 38°49' W., 371.58 feet;

THENCE, S. 70°21' W., 33.00 feet;

THENCE, S. 02°07' E., 73.92 feet;

THENCE, S. 32°25′ E., 470.58 feet to the angle point of sections 28 and 29, at the digitized 2003 right bank ordinary high-water mark;

THENCE, N. $00^{\circ}12'$ E., along the line between sections 28 and 29, 181.50 feet to the POINT OF BEGINNING, containing ± 0.93 of an acre.

BASIS OF BEARINGS: As shown on the official BLM plat, approved September 30, 2011, referenced to the true meridian.

Meaning and intending to describe the parcel derived from the Official Bureau of Land Management plats and field notes of the Dependent Resurvey and Survey of the Arkansas River Bed approved September 30, 2011. The purpose of this description is to describe the wet bed areas as shown on the plat. This is exclusively for use by the Arkansas Riverbed Authority and the Cherokee Nation of Oklahoma. Accuracy and acreages defined by the original survey documentation.

Note: See Exhibit "A" enlargement of the official Bureau of Land Management Plat attached.

David L. Page, Jr. (6/30/22) LS #1566

David L. Page /
DAVID L. PAGE, JR. P.L.S. #566

DAME GIGNED

PAGE, JR 1566

FESSIONAL

6-30-22

~BASIS OF BEARING~

As shown on the official BLM plat, approved September 30, 2011, referenced to the true meridian.

LEGAL DESCRIPTION EXHIBIT

SECTION 20, TOWNSHIP 12 NORTH, RANGE 21 EAST SEQUOYAH AND MUSKOGEE COUNTY. STATE OF OKLAHOMA.

000.1 Enlarged Diagram No. 3 ISSV W 1397 WC 5.89°58'W 40.05 S.89°59'W. 40.03 14.29 25 5 SS/WC ILLINOIS ±192.50 Acres 19.79 0.06 F 5.89°57'W. 80.20 Sec Enlarged Diagram Sec. 29

See Sheet No. 4

LEGAL DESCRIPTION:

A parcel of land situated in section 20 of township 12 north, range 21 east, Indian Meridian, Sequoyah and Muskogee County, Oklahoma, being the wet bed acres of section 20, and being more particularly described as follows:

BEGINNING at the angle point of section 20 and 29, at the digitized 2003 left bank ordinary high-water mark, upstream along said mark in section 20;

THENCE, upstream along said mark, N. 34°55' W., 34.98 feet to the left bank of the Illinois River;

THENCE, N. 33°02' W., 400.62 feet to the angle point on the south bank of an island:

THENCE, along the 2003 left bank ordinary high-water mark and with the bank of aforesaid island, N. 17°10' W., 54.78 feet;

THENCE, N. 13°06' W., 72.60 feet;

THENCE, N. 32°11' W., 109.56 feet;

THENCE, N. 56°24' W., 104.94 feet;

THENCE, N. 52°23' W., 197.34 feet;

THENCE, N. 56°07' W., 169.62 feet;

THENCE, N. 54°21' W., 131.34 feet;

THENCE, N. 59°13' W., 141.24 feet;

THENCE, N. 72°47' W., 95.04 feet;

THENCE, S. 76°15' W., 69.30 feet;

THENCE, S. 25°21' W., 67.32 feet;

THENCE, S. 19°20' W., 64.02 feet;

THENCE, S. 17°13' W., 59.40 feet;

THENCE, S. 79°19' W., 45.54 feet; **THENCE**, S. 88°47' W., 112.20 feet;

THENCE, N. 61°41' W., 129.36 feet;

THENCE, N. 58°19' W., 151.80 feet;

THENCE, N. 27°47' W., 126.06 feet;

THENCE, N. 46°13' W., 58.08 feet;

THENCE, N. 01°04' W., 93.72 feet;

THENCE, N. 00°37' E., 116.16 feet to the angle point on the north bank of an island at the 2003 left bank ordinary high-water

THENCE, N. 47°19' W., along the historic boundary of the Arkansas River, 48.84 feet;

THENCE, N. 47°19' W., along the historic boundary of the Arkansas River, 321.42 feet;

LEGAL DESCRIPTION CONTINUED:

THENCE, N. 47°19' W., 138.60 feet to the right bank of the Illinois River at the Arkansas River digitized 2003 left bank ordinary high-water mark;

THENCE, N. 52°34' W., 2082.30 feet;

THENCE, N. 00°45' E., 25.08 feet;

THENCE, N. 54°08' W., 558.36 feet;

THENCE, N. 48°40' W., 343.86 feet;

THENCE, N. 52°03' W., 227.04 feet;

THENCE, N. 32°30' W., 434.28 feet to the angle point of sections 19 and 20, at the digitized 2003 left bank ordinary high-water mark;

THENCE, S. 00°08' W., along the line between sections 19 and 20, 2451.90 feet to the angle point of sections 19 and 20, at the digitized 2003 right bank ordinary high-water mark, downstream along said mark in section 20;

THENCE, downstream along aforesaid mark, S. 33°20' E., 28.38 feet:

THENCE S 42°46' F 803 88 feet:

THENCE, S. 31°01' E., 137.94 feet;

THENCE, S. 44°28' E., 681.78 feet;

THENCE, S. 30°43' E., 121.44 feet;

THENCE, S. 27°16' E., 283.80 feet to the angle point of sections 20 and 29, at the digitized 2003 right bank ordinary high-water mark;

THENCE, N. 89°57' E., along the line between sections 20 and 29, 3520.44 feet to the POINT OF BEGINNING, containing +192 50 acres

BASIS OF BEARINGS: As shown on the official BLM plat, approved September 30, 2011, referenced to the true meridian.

Meaning and intending to describe the parcel derived from the Official Bureau of Land Management plats and field notes of the Dependent Resurvey and Survey of the Arkansas River Bed approved September 30, 2011. The purpose of this description is to describe the wet bed areas as shown on the plat. This is exclusively for use by the Arkansas Riverbed Authority and the Cherokee Nation of Oklahoma. Accuracy and acreages defined by the original survey documentation.

Note: See Exhibit "A" enlargement of the official Bureau of Land Management Plat attached.

PROJECT

LOCATION

David L. Page, Jr. (6/30/22)

W E






124 SOUTH 8th AVENUE
DURANT, OKLAHOMA 74701
(580) 920-9101 OR (580) 239-0176
FAX (580) 920-9121

DAVID L. PAGE JR. © 2022

PROFESSIONAL LAND SURVEYOR #1566 C.A. # 1991, EXPIRES 6-30-2023

Surveyor's Seal



David J. Page DAVID L. PAGE, JR. P.L.S. 4566

LOCATION

SECTION 20 TOWNSHIP 12 NORTH, RANGE 21 EAST

SEQUOYAH AND MUSKOGEE COUNTY

GENERAL NOTES

SUBJECT TO EASEMENTS AND/OR RIGHTS-OF-WAY, EITHER RECORDED, OF IMPLIED, THEREOF.

NO UTILITIES OF ANY KIND HAVE BEEN LOCATED EXCEPT THOSE SHOWN ON THE ABOVE PLAT

CONTROLLING CORNERS FOR THIS LEGAL DESCRIPTION ARE AS INDICATED ON THE LOCATION MAP

THIS IS NOT A VALID LEGAL DESCRIPTION WITHOUT THE SURVEYORS ORIGINAL SIGNATURE AND ORIGINAL SEAL

PORTIONS OF THIS PLAT ARE IN COLOR, PHOTO AND ELECTRONIC COPIES OF

THIS PLAT MAKE IT INVALID AND MAY ALTER ITS MEANING

THIS ELAT MAKE IT INVALID AND MAY ALTER ITS MEANING

THIS EXHIBIT AND LEGAL DESCRIPTION MEETS THE OKLAHOMA MINIMUM.

THIS EXHIBIT AND LEGAL DESCRIPTION MEETS THE ORLAHOMA MINIMUM STANDARDS FOR THE PRACTICE OF LAND SURVEYING AS ADOPTED BY THE OKLAHOMA STATE BOARD OF LICENSURE FOR PROFESSIONAL ENGINEERS AND LAND SURVEYORS.

DEVICION /ICCITE

NO.	REVISION/ISSUE	DATE

SURVEY INFORMATION

FIELD WORK PERFORMED: DATE OF LAST SITE VISIT: EXHIBIT COMPLETED:

NONE 6-30-22

NONE

Project Name and Address
ARKANSAS RIVER EXHIBIT

ARKANSAS RIVER EXHIBIT SECTION 20, TOWNSHIP 12 NORTH, RANGE 21 EAST SEQUOYAH AND MUSKOGEE COUNTY, STATE OF OKLAHOMA.

1"=1000'

SHEET NO.

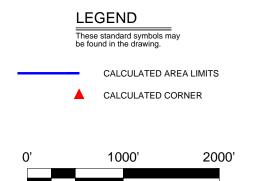
SCALE

1 OF 1

DATE 6-30-22

SURVEYOR'S SPECIAL NOTE:

- 1. MEANING AND INTENDING TO DESCRIBE THE PARCEL DERIVED FROM THE OFFICIAL BUREAU OF LAND MANAGEMENT PLATS AND FIELDNOTES OF THE DEPENDENT RESURVEY AND SURVEY OF THE ARKANSAS RIVER BED APPROVED SEPTEMBER 30, 2011. THE PURPOSE OF THIS DESCRIPTION IS TO DESCRIBE THE WET BED AREAS AS SHOWN ON THE PLAT. THIS IS EXCLUSIVELY FOR USE BY THE ARKANSAS RIVERBED AUTHORITY AND THE CHEROKEE NATION OF OKLAHOMA. ACCURACY AND ACREAGES DEFINED BY THE ORIGINAL SURVEY DOCUMENTATION.
- 2. THIS IS NOT A BOUNDARY SURVEY AND IS NOT INTENDED TO BE USED AS A BOUNDARY SURVEY. NO FIELD WORK HAS BEEN DONE AND NO MONUMENTS HAVE BEEN VERIFIED.



A parcel of land situated in section 20 of township 12 north, range 21 east, Indian Meridian, Sequoyah and Muskogee County, Oklahoma, being the wet bed acres of section 20, and being more particularly described as follows:

BEGINNING at the angle point of section 20 and 29, at the digitized 2003 left bank ordinary high-water mark, upstream along said mark in section 20:

THENCE, upstream along said mark, N. 34°55' W., 34.98 feet to the left bank of the Illinois River;

THENCE, N. 33°02' W., 400.62 feet to the angle point on the south bank of an island:

THENCE, along the 2003 left bank ordinary high-water mark and with the bank of aforesaid island, N. 17°10' W., 54.78 feet;

THENCE, N. 13°06' W., 72.60 feet;

THENCE, N. 32°11' W., 109.56 feet;

THENCE, N. 56°24' W., 104.94 feet;

THENCE, N. 52°23' W., 197.34 feet;

THENCE, N. 56°07' W., 169.62 feet;

THENCE, N. 54°21' W., 131.34 feet;

, - , - -

THENCE, N. 59°13' W., 141.24 feet; **THENCE**, N. 72°47' W., 95.04 feet;

THENCE, S. 76°15' W., 69.30 feet;

11121102, C. 70 10 11., 00.00 100t,

THENCE, S. 25°21' W., 67.32 feet;

 $\textbf{THENCE}, \, \textbf{S}. \, \, 19^{\circ}20' \, \, \textbf{W.}, \, 64.02 \, \text{feet};$

THENCE, S. 17°13' W., 59.40 feet;

THENCE, S. 79°19' W., 45.54 feet;

 $\textbf{THENCE}, \, S. \, 88^{\circ}47^{\prime} \, W., \, 112.20 \, \, \text{feet};$

THENCE, N. 61°41' W., 129.36 feet; **THENCE**, N. 58°19' W., 151.80 feet;

THENCE, N. 27°47' W., 126.06 feet;

THENCE, N. 46°13' W., 58.08 feet;

THENCE, N. 01°04' W., 93.72 feet;

THENCE, N. 00°37' E., 116.16 feet to the angle point on the north bank of an island at the 2003 left bank ordinary high-water mark;

THENCE, N. 47°19' W., along the historic boundary of the Arkansas River, 48.84 feet;

THENCE, N. 47°19' W., along the historic boundary of the Arkansas River, 321.42 feet;

LEGAL DESCRIPTION CONTINUED:

THENCE, N. 47°19' W., 138.60 feet to the right bank of the Illinois River at the Arkansas River digitized 2003 left bank ordinary high-water mark;

THENCE, N. 52°34' W., 2082.30 feet;

THENCE, N. 00°45' E., 25.08 feet;

THENCE, N. 54°08' W., 558.36 feet;

THENCE, N. 48°40' W., 343.86 feet;

THENCE, N. 52°03' W., 227.04 feet;

THENCE, N. 32°30′ W., 434.28 feet to the angle point of sections 19 and 20, at the digitized 2003 left bank ordinary high-water mark;

THENCE, S. 00°08' W., along the line between sections 19 and 20, 2451.90 feet to the angle point of sections 19 and 20, at the digitized 2003 right bank ordinary high-water mark, downstream along said mark in section 20;

THENCE, downstream along aforesaid mark, S. 33°20' E., 28.38 feet;

THENCE, S. 42°46' E., 803.88 feet;

THENCE, S. 31°01' E., 137.94 feet;

THENCE, S. 44°28' E., 681.78 feet;

THENCE, S. 30°43' E., 121.44 feet;

THENCE, S. 27°16' E., 283.80 feet to the angle point of sections 20 and 29, at the digitized 2003 right bank ordinary high-water mark;

THENCE, N. 89°57' E., along the line between sections 20 and 29, 3520.44 feet to the POINT OF BEGINNING, containing ±192.50 acres.

BASIS OF BEARINGS: As shown on the official BLM plat, approved September 30, 2011, referenced to the true meridian.

Meaning and intending to describe the parcel derived from the Official Bureau of Land Management plats and field notes of the Dependent Resurvey and Survey of the Arkansas River Bed approved September 30, 2011. The purpose of this description is to describe the wet bed areas as shown on the plat. This is exclusively for use by the Arkansas Riverbed Authority and the Cherokee Nation of Oklahoma. Accuracy and acreages defined by the original survey documentation.

Note: See Exhibit "A" enlargement of the official Bureau of Land Management Plat attached.

David L. Page, Jr. (6/30/22) LS #1566

David L. Page / DAVID L. PAGE, JR. P.L.S. #1566

DATE SIGNED

DAVID
6-30-22
PAGE, JR. 28

2003

±117.20 Acres

Sec. 18

See Sheet No. 2

Sec. 119

Sec. 30

16.96

38.47)

2

04.95

38,79

~BASIS OF BEARING~

See Shee

Enlarged

1297 WC 5.89

0.70

997 MC

N.0°08'E.

6

19.79

1887 Wo

14.29

5

As shown on the official BLM plat, approved September 30, 2011, referenced to the true meridian.

LEGAL DESCRIPTION EXHIBIT

SEQUOYAH AND MUSKOGEE COUNTY, STATE OF OKLAHOMA.

LEGAL DESCRIPTION:

A parcel of land situated in section 19 of township 12 north, range 21 east, Indian Meridian, Sequoyah and Muskogee County, Oklahoma, being the wet bed acres of section 19, and being more particularly described as follows:

BEGINNING at the angle point of section 19 and 20, at the digitized 2003 left bank ordinary high-water mark, upstream along said

THENCE, upstream along said mark, N. 32°30' W., 302.28 feet;

THENCE, N. 43°19' W., 186.12 feet;

THENCE, N. 03°15' W., 71.28 feet;

THENCE, N. 32°30' W., 54,78 feet

THENCE, N. 07°23' W., 77.88 feet;

THENCE, N. 39°52' W., 826,32 feet:

THENCE, N. 60°40' W., 87.91 feet to the angle point of sections 18 and 19, at the digitized 2003 left bank ordinary high-water mark;

THENCE, N. 89°53' W., along the line between sections 18 and 19, 1798.50 feet to the Adjusted 1893 Right Bank Record Meanders;

THENCE, N. 89°53' W., along the line between sections 18 and 19, 99.66 feet to the angle point of sections 18 and 19, at the digitized 2003 right bank ordinary high-water mark downstream along said mark in section 19;

THENCE, downstream along said mark, S. 22°10' E., 299.64 feet;

THENCE. S. 37°45' E., 117.48 feet:

THENCE, S. 23°30' E., 264.66 feet:

THENCE, S. 53°26' E., 107.58 feet:

THENCE, S. 36°16' E., 255.42 feet;

THENCE, S. 43°11' E., 588.06 feet

THENCE, S. 34°34' E., 143.88 feet;

THENCE, S. 28°18' E., 312.84 feet:

THENCE, S. 37°41' E., 330.00 feet;

THENCE, S. 36°47' E., 215.82 feet:

THENCE, S. 59°29' E., 90.42 feet;

THENCE, S. 34°02' E., 399.30 feet;

THENCE, S. 38°38' E., 234.96 feet; THENCE, S. 39°52' E., 640.20 feet;

THENCE, S. 47°14' E., 128,70 feet:

THENCE, S. 47°35' E., 137.94 feet;

THENCE, S. 41°02' E., 366.30 feet:

THENCE, S. 33°20' E., 84.48 feet to the angle point of sections 19 and 20, at the digitized 2003 right bank ordinary high-water mark;

THENCE, N. 00°08' E., along the line between sections 19 and 20, 2451.90 feet to the POINT OF BEGINNING, containing ±117.20

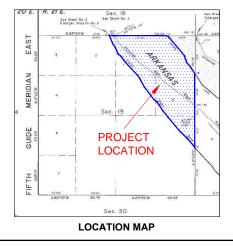
BASIS OF BEARINGS: As shown on the official BLM plat, approved September 30, 2011, referenced to the true meridian.

Meaning and intending to describe the parcel derived from the Official Bureau of Land Management plats and field notes of the Dependent Resurvey and Survey of the Arkansas River Bed approved September 30, 2011. The purpose of this description is to describe the wet bed areas as shown on the plat. This is exclusively for use by the Arkansas Riverbed Authority and the Cherokee Nation of Oklahoma. Accuracy and acreages defined by the original survey documentation.

Note: See Exhibit "A" enlargement of the official Bureau of Land Management Plat attached.

David L. Page, Jr. (6/30/22) LS #1566





124 SOUTH 8th AVENUE DURANT, OKLAHOMA 74701 (580) 920-9101 OR (580) 239-0176 FAX (580) 920-9121

DAVID L. PAGE JR. © 2022 PROFESSIONAL LAND SURVEYOR #1566 C.A. # 1991, EXPIRES 6-30-2023

Surveyor's Seal



DAVID L. PAGE, JR. P.L.S.

DATE SIGNED

LOCATION

SECTION 19 TOWNSHIP 12 NORTH, RANGE 21 EAST

SEQUOYAH AND MUSKOGEE COUNTY

GENERAL NOTES

SUBJECT TO EASEMENTS AND/OR RIGHTS-OF-WAY, EITHER RECORDED, O

NO UTILITIES OF ANY KIND HAVE BEEN LOCATED EXCEPT THOSE SHOWN OF THE ABOVE PLAT

CONTROLLING CORNERS FOR THIS LEGAL DESCRIPTION ARE AS INDICATED ON THE LOCATION MAP THIS IS NOT A VALID LEGAL DESCRIPTION WITHOUT THE SURVEYORS ORIGINAL SIGNATURE AND ORIGINAL SEAL

PORTIONS OF THIS PLAT ARE IN COLOR, PHOTO AND ELECTRONIC COPIES OF

THIS EXHIBIT AND LEGAL DESCRIPTION MEETS THE OKLAHOMA MINIMUM

STANDARDS FOR THE PRACTICE OF LAND SURVEYING AS ADOPTED BY THE OKLAHOMA STATE BOARD OF LICENSURE FOR PROFESSIONAL ENGINEERS

NO.	REVISION/ISSUE	DATE
, and the second		
OTIDATIA INDODUATION		

SURVEY INFORMATION

FIELD WORK PERFORMED: DATE OF LAST SITE VISIT: EXHIBIT COMPLETED:

NONE 6 - 30 - 22

NONE

Project Name and Address ARKANSAS RIVER EXHIBIT

SECTION 19, TOWNSHIP 12 NORTH, RANGE 21 EAST SEQUOYAH AND MUSKOGEE COUNTY. STATE OF OKLAHOMA.

1"=1000

SHEET NO.

SCALE

1 OF 1

DATE 6 - 30 - 22

SURVEYOR'S SPECIAL NOTE:

. MEANING AND INTENDING TO DESCRIBE THE PARCEL DERIVED FROM THE OFFICIAL BUREAU OF LAND MANAGEMENT PLATS AND FIELDNOTES OF THE DEPENDENT RESURVEY AND SURVEY OF THE ARKANSAS RIVER BED APPROVED SEPTEMBER 30, 2011. THE PURPOSE OF THIS DESCRIPTION IS TO DESCRIBE THE WET BED AREAS AS SHOWN ON THE PLAT. THIS IS EXCLUSIVELY FOR USE BY THE ARKANSAS RIVERBED AUTHORITY AND THE CHEROKEE NATION OF OKLAHOMA. ACCURACY AND ACREAGES DEFINED BY THE ORIGINAL SURVEY DOCUMENTATION.

(18.80)

N.89°55'W

20 E. R. 21 E.

S

D

ш

Z

MERIDIA

See Sheet No. 2 Enlarged Diagram No. 2

N.89°53'W.

(19.53)

3

2. THIS IS NOT A BOUNDARY SURVEY AND IS NOT INTENDED TO BE USED AS A BOUNDARY SURVEY. NO FIELD WORK HAS BEEN DONE AND NO MONUMENTS HAVE BEEN VERIFIED.




N.89°52'W.

CALCULATED AREA LIMITS

40.06

CALCULATED CORNER





A parcel of land situated in section 19 of township 12 north, range 21 east, Indian Meridian, Sequoyah and Muskogee County, Oklahoma, being the wet bed acres of section 19, and being more particularly described as follows:

BEGINNING at the angle point of section 19 and 20, at the digitized 2003 left bank ordinary high-water mark, upstream along said mark in section 19:

THENCE, upstream along said mark, N. 32°30' W., 302.28 feet;

THENCE, N. 43°19' W., 186.12 feet;

THENCE, N. 03°15' W., 71.28 feet;

THENCE, N. 32°30' W., 54.78 feet;

THENCE, N. 07°23' W., 77.88 feet;

THENCE, N. 39°52' W., 826.32 feet;

THENCE, N. 60°40' W., 87.91 feet to the angle point of sections 18 and 19, at the digitized 2003 left bank ordinary high-water mark;

THENCE, N. 89°53' W., along the line between sections 18 and 19, 1798.50 feet to the Adjusted 1893 Right Bank Record Meanders;

THENCE, N. 89°53' W., along the line between sections 18 and 19, 99.66 feet to the angle point of sections 18 and 19, at the digitized 2003 right bank ordinary high-water mark downstream along said mark in section 19;

THENCE, downstream along said mark, S. 22°10' E., 299.64 feet;

THENCE, S. 37°45' E., 117.48 feet;

THENCE, S. 23°30' E., 264.66 feet;

THENCE, S. 53°26' E., 107.58 feet;

THENCE, S. 36°16' E., 255.42 feet;

THENCE. S. 43°11' E., 588.06 feet:

THENCE, S. 34°34' E., 143.88 feet;

THENCE, S. 28°18' E., 312.84 feet;

THENCE, S. 37°41' E., 330.00 feet;

THENCE, S. 36°47' E., 215.82 feet;

THENCE, S. 59°29' E., 90.42 feet;

THENCE, S. 34°02' E., 399.30 feet;

THENCE, S. 38°38' E., 234.96 feet;

 $\textbf{THENCE}, \, S. \, 39^{\circ}52' \, \, \text{E.}, \, 640.20 \, \, \text{feet};$

THENCE, S. 47°14' E., 128.70 feet;

THENCE, S. 47°35' E., 137.94 feet;

THENCE, S. 41°02' E., 366.30 feet;

THENCE, S. 33°20' E., 84.48 feet to the angle point of sections 19 and 20, at the digitized 2003 right bank ordinary high-water mark;

THENCE, N. 00°08' E., along the line between sections 19 and 20, 2451.90 feet to the POINT OF BEGINNING, containing ±117.20 acres

BASIS OF BEARINGS: As shown on the official BLM plat, approved September 30, 2011, referenced to the true meridian.

Meaning and intending to describe the parcel derived from the Official Bureau of Land Management plats and field notes of the Dependent Resurvey and Survey of the Arkansas River Bed approved September 30, 2011. The purpose of this description is to describe the wet bed areas as shown on the plat. This is exclusively for use by the Arkansas Riverbed Authority and the Cherokee Nation of Oklahoma. Accuracy and acreages defined by the original survey documentation.

Note: See Exhibit "A" enlargement of the official Bureau of Land Management Plat attached.

David L. Page, Jr. (6/30/22) LS #1566

David L. Page / DAVID L. PAGE, JR. P.L.S. #266

6-00 22

ESSIONAL

6-30-22 Page, Jr 1566

OKLAHOMA

DATE SIGNE

11.89°57'W

40.00

~BASIS OF BEARING~

Sec.

See Enlarged

Diagram No. 3

As shown on the official BLM plat, approved September 30, 2011, referenced to the true meridian.

LEGAL DESCRIPTION EXHIBIT

SECTION 18, TOWNSHIP 12 NORTH, RANGE 21 EAST SEQUOYAH AND MUSKOGEE COUNTY, STATE OF OKLAHOMA.

LEGAL DESCRIPTION:

A parcel of land situated in section 18 of township 12 north, range 21 east, Indian Meridian, Sequoyah and Muskogee County, Oklahoma, being the wet bed acres of section 18, and being more particularly described as follows:

BEGINNING at the angle point of section 19 and 20, at the digitized 2003 left bank ordinary high-water mark, upstream along said mark in section 18;

THENCE, upstream along said mark, N. 60°40' W., 31.548 feet;

THENCE, N. 74°42' W., 132.66 feet;

THENCE, N. 23°03' W., 469.26 feet;

THENCE, N. 02°24' E., 109.56 feet;

THENCE, N. 23°07' W., 386.76 feet;

THENCE, N. 51°33' W., 248.16 feet;

THENCE, N. 23°22' W., 196.02 feet;

THENCE, N. 07°10' E., 77.22 feet;

THENCE, N. 22°47' W., 310.20 feet;

THENCE, N. 14°19' W., 116.69 feet to the Adjusted 1897 Left Bank Record Meanders

THENCE, N. 14°19' W., 487.872 feet;

THENCE, N. 08°05' W., 580.80 feet;

THENCE, N. 09°29' W., 429.00 feet;

THENCE, S. 87°15' W., 20.46 feet;

THENCE. N. 16°43' W., 509.52 feet:

THENCE, N. 30°57' E., 58.74 feet;

THENCE, N. 77°56' W., 48.84 feet;

THENCE, N. 16°46' W., 231.00 feet;

THENCE, N. 22°51' W., 125.40 feet;

THENCE, N. 29°01' W., 841.50 feet;

THENCE, N. 10°03' E., 85.80 feet;

THENCE, N. 51°02' W., 127.38 feet;

THENCE, N. 27°59' W., 325.38 feet to the angle point of sections 7 and 18, at the digitized 2003 left bank ordinary

THENCE, N. 89°57' W., along the line between sections 7 and 18, 528.00 feet to the corner of sections 7 and 18 of range 21E and sections 12 and 13 of range 20 E:

THENCE, S. 89°52' W., along the line between sections 13 and 18, 1632.84 feet to the angle point of sections 13 and 18, at the digitized 2003 right bank ordinary high-water mark, downstream along said mark in section 18;

THENCE, downstream along aforesaid mark, S. 00°05' E., 136.95 feet:

THENCE, S. 53°54' E., 51.612 feet;

THENCE, N. 51°24' E., 122.76 feet;

THENCE, N. 73°56' E., 122.10 feet;

LEGAL DESCRIPTION CONTINUED: THENCE, S. 74°16' E., 118.80 feet;

THENCE, S. 41°22' E., 723.36 feet;

THENCE, S. 17°52' E., 400.62 feet;

THENCE, S. 66°23' W., 55.44 feet;

THENCE, S. 83°23' W., 154.44 feet;

THENCE, S. 32°57' W., 81.84 feet;

THENCE, S. 02°27' E., 89.10 feet;

THENCE, S. 15°30' E., 151,14 feet;

THENCE, N. 83°18' E., 173.58 feet;

THENCE, S. 82°20' E., 72.60 feet:

THENCE, S. 56°21' E., 93.06 feet;

THENCE, S. 37°34' E., 79.20 feet;

THENCE S 16°10' F 107.58 feet:

THENCE, S. 37°11' E., 350.46 feet;

THENCE, S. 19°40' E., 823.68 feet;

THENCE, S. 13°21' W., 654.72 feet;

THENCE, S. 15°42' E., 355.74 feet;

THENCE, S. 27°08' E., 927.30 feet;

THENCE, S. 22°10' E., 66.00 feet;

THENCE, S. 22°10' E., 873.18 feet to the angle point of sections 18 and 19, at the digitized 2003 left bank ordinary high-water

THENCE, S. 89°53' E., along the line between sections 18 and 19, 99.66 feet to the Adjusted 1893 RIght Bank Record

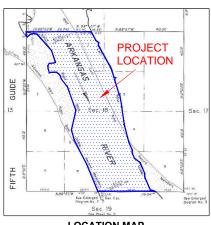
THENCE, S. 89°53' E., continuing along the line between sections 18 and 19, 1798.50 feet to the POINT OF BEGINNING, containing ±212.51 acres.

BASIS OF BEARINGS: As shown on the official BLM plat, approved September 30, 2011, referenced to the true meridian.

Meaning and intending to describe the parcel derived from the Official Bureau of Land Management plats and field notes of the Dependent Resurvey and Survey of the Arkansas River Bed approved September 30, 2011. The purpose of this description is to describe the wet bed areas as shown on the plat. This is exclusively for use by the Arkansas Riverbed Authority and the Cherokee Nation of Oklahoma. Accuracy and acreages defined by the original survey documentation.

Note: See Exhibit "A" enlargement of the official Bureau of Land Management Plat attached.

> David L. Page, Jr. (6/30/22) LS #1566




LOCATION MAP

124 SOUTH 8th AVENUE DURANT, OKLAHOMA 74701 (580) 920-9101 OR (580) 239-0176 FAX (580) 920-9121

DAVID L. PAGE JR. © 2022 PROFESSIONAL LAND SURVEYOR #1566 C.A. # 1991, EXPIRES 6-30-2023

Surveyor's Seal



DAVID L. PAGE, JR. P.L.S.

DATE SIGNED

LOCATION

SECTION 18 TOWNSHIP 12 NORTH, RANGE 21 EAST

SEQUOYAH AND MUSKOGEE COUNTY

GENERAL NOTES

SUBJECT TO EASEMENTS AND/OR RIGHTS-OF-WAY, EITHER RECORDED, OF

NO UTILITIES OF ANY KIND HAVE BEEN LOCATED EXCEPT THOSE SHOWN ON THE ABOVE PLAT

CONTROLLING CORNERS FOR THIS LEGAL DESCRIPTION ARE AS INDICATED ON THE LOCATION MAP

THIS IS NOT A VALID LEGAL DESCRIPTION WITHOUT THE SURVEYORS ORIGINAL SIGNATURE AND ORIGINAL SEAL PORTIONS OF THIS PLAT ARE IN COLOR, PHOTO AND ELECTRONIC COPIES O

THIS PLAT MAKE IT INVALID AND MAY ALTER ITS MEANING

THIS EXHIBIT AND LEGAL DESCRIPTION MEETS THE OKLAHOMA MINIMUM STANDARDS FOR THE PRACTICE OF LAND SURVEYING AS ADOPTED BY THE OKLAHOMA STATE BOARD OF LICENSURE FOR PROFESSIONAL ENGINEERS

REVISION/ISSUE	DATE
	REVISION/ISSUE

SURVEY INFORMATION

FIELD WORK PERFORMED: DATE OF LAST SITE VISIT EXHIBIT COMPLETED:

NONE 6-30-22

NONE

Project Name and Address ARKANSAS RIVER EXHIBIT

SECTION 18, TOWNSHIP 12 NORTH, RANGE 21 EAST SEQUOYAH AND MUSKOGEE COUNTY. STATE OF OKLAHOMA.

SCALE

1"=1000

SHEET NO.

1 OF 1

DATE 6 - 30 - 22

MONUMENTS HAVE BEEN VERIFIED.

BY THE ORIGINAL SURVEY DOCUMENTATION.

2. THIS IS NOT A BOUNDARY SURVEY AND IS NOT INTENDED TO BE USED AS A BOUNDARY SURVEY. NO FIELD WORK HAS BEEN DONE AND NO

. MEANING AND INTENDING TO DESCRIBE THE PARCEL DERIVED FROM

THE OFFICIAL BUREAU OF LAND MANAGEMENT PLATS AND FIELDNOTES OF

THE DEPENDENT RESURVEY AND SURVEY OF THE ARKANSAS RIVER BED

APPROVED SEPTEMBER 30, 2011. THE PURPOSE OF THIS DESCRIPTION IS

EXCLUSIVELY FOR USE BY THE ARKANSAS RIVERBED AUTHORITY AND THE CHEROKEE NATION OF OKLAHOMA. ACCURACY AND ACREAGES DEFINED

TO DESCRIBE THE WET BED AREAS AS SHOWN ON THE PLAT. THIS IS

(S.89°52'W.

Carlo de Carlo

GUID

13

L

L

SURVEYOR'S SPECIAL NOTE:

18:37 MC

24.741

BET ME

ANS

8

N.89°53'W.

08.471

See Enlarged

Diagram No. 2

Sec. Cor.

Sec. 19

See Sheet No.

 \triangleright

S

14.40

Sec. 18

±212.51 Acres

LEGEND

79.04

These standard symbols may

CALCULATED AREA LIMITS CALCULATED CORNER

2000 1000'

A parcel of land situated in section 18 of township 12 north, range 21 east, Indian Meridian, Sequoyah and Muskogee County, Oklahoma, being the wet bed acres of section 18, and being more particularly described as follows:

BEGINNING at the angle point of section 19 and 20, at the digitized 2003 left bank ordinary high-water mark, upstream along said mark in section 18;

THENCE, upstream along said mark, N. 60°40' W., 31.548 feet:

THENCE, N. 74°42' W., 132.66 feet;

THENCE, N. 23°03' W., 469.26 feet;

THENCE, N. 02°24' E., 109.56 feet;

THENCE, N. 23°07' W., 386.76 feet;

THENCE, N. 51°33' W., 248.16 feet;

THENCE, N. 23°22' W., 196.02 feet;

THENCE, N. 07°10' E., 77.22 feet;

THENCE, N. 22°47' W., 310.20 feet;

THENCE, N. 14°19' W., 116.69 feet to the Adjusted 1897 Left Bank Record Meanders;

THENCE, N. 14°19' W., 487.872 feet;

THENCE, N. 08°05' W., 580.80 feet;

THENCE, N. 09°29' W., 429.00 feet;

THENCE, S. 87°15' W., 20.46 feet;

THENCE, N. 16°43' W., 509.52 feet;

THENCE, N. 30°57' E., 58.74 feet;

THENCE, N. 77°56' W., 48.84 feet;

THENCE, N. 16°46' W., 231.00 feet;

THENCE, N. 22°51' W., 125.40 feet;

 $\textbf{THENCE}, \, \text{N. } 29^{\circ}01' \, \text{W., } 841.50 \, \text{feet};$

 $\textbf{THENCE},\,N.\,\,10^{\circ}03'\,\,E.,\,85.80\,\,\text{feet};$

THENCE, N. 51°02' W., 127.38 feet;

THENCE, N. 27°59' W., 325.38 feet to the angle point of sections 7 and 18, at the digitized 2003 left bank ordinary high-water mark;

THENCE, N. 89°57' W., along the line between sections 7 and 18, 528.00 feet to the corner of sections 7 and 18 of range 21E and sections 12 and 13 of range 20 E;

THENCE, S. 89°52' W., along the line between sections 13 and 18, 1632.84 feet to the angle point of sections 13 and 18, at the digitized 2003 right bank ordinary high-water mark, downstream along said mark in section 18;

THENCE, downstream along aforesaid mark, S. 00°05' E., 136.95 feet;

THENCE, S. 53°54' E., 51.612 feet;

THENCE, N. 51°24' E., 122.76 feet;

THENCE, N. 73°56' E., 122.10 feet;

LEGAL DESCRIPTION CONTINUED:

THENCE, S. 74°16' E., 118.80 feet;

THENCE, S. 41°22' E., 723.36 feet;

THENCE, S. 17°52' E., 400.62 feet;

THENCE, S. 66°23' W., 55.44 feet;

THENCE, S. 83°23' W., 154.44 feet;

THENCE, S. 32°57' W., 81.84 feet;

THENCE, S. 02°27' E., 89.10 feet;

THENCE, S. 15°30' E., 151.14 feet;

THENCE, N. 83°18' E., 173.58 feet;

THENCE, S. 82°20' E., 72.60 feet;

THENCE, S. 56°21' E., 93.06 feet;

THENCE, S. 37°34' E., 79.20 feet;

THENCE, S. 16°10' E., 107.58 feet;

THENCE, S. 37°11' E., 350.46 feet;

THENCE, S. 19°40' E., 823.68 feet;

THENCE, S. 13°21' W., 654.72 feet;

THENCE, S. 15°42' E., 355.74 feet;

THENCE, S. 27°08' E., 927.30 feet;

THENCE, S. 22°10' E., 66.00 feet;

THENCE, S. 22°10′ E., 873.18 feet to the angle point of sections 18 and 19, at the digitized 2003 left bank ordinary high-water mark:

THENCE, S. 89°53' E., along the line between sections 18 and 19, 99.66 feet to the Adjusted 1893 RIght Bank Record Meanders:

THENCE, S. 89°53′ E., continuing along the line between sections 18 and 19, 1798.50 feet to the POINT OF BEGINNING, containing ±212.51 acres.

BASIS OF BEARINGS: As shown on the official BLM plat, approved September 30, 2011, referenced to the true meridian.

Meaning and intending to describe the parcel derived from the Official Bureau of Land Management plats and field notes of the Dependent Resurvey and Survey of the Arkansas River Bed approved September 30, 2011. The purpose of this description is to describe the wet bed areas as shown on the plat. This is exclusively for use by the Arkansas Riverbed Authority and the Cherokee Nation of Oklahoma. Accuracy and acreages defined by the original survey documentation.

Note: See Exhibit "A" enlargement of the official Bureau of Land Management Plat attached.

David L. Page, Jr. (6/30/22) LS #1566

David L. Page / DAVID L. PAGE, JR. P.L.S. #5566

0-00 22

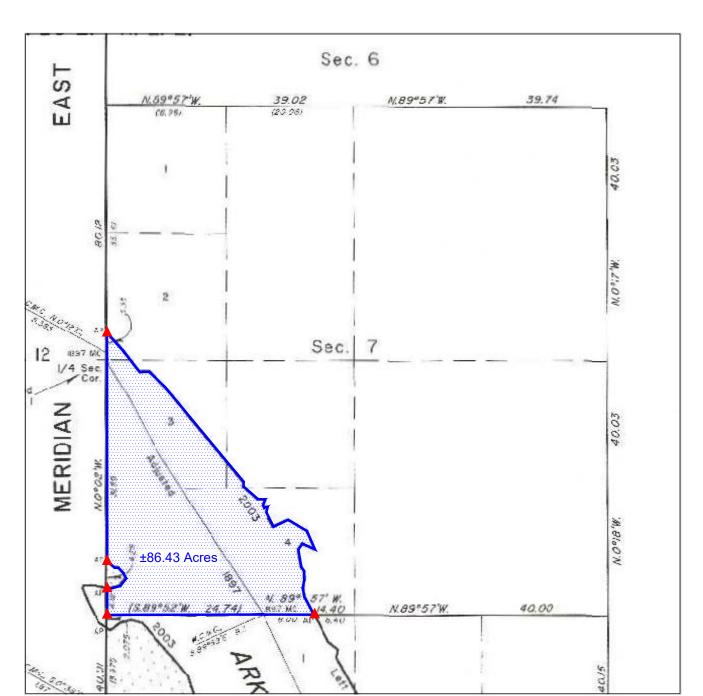
DAVID
G-30-22
PAGE, JR.
1566
OKLAHOMA

~BASIS OF BEARING~

As shown on the official BLM plat, approved September 30, 2011, referenced to the true meridian.

LEGAL DESCRIPTION EXHIBIT

SECTION 7, TOWNSHIP 12 NORTH, RANGE 21 EAST SEQUOYAH AND MUSKOGEE COUNTY, STATE OF OKLAHOMA.



LEGAL DESCRIPTION:

A parcel of land situated in section 7 of township 12 north, range 21 east, Indian Meridian, Sequoyah and Muskogee County, Oklahoma, being the wet bed acres of section 7, and being more particularly described as follows:

BEGINNING at the angle point of section 7 and 18, at the digitized 2003 left bank ordinary high-water mark, upstream along said mark in section 7;

THENCE, upstream along said mark, N. 27°59' W., 207.24 feet;

THENCE, N. 11°03' W., 91.74 feet;

THENCE, N. 10°14' E., 93.72 feet;

THENCE, N. 01°05' W., 85.80 feet;

THENCE, N. 34°18' W., 52.80 feet;

THENCE, N. 09°16' W., 184.80 feet;

THENCE. N. 35°18' E., 73.92 feet:

THENCE, S. 65°45' E., 141.90 feet;

THENCE, N. 23°29' W., 206.58 feet;

THENCE, N. 58°46' W., 226.38 feet;

THENCE, S. 64°48' W., 170.94 feet;

THENCE, N. 26°06' W., 170.94 feet;

THENCE, N. 14°46' E., 57.42 feet;

THENCE, S. 75°35' W., 38.28 feet;

THENCE, N. 26°06' W., 26.40 feet;

THENCE, N. 19°32' E., 67.98 feet;

THENCE, N. 89°33' W., 74.58 feet;

THENCE, N. 48°39' W., 202.62 feet;

THENCE, N. 02°04' E., 46.86 feet;

THENCE, N. 39°40' W., 1270.50 feet;

THENCE, N. 45°30' W., 242.22 feet;

THENCE, S. 88°01' W., 100.32 feet;

THENCE, N. 37°46' W., 277.20 feet;

THENCE, N. 42°01' W., 253.77 feet to the angle point of section 7 of range 21E and section 12 of range 20E, at the digitized 2003 left bank ordinary high-water mark;

LEGAL DESCRIPTION CONTINUED:

THENCE, S. 00°02' E., along the line between sections 7 and 12, 293.70 feet to the Adjusted 1897 Left Bank Record Meanders:

THENCE, continuing along the line between sections 7 and 12, S. 00°02' E., 2084.94 feet to the angle point of sections 7 and 12, at the digitized 2003 right bank ordinary high-water mark;

THENCE, S. 49°13' E., 103.95 feet;

THENCE, S. 89°19' E., 38.28 feet;

THENCE, S. 43°23′ E., 73.92 feet;

THENCE, S. 28°30′ E., 64.68 feet; **THENCE**, S. 38°07′ W., 99.66 feet;

THENCE, S. 74°18' W., 114.84 feet;

71ENGE, 0. 74 10 W., 114.04 1000,

THENCE, N. 79°13' W., 26.40 feet to to the angle point of section 7 of range 21E and section 12 of range 20E, at the digitized 2003 right bank ordinary high-water mark;

THENCE, S. 00°02′ E., along the line between sections 7 and 12, 275.88 feet to the corner of sections 7 and 18 of range 22E and sections 12 and 13 of range 21E;

THENCE, N. 89°52' E., along the line between sections 7 and 18, 1632.84 feet to the Adjusted 1897 Right Bank Record Meanders:

THENCE, S. 89°57' E., continuing along the line between sections 7 and 18, 528.00 feet to the POINT OF BEGINNING, containing ±86.43 acres.

BASIS OF BEARINGS: As shown on the official BLM plat, approved September 30, 2011, referenced to the true meridian.

Meaning and intending to describe the parcel derived from the Official Bureau of Land Management plats and field notes of the Dependent Resurvey and Survey of the Arkansas River Bed approved September 30, 2011. The purpose of this description is to describe the wet bed areas as shown on the plat. This is exclusively for use by the Arkansas Riverbed Authority and the Cherokee Nation of Oklahoma. Accuracy and acreages defined by the original survey documentation.

Note: See Exhibit "A" enlargement of the official Bureau of Land Management Plat attached.

David L. Page, Jr. (6/30/22) LS #1566

SURVEYOR'S SPECIAL NOTE:

1. MEANING AND INTENDING TO DESCRIBE THE PARCEL DERIVED FROM THE OFFICIAL BUREAU OF LAND MANAGEMENT PLATS AND FIELDNOTES OF THE DEPENDENT RESURVEY AND SURVEY OF THE ARKANSAS RIVER BED APPROVED SEPTEMBER 30, 2011. THE PURPOSE OF THIS DESCRIPTION IS TO DESCRIBE THE WET BED AREAS AS SHOWN ON THE PLAT. THIS IS EXCLUSIVELY FOR USE BY THE ARKANSAS RIVERBED AUTHORITY AND THE CHEROKEE NATION OF OKLAHOMA. ACCURACY AND ACREAGES DEFINED BY THE ORIGINAL SURVEY DOCUMENTATION.

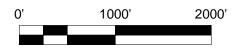
2. THIS IS NOT A BOUNDARY SURVEY AND IS NOT INTENDED TO BE USED AS A BOUNDARY SURVEY. NO FIELD WORK HAS BEEN DONE AND NO MONUMENTS HAVE BEEN VERIFIED.

LEGEND

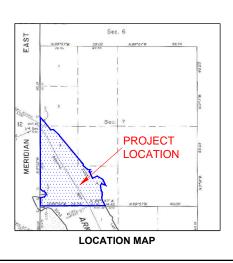
These standard symbols may be found in the drawing.

CALCULATED AREA LIMITS

CALCULATED CORNER










124 SOUTH 8th AVENUE
DURANT, OKLAHOMA 74701
(580) 920-9101 OR (580) 239-0176
FAX (580) 920-9121

DAVID L. PAGE JR. © 2022 PROFESSIONAL LAND SURVEYOR #1566 C.A. # 1991, EXPIRES 6-30-2023

Surveyor's Seal



David L. Page J DAVID L. PAGE, JR. P.L.S. 4566

DATE SIGNED

LOCATION

SECTION 7
TOWNSHIP 12 NORTH, RANGE 21 EAST
SEQUOYAH AND MUSKOGEE COUNTY

GENERAL NOTES

SUBJECT TO EASEMENTS AND/OR RIGHTS-OF-WAY, EITHER RECORDED, OF IMPLIED, THEREOF.

NO UTILITIES OF ANY KIND HAVE BEEN LOCATED EXCEPT THOSE SHOWN ON THE ABOVE PLAT

CONTROLLING CORNERS FOR THIS LEGAL DESCRIPTION ARE AS INDICATED ON THE LOCATION MAP

THIS IS NOT A VALID LEGAL DESCRIPTION WITHOUT THE SURVEYORS ORIGINAL SIGNATURE AND ORIGINAL SEAL

PORTIONS OF THIS PLAT ARE IN COLOR, PHOTO AND ELECTRONIC COPIES OF THIS PLAT MAKE IT INVALID AND MAY ALTER ITS MEANING

THIS EXHIBIT AND LEGAL DESCRIPTION MEETS THE OKLAHOMA MINIMUM STANDARDS FOR THE PRACTICE OF LAND SURVEYING AS ADOPTED BY THE OKLAHOMA STATE BOARD OF LICENSURE FOR PROFESSIONAL ENGINEERS AND LAND SURVEYORS.

NO.	REVISION/ISSUE	DATE
SUDVEY INFORMATION		

SURVEY INFORMATION

FIELD WORK PERFORMED:
DATE OF LAST SITE VISIT:
EXHIBIT COMPLETED:

NONE 6-30-22

NONE

Project Name and Address
ARKANSAS RIVER EXHIBIT

SECTION 7, TOWNSHIP 12 NORTH, RANGE 21 EAST SEQUOYAH AND MUSKOGEE COUNTY, STATE OF OKLAHOMA.

1"=1000'

SHEET NO.

SCALE

1 OF 1

DATE 6-30-22

A parcel of land situated in section 7 of township 12 north, range 21 east, Indian Meridian, Sequoyah and Muskogee County, Oklahoma, being the wet bed acres of section 7, and being more particularly described as follows:

BEGINNING at the angle point of section 7 and 18, at the digitized 2003 left bank ordinary high-water mark, upstream along said mark in section 7:

THENCE, upstream along said mark, N. 27°59' W., 207.24 feet;

THENCE, N. 11°03' W., 91.74 feet;

THENCE, N. 10°14' E., 93.72 feet;

THENCE, N. 01°05' W., 85.80 feet;

THENCE, N. 34°18' W., 52.80 feet;

THENCE, N. 09°16' W., 184.80 feet;

THENCE, N. 35°18' E., 73.92 feet;

THENCE, S. 65°45' E., 141.90 feet;

THENCE, N. 23°29' W., 206.58 feet;

THENCE, N. 58°46' W., 226.38 feet;

THENCE, S. 64°48' W., 170.94 feet;

THENCE, N. 26°06' W., 170.94 feet;

THENCE, N. 14°46' E., 57.42 feet;

THENCE, S. 75°35' W., 38.28 feet;

THENCE, N. 26°06' W., 26.40 feet;

THENCE, N. 19°32' E., 67.98 feet;

THENCE, N. 89°33' W., 74.58 feet;

THENCE, N. 48°39' W., 202.62 feet;

THENCE, N. 02°04' E., 46.86 feet;

THENCE, N. 39°40' W., 1270.50 feet;

THENCE, N. 45°30' W., 242.22 feet;

THENCE, S. 88°01' W., 100.32 feet;

THENCE, N. 37°46' W., 277.20 feet;

THENCE, N. 42°01' W., 253.77 feet to the angle point of section 7 of range 21E and section 12 of range 20E, at the digitized 2003 left bank ordinary high-water mark;

LEGAL DESCRIPTION CONTINUED:

THENCE, S. 00°02' E., along the line between sections 7 and 12, 293.70 feet to the Adjusted 1897 Left Bank Record Meanders;

THENCE, continuing along the line between sections 7 and 12, S. 00°02' E., 2084.94 feet to the angle point of sections 7 and 12, at the digitized 2003 right bank ordinary high-water mark;

THENCE, S. 49°13' E., 103.95 feet;

THENCE, S. 89°19' E., 38.28 feet;

THENCE, S. 43°23' E., 73.92 feet;

THENCE. S. 28°30' E., 64.68 feet:

THENCE, S. 38°07' W., 99.66 feet;

THENCE, S. 74°18' W., 114.84 feet;

THENCE, N. 79°13' W., 26.40 feet to to the angle point of section 7 of range 21E and section 12 of range 20E, at the digitized 2003 right bank ordinary high-water mark;

THENCE, S. 00°02' E., along the line between sections 7 and 12, 275.88 feet to the corner of sections 7 and 18 of range 22E and sections 12 and 13 of range 21E;

THENCE, N. 89°52' E., along the line between sections 7 and 18, 1632.84 feet to the Adjusted 1897 Right Bank Record Meanders;

THENCE, S. 89°57' E., continuing along the line between sections 7 and 18, 528.00 feet to the POINT OF BEGINNING, containing ±86.43 acres.

BASIS OF BEARINGS: As shown on the official BLM plat, approved September 30, 2011, referenced to the true meridian.

Meaning and intending to describe the parcel derived from the Official Bureau of Land Management plats and field notes of the Dependent Resurvey and Survey of the Arkansas River Bed approved September 30, 2011. The purpose of this description is to describe the wet bed areas as shown on the plat. This is exclusively for use by the Arkansas Riverbed Authority and the Cherokee Nation of Oklahoma. Accuracy and acreages defined by the original survey documentation.

Note: See Exhibit "A" enlargement of the official Bureau of Land Management Plat attached.

> David L. Page, Jr. (6/30/22) LS #1566

David L. Page / DAVID L. PAGE, JR. P.L.S. #566

6-30-22 DATE SIGNED

1566

ESSION

DAVID 6-30-22

PAGE, JR