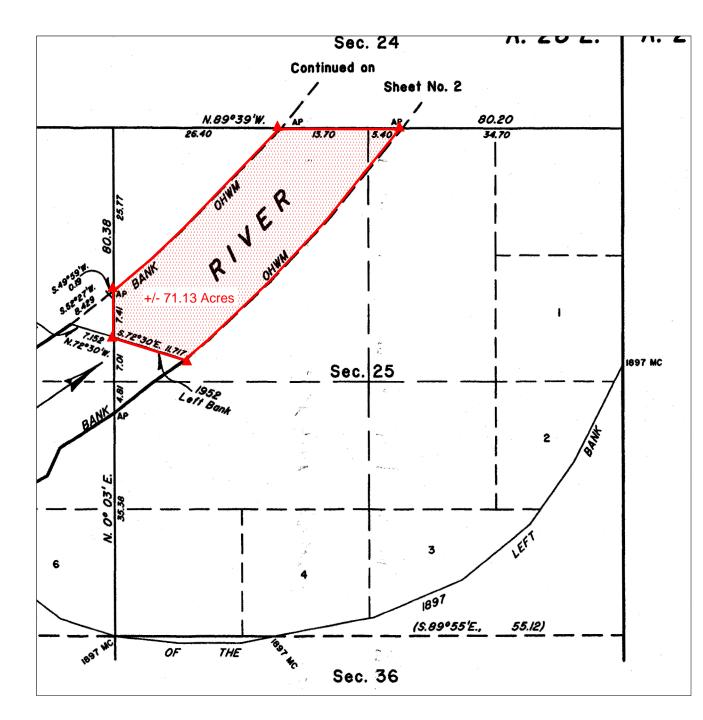
**~BASIS OF BEARING~** As shown on the official BLM plat, approved October 2, 2008, referenced to the true meridian.




SECTION 25, TOWNSHIP 10 NORTH, RANGE 26 EAST LEFLORE AND SEQUOYAH COUNTY, STATE OF OKLAHOMA

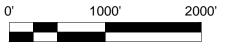


#### SURVEYOR'S SPECIAL NOTE:

1. MEANING AND INTENDING TO DESCRIBE THE PARCEL DERIVED FROM THE OFFICIAL BUREAU OF LAND MANAGEMENT PLATS AND FIELDNOTES OF THE DEPENDENT RESURVEY AND SURVEY OF THE ARKANSAS RIVER BED APPROVED OCTOBER 2, 2008. THE PURPOSE OF THIS DESCRIPTION IS TO DESCRIBE THE NON-CLAIM WET BED AREAS AS SHOWN ON THE PLAT. THIS IS EXCLUSIVELY FOR USE BY THE ARKANSAS RIVERBED AUTHORITY AND THE CHOCTAW, CHICKASAW AND CHEROKEE NATIONS OF OKLAHOMA. ACCURACY AND ACREAGES DEFINED BY THE ORIGINAL SURVEY DOCUMENTATION.

2. THIS IS NOT A BOUNDARY SURVEY AND IS NOT INTENDED TO BE USED AS A BOUNDARY SURVEY. NO FIELD WORK HAS BEEN DONE AND NO MONUMENTS HAVE BEEN VERIFIED.





#### LEGAL DESCRIPTION:

A parcel of land situated in section 25 of township 10 north, range 26 east, Indian Meridian, LeFlore and Sequoyah County, Oklahoma, being the non-claim wet bed acres of section 25, and being more particularly described as follows:

**BEGINNING** at the angle point of sections 24 and 25, at the digitized 2003 left bank ordinary high-water mark, upstream along said mark in section 25;

THENCE, upstream along aforesaid mark, S. 44°12' W., 1460.58 feet;

THENCE, S. 46°47' W., 465.30 feet;

**THENCE,** S. 49°59' W., 504.90 feet to the angle point of sections 25 and 26, at the digitized 2003 left bank ordinary high-water mark;

THENCE, S. 00°03' W., along the line between sections 25 and 26, 489.06 feet to the 1952 left bank;

**THENCE,** S. 72°30' E., along the aforesaid 1952 left bank, 773.32 feet to the digitized 2003 right bank ordinary high-water mark, downstream along said mark in section 25;

THENCE, downstream along aforesaid mark, N. 55°10' E., 18.41 feet;

THENCE, N. 50°22' E., 293.70 feet;

**THENCE,** N. 46°42' E., 900.90 feet;

THENCE, N. 43°15' E., 875.82 feet;

THENCE, N. 38°45' E., 659.34 feet;

THENCE, N. 39°23' E., 564.30 feet to the angle point of sections 24 and 25, at the digitized 2003 right bank ordinary high-water mark:


THENCE, N. 89°39' W., along the line between sections 24 and 25, 1260.60 feet to the **POINT OF BEGINNING**, containing +/-71.13 acres.

BASIS OF BEARINGS: As shown on the official BLM plat, approved October 2, 2008, referenced to the true meridian.

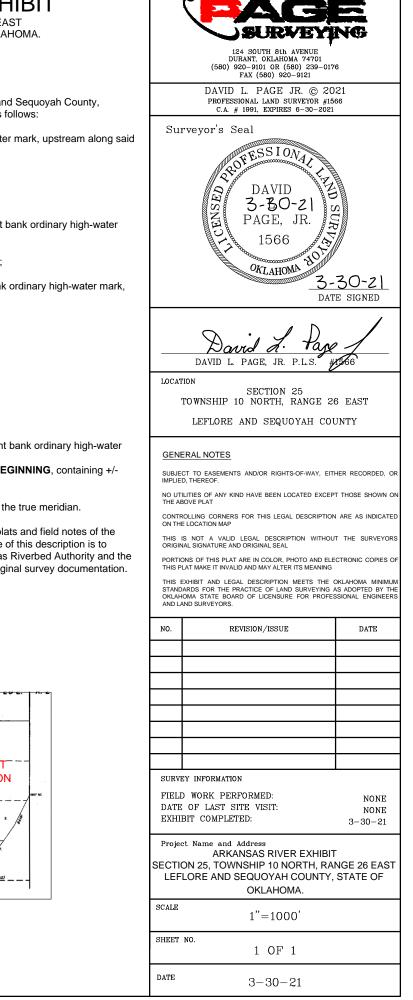
Meaning and intending to describe the parcel derived from the Official Bureau of Land Management plats and field notes of the Dependent Resurvey and Survey of the Arkansas River Bed approved October 2, 2008. The purpose of this description is to describe the non-claim wet bed areas as shown on the plat. This is exclusively for use by the Arkansas Riverbed Authority and the Choctaw, Chickasaw and Cherokee Nations of Oklahoma. Accuracy and acreages defined by the original survey documentation.

Note: See Exhibit "A" enlargement of the official Bureau of Land Management Plat attached.









A parcel of land situated in section 25 of township 10 north, range 26 east, Indian Meridian, LeFlore and Sequoyah County, Oklahoma, being the non-claim wet bed acres of section 25, and being more particularly described as follows:

BEGINNING at the angle point of sections 24 and 25, at the digitized 2003 left bank ordinary high-water mark, upstream along said mark in section 25;

THENCE, upstream along aforesaid mark, S. 44°12' W., 1460.58 feet;

THENCE, S. 46°47' W., 465.30 feet;

THENCE, S. 49°59' W., 504.90 feet to the angle point of sections 25 and 26, at the digitized 2003 left bank ordinary high-water mark;

THENCE, S. 00°03' W., along the line between sections 25 and 26, 489.06 feet to the 1952 left bank;

THENCE, S. 72°30' E., along the aforesaid 1952 left bank, 773.32 feet to the digitized 2003 right bank ordinary high-water mark, downstream along said mark in section 25;

THENCE, downstream along aforesaid mark, N. 55°10' E., 18.41 feet;

THENCE, N. 50°22' E., 293.70 feet;

THENCE, N. 46°42' E., 900.90 feet;

THENCE, N. 43°15' E., 875.82 feet;

THENCE, N. 38°45' E., 659.34 feet;

THENCE, N. 39°23' E., 564.30 feet to the angle point of sections 24 and 25, at the digitized 2003 right bank ordinary high-water mark.

THENCE, N. 89°39' W., along the line between sections 24 and 25, 1260.60 feet to the POINT OF BEGINNING, containing +/-71.13 acres.

BASIS OF BEARINGS: As shown on the official BLM plat, approved October 2, 2008, referenced to the true meridian.

Meaning and intending to describe the parcel derived from the Official Bureau of Land Management plats and field notes of the Dependent Resurvey and Survey of the Arkansas River Bed approved October 2, 2008. The purpose of this description is to describe the non-claim wet bed areas as shown on the plat. This is exclusively for use by the Arkansas Riverbed Authority and the Choctaw, Chickasaw and Cherokee Nations of Oklahoma. Accuracy and acreages defined by the original survey documentation.

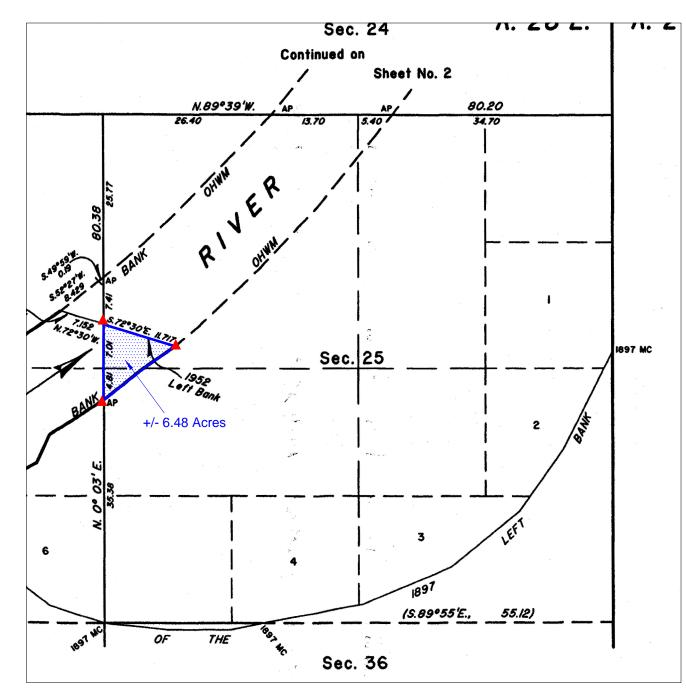
Note: See Exhibit "A" enlargement of the official Bureau of Land Management Plat attached.

David J. Page -DAVID L PAGE, JR. P.L.S. #1566 3-30-2 DATE SIGNED



**~BASIS OF BEARING~** As shown on the official BLM plat, approved October 2, 2008, referenced to the true meridian.

#### LEGAL DESCRIPTION EXHIBIT SECTION 25, TOWNSHIP 10 NORTH, RANGE 26 EAST LEFLORE AND SEQUOYAH COUNTY, STATE OF OKLAHOMA.



#### LEGAL DESCRIPTION:

A parcel of land situated in section 25 of township 10 north, range 26 east, Indian Meridian, LeFlore and Sequoyah County, Oklahoma, being the wet bed acres of section 25, and being more particularly described as follows:

**BEGINNING** at the angle point of sections 25 and 26, at the digitized 2003 right bank ordinary high-water mark, downstream along said mark in section 25;

THENCE, downstream along the aforesaid mark, N.52°04' E., 512.82 feet;

THENCE, N.55°10' E., 406.63 feet to the 1952 left bank at the digitized 2003 right bank ordinary high-water mark;

THENCE, , N.72°30' W., along the aforesaid 1952 left bank, 773.32 feet to to the line between sections 25 and 26 at the 1952 left bank;

THENCE, S. 00°03' W., along the line between sections 25 and 26, 780.12 feet to the POINT OF BEGINNING, containing +/- 6.48 acres.

BASIS OF BEARINGS: As shown on the official BLM plat, approved October 2, 2008, referenced to the true meridian.

Meaning and intending to describe the parcel derived from the Official Bureau of Land Management plats and field notes of the Dependent Resurvey and Survey of the Arkansas River Bed approved October 2, 2008. The purpose of this description is to describe the wet bed areas as shown on the plat. This is exclusively for use by the Arkansas Riverbed Authority and the Choctaw, Chickasaw and Cherokee Nations of Oklahoma. Accuracy and acreages defined by the original survey documentation.

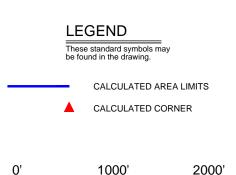
Note: See Exhibit "A" enlargement of the official Bureau of Land Management Plat attached.

David L. Page, Jr. (3/30/21) LS #1566



1. MEANING AND INTENDING TO DESCRIBE THE PARCEL DERIVED FROM THE OFFICIAL BUREAU OF LAND MANAGEMENT PLATS AND FIELDNOTES OF THE DEPENDENT RESURVEY AND SURVEY OF THE ARKANSAS RIVER BED APPROVED OCTOBER 2, 2008. THE PURPOSE OF THIS DESCRIPTION IS TO DESCRIBE THE WET BED AREAS AS SHOWN ON THE PLAT. THIS IS EXCLUSIVELY FOR USE BY THE ARKANSAS RIVERBED AUTHORITY AND THE CHOCTAW, CHICKASAW AND CHEROKEE NATIONS OF OKLAHOMA. ACCURACY AND ACREAGES DEFINED BY THE ORIGINAL SURVEY DOCUMENTATION.


2. THIS IS NOT A BOUNDARY SURVEY AND IS NOT INTENDED TO BE USED AS A BOUNDARY SURVEY. NO FIELD WORK HAS BEEN DONE AND NO MONUMENTS HAVE BEEN VERIFIED.













		E
	SURVEY	NG
	124 SOUTH 8th AVENUE DURANT, OKLAHOMA 74701 (580) 920-9101 OR (580) 239-017 FAX (580) 920-9121	6
	DAVID L. PAGE JR. © 20 PROFESSIONAL LAND SURVEYOR #150 C.A. # 1991, EXPIRES 6-30-2021	
Su	rvevor's Seal	
	ESSION	
	Records and the second and the secon	à
	DAVID	
	75 3-30-21 PAGE, JR. 9	CIE
	1566	
	101 Harrison Allow Allow	y
	ORLAHOMA 3-	<u>30-21</u>
	DAT	E SIGNED
	David J. Page	1
LOCA	<i>L</i>	<b>15</b> 66 <sup>°</sup>
JOCA	SECTION 25 TOWNSHIP 10 NORTH, RANGE 26	3 EAST
	LEFLORE AND SEQUOYAH COU	
	ERAL NOTES CT TO EASEMENTS AND/OR RIGHTS-OF-WAY, EITH	
IMPLIE	ILLITIES OF ANY KIND HAVE BEEN LOCATED EXCEPT	
THE A	ROLLING CORNERS FOR THIS LEGAL DESCRIPTION	
ON TH	E LOCATION MAP	
PORT	NAL SIGNATURE AND ORIGINAL SEAL ONS OF THIS PLAT ARE IN COLOR, PHOTO AND ELE	CTRONIC COPIES OF
THIS STANI	PLAT MAKE IT INVALID AND MAY ALTER ITS MEANING EXHIBIT AND LEGAL DESCRIPTION MEETS THE O DARDS FOR THE PRACTICE OF LAND SURVEYING A	AS ADOPTED BY THE
	HOMA STATE BOARD OF LICENSURE FOR PROFES AND SURVEYORS.	SIONAL ENGINEERS
NO.	<b>REVISION</b> /ISSUE	DATE
	EY INFORMATION	
DATI	D WORK PERFORMED: E OF LAST SITE VISIT: BIT COMPLETED:	NONE NONE 3-30-21
ECT	ct Name and Address ARKANSAS RIVER EXHIBIT ON 25, TOWNSHIP 10 NORTH, RAI CORE AND SEQUOYAH COUNTY, OKLAHOMA.	NGE 26 EAST
CALE	1"=1000'	
HEET	NO. 1 OF 1	
ATE	0 00 04	
-	3-30-21	

A parcel of land situated in section 25 of township 10 north, range 26 east, Indian Meridian, LeFlore and Sequoyah County, Oklahoma, being the wet bed acres of section 25, and being more particularly described as follows:

BEGINNING at the angle point of sections 25 and 26, at the digitized 2003 right bank ordinary high-water mark, downstream along said mark in section 25;

THENCE, downstream along the aforesaid mark, N.52°04' E., 512.82 feet;

THENCE, N.55°10' E., 406.63 feet to the1952 left bank at the digitized 2003 right bank ordinary high-water mark;

THENCE, N.72°30' W., along the aforesaid 1952 left bank, 773.32 feet to to the line between sections 25 and 26 at the 1952 left bank:

THENCE, S. 00°03' W., along the line between sections 25 and 26, 780.12 feet to the POINT OF BEGINNING, containing +/- 6.48 acres.

BASIS OF BEARINGS: As shown on the official BLM plat, approved October 2, 2008, referenced to the true meridian.

Meaning and intending to describe the parcel derived from the Official Bureau of Land Management plats and field notes of the Dependent Resurvey and Survey of the Arkansas River Bed approved October 2, 2008. The purpose of this description is to describe the wet bed areas as shown on the plat. This is exclusively for use by the Arkansas Riverbed Authority and the Choctaw, Chickasaw and Cherokee Nations of Oklahoma. Accuracy and acreages defined by the original survey documentation.

Note: See Exhibit "A" enlargement of the official Bureau of Land Management Plat attached.

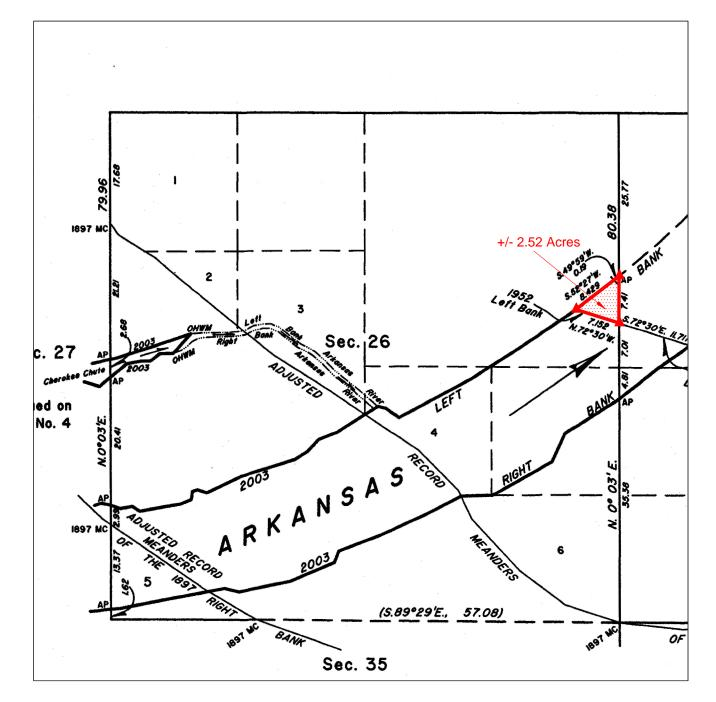
David J. Page -

3-30-21 DATE SIGNED



~BASIS OF BEARING~ As shown on the official BLM plat, approved October 2, 2008, referenced to the true meridian.

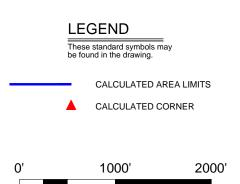
#### LEGAL DESCRIPTION EXHIBIT SECTION 26, TOWNSHIP 10 NORTH, RANGE 26 EAST LEFLORE AND SEQUOYAH COUNTY, STATE OF OKLAHOMA



#### SURVEYOR'S SPECIAL NOTE:

. MEANING AND INTENDING TO DESCRIBE THE PARCEL DERIVED FROM THE OFFICIAL BUREAU OF LAND MANAGEMENT PLATS AND FIELDNOTES OF THE DEPENDENT RESURVEY AND SURVEY OF THE ARKANSAS RIVER BED APPROVED OCTOBER 2, 2008. THE PURPOSE OF THIS DESCRIPTION IS TO DESCRIBE THE NON-CLAIM WET BED AREAS AS SHOWN ON THE PLAT. THIS IS EXCLUSIVELY FOR USE BY THE ARKANSAS RIVERBED AUTHORITY AND THE CHOCTAW, CHICKASAW AND CHEROKEE NATIONS OF OKLAHOMA. ACCURACY AND ACREAGES DEFINED BY THE ORIGINAL SURVEY DOCUMENTATION

2. THIS IS NOT A BOUNDARY SURVEY AND IS NOT INTENDED TO BE USED AS A BOUNDARY SURVEY. NO FIELD WORK HAS BEEN DONE AND NO MONUMENTS HAVE BEEN VERIFIED.



### LEGAL DESCRIPTION:

A parcel of land situated in section 26 of township 10 north, range 26 east, Indian Meridian, LeFlore and Sequoyah County, Oklahoma, being the non-claim wet bed acres of section 26, and being more particularly described as follows:

BEGINNING at the angle point of sections 25 and 26, at the digitized 2003 left bank ordinary high-water mark, upstream along said mark in section 25;

THENCE, upstream along the aforesaid mark, S. 49°59' W., 12.54 feet;

THENCE, S. 52°27' W., 556.314 feet to the1952 left bank at the digitized 2003 left bank ordinary high-water mark;

THENCE, , S. 72°30' E., along the aforesaid 1952 left bank, 472.032 feet to the line between sections 25 and 26 at the 1952 left bank;

THENCE, N. 00°03' E., along the line between sections 25 and 26, 489.06 feet to the POINT OF BEGINNING, containing +/- 2.52 acres.

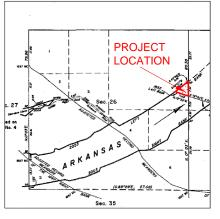
BASIS OF BEARINGS: As shown on the official BLM plat, approved October 2, 2008, referenced to the true meridian.

Meaning and intending to describe the parcel derived from the Official Bureau of Land Management plats and field notes of the Dependent Resurvey and Survey of the Arkansas River Bed approved October 2, 2008. The purpose of this description is to describe the non-claim wet bed areas as shown on the plat. This is exclusively for use by the Arkansas Riverbed Authority and the Choctaw, Chickasaw and Cherokee Nations of Oklahoma. Accuracy and acreages defined by the original survey documentation.

Note: See Exhibit "A" enlargement of the official Bureau of Land Management Plat attached.

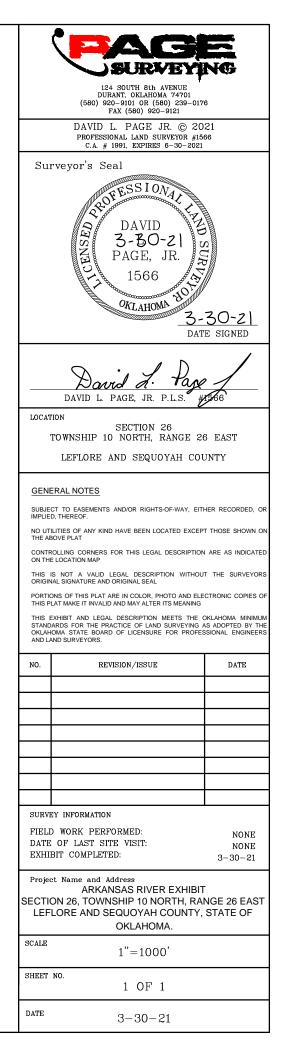
David L. Page, Jr. (3/30/21) LS #1566





LOCATION MAP





A parcel of land situated in section 26 of township 10 north, range 26 east, Indian Meridian, LeFlore and Sequoyah County, Oklahoma, being the non-claim wet bed acres of section 26, and being more particularly described as follows:

BEGINNING at the angle point of sections 25 and 26, at the digitized 2003 left bank ordinary high-water mark, upstream along said mark in section 25;

THENCE, upstream along the aforesaid mark, S. 49°59' W., 12.54 feet;

THENCE, S. 52°27' W., 556.314 feet to the1952 left bank at the digitized 2003 left bank ordinary high-water mark;

THENCE, , S. 72°30' E., along the aforesaid 1952 left bank, 472.032 feet to the line between sections 25 and 26 at the 1952 left bank;

THENCE, N. 00°03' E., along the line between sections 25 and 26, 489.06 feet to the POINT OF BEGINNING, containing +/- 2.52 acres.

BASIS OF BEARINGS: As shown on the official BLM plat, approved October 2, 2008, referenced to the true meridian.

Meaning and intending to describe the parcel derived from the Official Bureau of Land Management plats and field notes of the Dependent Resurvey and Survey of the Arkansas River Bed approved October 2, 2008. The purpose of this description is to describe the non-claim wet bed areas as shown on the plat. This is exclusively for use by the Arkansas Riverbed Authority and the Choctaw, Chickasaw and Cherokee Nations of Oklahoma. Accuracy and acreages defined by the original survey documentation.

Note: See Exhibit "A" enlargement of the official Bureau of Land Management Plat attached.

David J. Page -DAVID L PAGE, JR. P.LS. #150

3-30-21 DATE SIGNED





SECTION 26, TOWNSHIP 10 NORTH, RANGE 26 EAST LEFLORE AND SEQUOYAH COUNTY, STATE OF OKLAHOMA

#### LEGAL DESCRIPTION

A parcel of land situated in section 26 of township 10 north, range 26 east, Indian Meridian, LeFlore and Sequoyah County, Oklahoma, being the wet bed acres of section 26, and being more particularly described as follows

BEGINNING at the angle point of sections 26 and 27, at the digitized 2003 right bank ordinary high-water mark, downstream along said mark in section 26;

THENCE, downstream along aforesaid mark, N. 84°52' E., 99.66 feet;

THENCE, N. 79°13' E., 1093.62 feet; THENCE, S 76°42' E 155 76 feet THENCE, N. 78°43' E., 538.56 feet; THENCE, N. 66°48' E., 502.92 feet THENCE, N. 20°29' E., 128.70 feet; THENCE, N. 68°52' E., 451,44 feet THENCE, N. 65°48' E., 522.06 feet; THENCE, N. 62°39' E., 421.74 feet: THENCE, N. 88°18' E., 329.34 feet; THENCE, N. 60°37' E., 709.50 feet THENCE, N. 24°51' E., 323.40 feet; THENCE, N 57°29' E 669 24 feet: THENCE, N. 52°04' E., 9.24 feet to the angle point of sections 25 and 26 at the digitized 2003 right bank ordinary high-water mark; THENCE, N. 00°03' E., along the line between sections 25 and 26, 780.12 feet to the 1952 left bank; THENCE, N. 72°30' W., along the 1952 left bank, 472.032 feet to the digitized 2003 left bank ordinary high-water mark, upstream along said mark in section 26; THENCE, upstream along aforesaid mark, S. 52°27' W., 50.886 feet;

THENCE, S. 56°29' W., 760.98 feet; THENCE, S. 57°56' W., 270.60 feet: THENCE, S. 57°15' W., 229.68 feet; THENCE, S. 62°06' W., 850.08 feet: THENCE, N. 53°07' W., 165.66 feet; THENCE, N. 76°20' W., 86.46 feet: THENCE, S. 57°43' W., 160.38 feet: THENCE, S. 57°04' W., 340.56 feet; THENCE, S. 68°03' W., 211.20 feet; THENCE, S. 43°35' W., 172.92 feet; THENCE, S. 57°04' W., 153.12 feet; THENCE, S. 72°48' W., 167.64 feet; THENCE, S. 72°48' W., 420.42 feet: THENCE, S. 64°26' W., 393.36 feet; THENCE, N. 72°09' W., 102.96 feet; THENCE, S. 71°31' W., 55.44 feet; THENCE, S. 07°51' W., 85.80 feet: THENCE, S. 67°19' W., 116.82 feet; THENCE, S. 79°50' W., 436.26 feet: THENCE, N. 56°26' W., 90.42 feet;

THENCE, S. 81°12' W., 132.66 feet:

THENCE, N. 69°39' W., 89.76 feet to the angle point of sections 26 and 27 at the digitized 2003 left bank ordinary high-water mark;

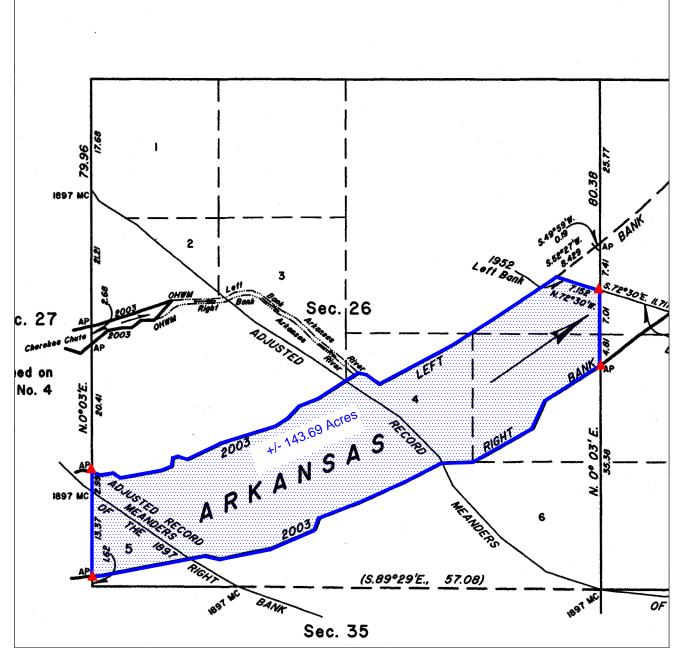
THENCE, S. 00°03' W., along the line between sections 26 and 27, 1079.76 feet to the POINT OF BEGINNING, containing +/- 143.69 acres.

BASIS OF BEARINGS: As shown on the official BLM plat, approved October 8, 2008, referenced to the true meridian.

Meaning and intending to describe the parcel derived from the Official Bureau of Land Management plats and field notes of the Dependent Resurvey and Survey of the Arkansas River Bed approved October 8, 2008. The purpose of this description is to describe the wet bed areas as shown on the plat. This is exclusively for use by the Arkansas Riverbed Authority and the Choctaw, Chickasaw and Cherokee Nations of Oklahoma. Accuracy and acreages defined by the original survey documentation.

Note: See Exhibit "A" enlargement of the official Bureau of Land Management Plat attached.

David L. Page, Jr. (3/30/21) LS #1566



#### SURVEYOR'S SPECIAL NOTE:

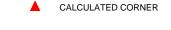
. MEANING AND INTENDING TO DESCRIBE THE PARCEL DERIVED FROM THE OFFICIAL BUREAU OF LAND MANAGEMENT PLATS AND FIELDNOTES OF THE DEPENDENT RESURVEY AND SURVEY OF THE ARKANSAS RIVER BED APPROVED OCTOBER 8, 2008. THE PURPOSE OF THIS DESCRIPTION IS TO DESCRIBE THE WET BED AREAS AS SHOWN ON THE PLAT. THIS IS EXCLUSIVELY FOR USE BY THE ARKANSAS RIVERBED AUTHORITY AND THE CHOCTAW, CHICKASAW AND CHEROKEE NATIONS OF OKLAHOMA. ACCURACY AND ACREAGES DEFINED BY THE ORIGINAL SURVEY DOCUMENTATION


2. THIS IS NOT A BOUNDARY SURVEY AND IS NOT INTENDED TO BE USED AS A BOUNDARY SURVEY. NO FIELD WORK HAS BEEN DONE AND NO MONUMENTS HAVE BEEN VERIFIED.

LEGEND

These standard symbols may be found in the drawing

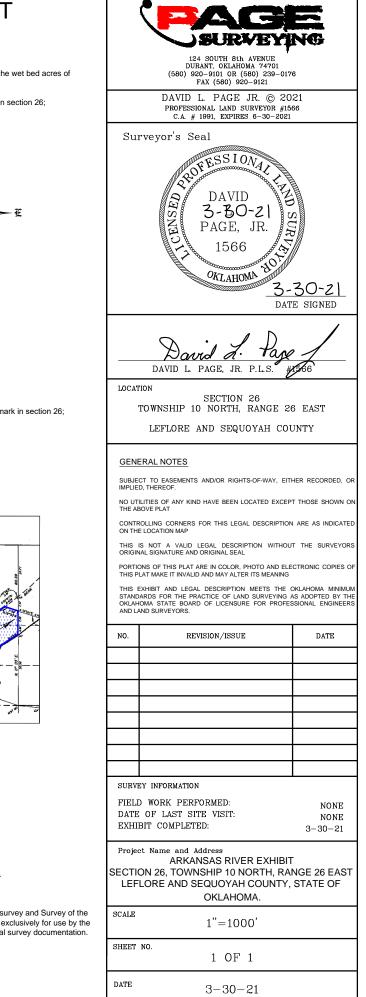








LOCATION MAP





THENCE, N. 79°13' E., 1093.62 feet; THENCE, S. 76°42' E., 155.76 feet;

THENCE, S. 68°03' W., 211.20 feet; THENCE, S. 43°35' W., 172.92 feet;

THENCE, S. 57°04' W., 153.12 feet; THENCE, S. 72°48' W., 167.64 feet;

THENCE, S. 72°48' W., 420.42 feet;

THENCE, S. 64°26' W., 393.36 feet; THENCE, N. 72°09' W., 102.96 feet; THENCE, S. 71°31' W., 55.44 feet;

THENCE, S. 07°51' W., 85,80 feet:

THENCE, S. 67°19' W., 116.82 feet;

THENCE, S. 79°50' W., 436.26 feet; THENCE, N. 56°26' W., 90.42 feet;

THENCE, S. 81°12' W., 132.66 feet;

A parcel of land situated in section 26 of township 10 north, range 26 east, Indian Meridian, LeFlore and Sequoyah County, Oklahoma, being the wet bed acres of section 26, and being more particularly described as follows:

BEGINNING at the angle point of sections 26 and 27, at the digitized 2003 right bank ordinary high-water mark, downstream along said mark in section 26;

THENCE, downstream along aforesaid mark, N. 84°52' E., 99.66 feet;

THENCE, N. 78°43' E., 538.56 feet; THENCE, N. 66°48' E., 502.92 feet; THENCE, N. 20°29' E., 128.70 feet; THENCE, N. 68°52' E., 451.44 feet; THENCE, N. 65°48' E., 522.06 feet; THENCE, N. 62°39' E., 421.74 feet; THENCE, N. 88°18' E., 329.34 feet; THENCE. N. 60°37' E., 709.50 feet: THENCE, N. 24°51' E., 323.40 feet; THENCE, N. 57°29' E., 669.24 feet; THENCE, N. 52°04' E., 9.24 feet to the angle point of sections 25 and 26 at the digitized 2003 right bank ordinary high-water mark; THENCE, N. 00°03' E., along the line between sections 25 and 26, 780.12 feet to the 1952 left bank; THENCE, N. 72°30' W., along the 1952 left bank, 472.032 feet to the digitized 2003 left bank ordinary high-water mark, upstream along said mark in section 26; THENCE, upstream along aforesaid mark, S. 52°27' W., 50.886 feet; THENCE, S. 56°29' W., 760.98 feet; THENCE, S. 57°56' W., 270.60 feet; THENCE, S. 57°15' W., 229.68 feet; THENCE, S. 62°06' W., 850.08 feet; THENCE, N. 53°07' W., 165.66 feet; THENCE, N. 76°20' W., 86.46 feet: THENCE, S. 57°43' W., 160.38 feet; THENCE, S. 57°04' W., 340.56 feet;

David J. Page / DAVID L PAGE, JR. P.L.S. #2566

DATE SIGNED

ESSIONAL

NSED DAVID 3-30-2 PAGE, JR 1566 OKLAHOMA

THENCE, N. 69°39' W., 89.76 feet to the angle point of sections 26 and 27 at the digitized 2003 left bank ordinary high-water mark;

THENCE, S. 00°03' W., along the line between sections 26 and 27, 1079.76 feet to the POINT OF BEGINNING, containing +/- 143.69 acres.

BASIS OF BEARINGS: As shown on the official BLM plat, approved October 8, 2008, referenced to the true meridian.

Meaning and intending to describe the parcel derived from the Official Bureau of Land Management plats and field notes of the Dependent Resurvey and Survey of the Arkansas River Bed approved October 8, 2008. The purpose of this description is to describe the wet bed areas as shown on the plat. This is exclusively for use by the Arkansas Riverbed Authority and the Choctaw, Chickasaw and Cherokee Nations of Oklahoma. Accuracy and acreages defined by the original survey documentation.

Note: See Exhibit "A" enlargement of the official Bureau of Land Management Plat attached.

**~BASIS OF BEARING~** As shown on the official BLM plat, approved October 8, 2008, referenced to the true meridian.

### LEGAL DESCRIPTION EXHIBIT

SECTION 26, TOWNSHIP 10 NORTH, RANGE 26 EAST SEQUOYAH COUNTY, STATE OF OKLAHOMA.



A parcel of land situated in section 26 of township 10 north, range 26 east, Indian Meridian, Sequoyah County, Oklahoma, being the wet bed acres of the Cherokee Chute in section 26, and being more particularly described as follows:

**BEGINNING** at the angle point of sections 26 and 27, at the digitized 2003 left bank ordinary high-water mark of the Cherokee Chute, downstream along said mark in section 26;

THENCE, downstream along aforesaid mark, N. 78°20' E., 58.74 feet;

THENCE, N. 72°37' E., 351.12 feet;

THENCE, N. 71°40' E., 457.38 feet;

**THENCE**, S. 42°16' W., across the Cherokee Chute, 273.24 feet to digitized 2003 right bank ordinary high-water mark of the Cherokee Chute, upstream along said mark in section 26;

THENCE, upstream along aforesaid mark, S. 89°07' W., 137.28 feet;

THENCE, S. 52°15' W., 124.74 feet;

THENCE, S. 89°07' W., 99.66 feet;

THENCE, S. 79°39' W., 151.80 feet;

**THENCE**, S. 51°04' W., 203.28 feet to the angle point of sections 26 and 27 at the digitized 2003 right bank ordinary high-water mark of the Cherokee Chute;

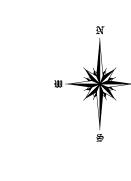
THENCE, N. 00°03' E., along the line between sections 26 and 27, 176.88 feet to the **POINT OF BEGINNING**, containing +/-2.07 acres.

BASIS OF BEARINGS: As shown on the official BLM plat, approved October 8, 2008, referenced to the true meridian.

Meaning and intending to describe the parcel derived from the Official Bureau of Land Management plats and field notes of the Dependent Resurvey and Survey of the Arkansas River Bed approved October 8, 2008. The purpose of this description is to describe the wet bed areas of the Cherokee Chute as shown on the plat. This is exclusively for use by the Arkansas Riverbed Authority and the Choctaw, Chickasaw and Cherokee Nations of Oklahoma. Accuracy and acreages defined by the original survey documentation.

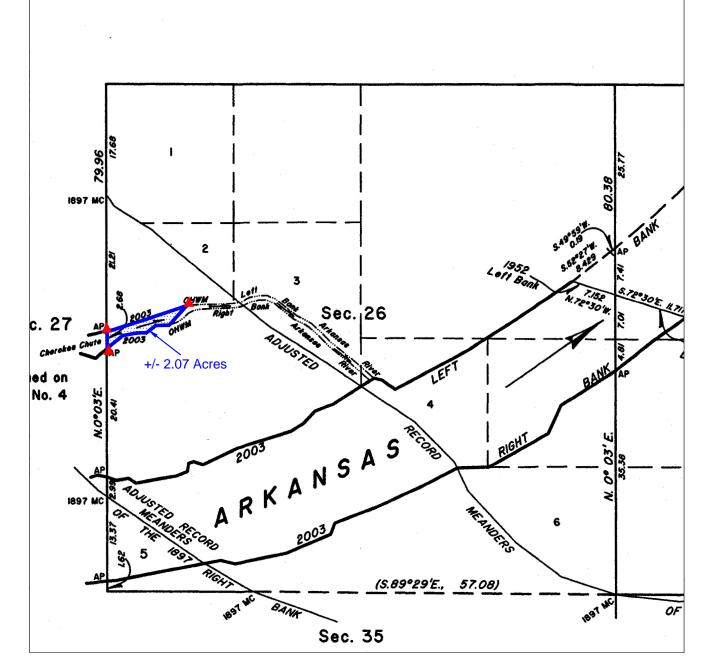
Note: See Exhibit "A" enlargement of the official Bureau of Land Management Plat attached.

David L. Page, Jr. (3/30/21) LS #1566






LOCATION MAP



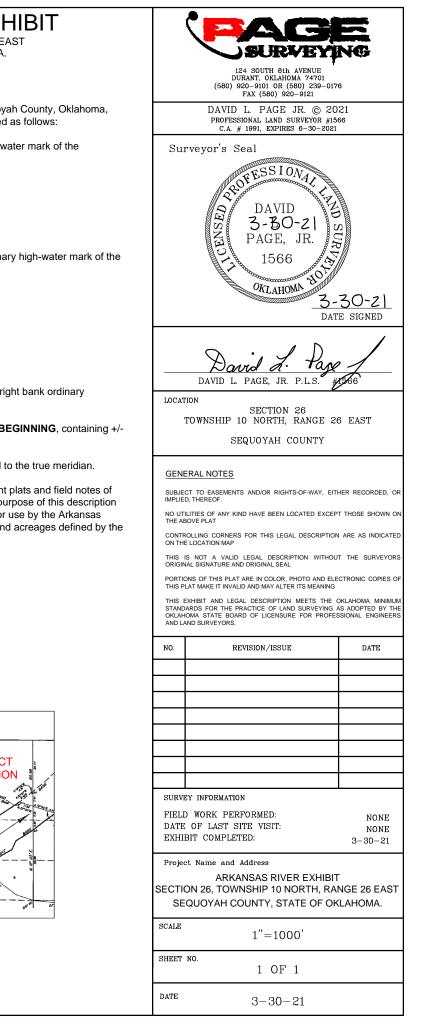
#### SURVEYOR'S SPECIAL NOTE:

1. MEANING AND INTENDING TO DESCRIBE THE PARCEL DERIVED FROM THE OFFICIAL BUREAU OF LAND MANAGEMENT PLATS AND FIELDNOTES OF THE DEPENDENT RESURVEY AND SURVEY OF THE ARKANSAS RIVER BED APPROVED OCTOBER 8, 2008. THE PURPOSE OF THIS DESCRIPTION IS TO DESCRIBE THE WET BED AREAS AS SHOWN ON THE PLAT. THIS IS EXCLUSIVELY FOR USE BY THE ARKANSAS RIVERBED AUTHORITY AND THE CHOCTAW, CHICKASAW AND CHEROKEE NATIONS OF OKLAHOMA. ACCURACY AND ACREAGES DEFINED BY THE ORIGINAL SURVEY DOCUMENTATION.

2. THIS IS NOT A BOUNDARY SURVEY AND IS NOT INTENDED TO BE USED AS A BOUNDARY SURVEY. NO FIELD WORK HAS BEEN DONE AND NO MONUMENTS HAVE BEEN VERIFIED.







A parcel of land situated in section 26 of township 10 north, range 26 east, Indian Meridian, Sequoyah County, Oklahoma, being the wet bed acres of the Cherokee Chute in section 26, and being more particularly described as follows:

BEGINNING at the angle point of sections 26 and 27, at the digitized 2003 left bank ordinary high-water mark of the Cherokee Chute, downstream along said mark in section 26;

THENCE, downstream along aforesaid mark, N. 78°20' E., 58.74 feet;

THENCE, N. 72°37' E., 351.12 feet;

THENCE, N. 71°40' E., 457.38 feet;

THENCE, S. 42°16' W., across the Cherokee Chute, 273.24 feet to digitized 2003 right bank ordinary high-water mark of the Cherokee Chute, upstream along said mark in section 26;

THENCE, upstream along aforesaid mark, S. 89°07' W., 137.28 feet;

THENCE, S. 52°15' W., 124.74 feet;

THENCE, S. 89°07' W., 99.66 feet;

THENCE, S. 79°39' W., 151.80 feet;

THENCE, S. 51°04' W., 203.28 feet to the angle point of sections 26 and 27 at the digitized 2003 right bank ordinary high-water mark of the Cherokee Chute;

THENCE, N. 00°03' E., along the line between sections 26 and 27, 176.88 feet to the POINT OF BEGINNING, containing +/-2.07 acres.

BASIS OF BEARINGS: As shown on the official BLM plat, approved October 8, 2008, referenced to the true meridian.

Meaning and intending to describe the parcel derived from the Official Bureau of Land Management plats and field notes of the Dependent Resurvey and Survey of the Arkansas River Bed approved October 8, 2008. The purpose of this description is to describe the wet bed areas of the Cherokee Chute as shown on the plat. This is exclusively for use by the Arkansas Riverbed Authority and the Choctaw, Chickasaw and Cherokee Nations of Oklahoma. Accuracy and acreages defined by the original survey documentation.

Note: See Exhibit "A" enlargement of the official Bureau of Land Management Plat attached.

David J. Page -3-30-21





~BASIS OF BEARING~ As shown on the official BLM plat, approved October 2, 2008, referenced to the true meridian.

SUPPLEMENTAL PLAT

### LEGAL DESCRIPTION EXHIBIT

SECTION 22. TOWNSHIP 10 NORTH. RANGE 26 EAST SEQUOYAH COUNTY, STATE OF OKLAHOMA.

A parcel of land situated in section 22 of township 10 north, range 26 east, Indian Meridian, Sequoyah County, Oklahoma, being the wet bed acres of the Cherokee Chute in section 22, and being more particularly described as follows:

BEGINNING at the angle point of sections 22 and 27, at the digitized 2003 right bank ordinary high-water mark of the Cherokee Chute, upstream along said mark in section 22;

THENCE, upstream along aforesaid mark, N.16°55' W., 560.34 feet;

THENCE, N. 16°55' W., 560.34 feet;

LEGAL DESCRIPTION:

THENCE, N. 06°03' W., 305.58 feet;

THENCE, N. 08°50' E., 48.18 feet;

THENCE, N. 08°50' E., 106.92 feet; THENCE, N. 21°45' E., 387.42 feet:

THENCE, N. 36°45' E., 149.86 feet;

THENCE, N. 22°52' E., 813.78 feet;

THENCE, N. 10°02' E., 314.82 feet;

THENCE, N. 04°45' W., 496.32 feet;

THENCE, N. 20°06' W., 883.74 feet;

THENCE, N. 30°51' W., 813.12 feet;

THENCE, N. 45°43' W., 231.66 feet to the angle point between sections 21 and 22, at the digitized 2003 right bank ordinary high-water mark of the Cherokee Chute;

THENCE, N. 00°44' W., along the line between sections 21 and 22, 356.40 feet to the digitized 2003 left bank ordinary high-water mark, downstream along said mark of the Cherokee Chute;

THENCE, downstream along aforesaid mark, S. 45°52' E., 634.92 feet;

THENCE, S. 31°08' E., 854.70 feet;
THENCE, S. 20°03' E., 726.00 feet;
THENCE, S. 06°29' E., 578.82 feet;
THENCE, S. 09°35' W., 397.32 feet;
THENCE, S. 18°34' W., 825.00 feet;
THENCE, S. 28°53' W., 328.02 feet;
THENCE, S. 04°54' W., 344.52 feet;
THENCE, S. 34°07' W., 71.28 feet;
THENCE, S. 02°26' W., 187.44 feet;
THENCE, S. 00°52' E., 182.16 feet;



THENCE, S. 19°00' E., 436.26 feet to the angle point between sections 22 and 27, at the digitized 2003 left bank ordinary high-water mark of the Cherokee Chute:

THENCE, N. 89°05' W., along line between sections 22 and 27, 290.4 feet to the POINT OF BEGINNING, containing +/- 35.20 acres.

BASIS OF BEARINGS: As shown on the official BLM plat, approved October 2, 2008, referenced to the true meridian.

Meaning and intending to describe the parcel derived from the Official Bureau of Land Management plats and field notes of the Dependent Resurvey and Survey of the Arkansas River Bed approved October 2, 2008. The purpose of this description is to describe the wet bed areas of the Cherokee Chute as shown on the plat. This is exclusively for use by the Arkansas Riverbed Authority and the Choctaw, Chickasaw and Cherokee Nations of Oklahoma. Accuracy and acreages defined by the original survey documentation.

Note: See Exhibit "A" enlargement of the official Bureau of Land Management Plat attached.


David L. Page, Jr. (3/30/21) LS #1566


6 C +/- 35.20 Acres -35 9 inued on 14 t No. 6 00 0 ·····  $\mathbf{x}$ 0 200 Ø . 7. Sec. 22 21 1897 M ID US IEI 3 5 1897 CORD MEANDERS OUTH BANK 1897MC /a č (N.89° 05'W.) (48.70) N.89°51'W. 30.18 5 6.62 4.40 37.64

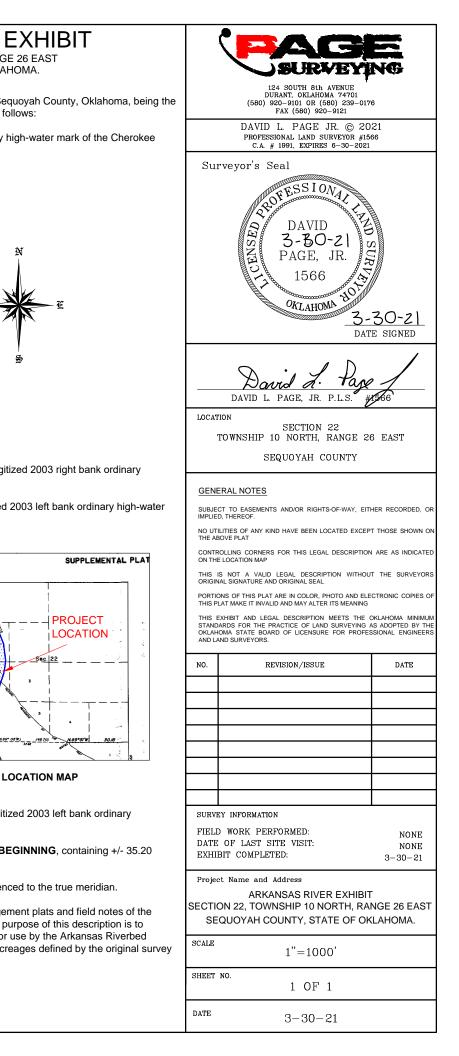
#### SURVEYOR'S SPECIAL NOTE:

. MEANING AND INTENDING TO DESCRIBE THE PARCEL DERIVED FROM THE OFFICIAL BUREAU OF LAND MANAGEMENT PLATS AND FIELDNOTES OF THE DEPENDENT RESURVEY AND SURVEY OF THE ARKANSAS RIVER BED APPROVED OCTOBER 2, 2008 THE PURPOSE OF THIS DESCRIPTION IS TO DESCRIBE THE WET BED AREAS AS SHOWN ON THE PLAT. THIS IS EXCLUSIVELY FOR USE BY THE ARKANSAS RIVERBED AUTHORITY AND THE CHOCTAW, CHICKASAW AND CHEROKEE NATIONS OF OKLAHOMA. ACCURACY AND ACREAGES DEFINED BY THE ORIGINAL SURVEY DOCUMENTATION

2. THIS IS NOT A BOUNDARY SURVEY AND IS NOT INTENDED TO BE USED AS A BOUNDARY SURVEY. NO FIELD WORK HAS BEEN DONE AND NO MONUMENTS HAVE BEEN VERIFIED.







A parcel of land situated in section 22 of township 10 north, range 26 east, Indian Meridian, Sequoyah County, Oklahoma, being the wet bed acres of the Cherokee Chute in section 22, and being more particularly described as follows:

**BEGINNING** at the angle point of sections 22 and 27, at the digitized 2003 right bank ordinary high-water mark of the Cherokee Chute, upstream along said mark in section 22;

THENCE, upstream along aforesaid mark, N.16°55' W., 560.34 feet;

THENCE, N. 16°55' W., 560.34 feet;

THENCE, N. 06°03' W., 305.58 feet;

THENCE, N. 08°50' E., 48.18 feet;

THENCE, N. 08°50' E., 106.92 feet;

- THENCE, N. 21°45' E., 387.42 feet;
- THENCE, N. 36°45' E., 149.86 feet;
- THENCE, N. 22°52' E., 813.78 feet;

THENCE, N. 10°02' E., 314.82 feet;

THENCE, N. 04°45' W., 496.32 feet;

THENCE, N. 20°06' W., 883.74 feet;

THENCE, N. 30°51' W., 813.12 feet;

**THENCE,** N. 45°43' W., 231.66 feet to the angle point between sections 21 and 22, at the digitized 2003 right bank ordinary high-water mark of the Cherokee Chute;

**THENCE**, N. 00°44' W., along the line between sections 21 and 22, 356.40 feet to the digitized 2003 left bank ordinary high-water mark, downstream along said mark of the Cherokee Chute;

THENCE, downstream along aforesaid mark, S. 45°52' E., 634.92 feet;

THENCE, S. 31°08' E., 854.70 feet;

THENCE, S. 20°03' E., 726.00 feet;

THENCE, S. 06°29' E., 578.82 feet;

THENCE, S. 09°35' W., 397.32 feet;

THENCE, S. 18°34' W., 825.00 feet;

THENCE, S. 28°53' W., 328.02 feet;

THENCE, S. 04°54' W., 344.52 feet;

THENCE, S. 34°07' W., 71.28 feet;

THENCE, S. 02°26' W., 187.44 feet;

THENCE, S. 00°52' E., 182.16 feet;

David J. Page 3-30-21 DAVID L PAGE, JR. P.L.S. #566 DATE SIGNED



**THENCE,** S. 19°00' E., 436.26 feet to the angle point between sections 22 and 27, at the digitized 2003 left bank ordinary high-water mark of the Cherokee Chute;

THENCE, N. 89°05' W., along line between sections 22 and 27, 290.4 feet to the **POINT OF BEGINNING**, containing +/- 35.20 acres.

BASIS OF BEARINGS: As shown on the official BLM plat, approved October 2, 2008, referenced to the true meridian.

Meaning and intending to describe the parcel derived from the Official Bureau of Land Management plats and field notes of the Dependent Resurvey and Survey of the Arkansas River Bed approved October 2, 2008. The purpose of this description is to describe the wet bed areas of the Cherokee Chute as shown on the plat. This is exclusively for use by the Arkansas Riverbed Authority and the Choctaw, Chickasaw and Cherokee Nations of Oklahoma. Accuracy and acreages defined by the original survey documentation.

Note: See Exhibit "A" enlargement of the official Bureau of Land Management Plat attached.

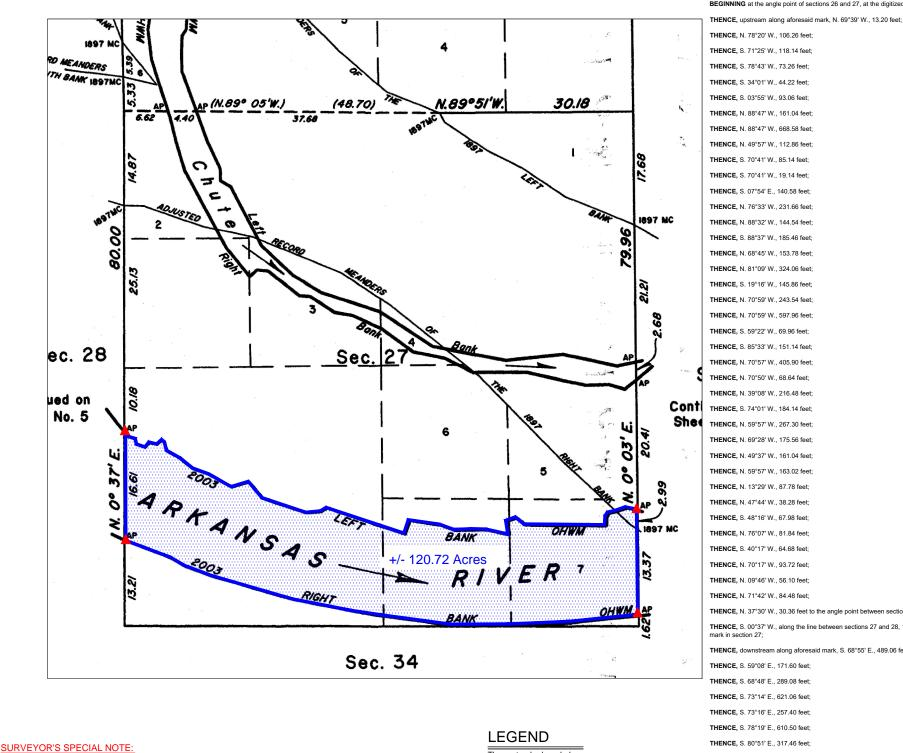
#### ~BASIS OF BEARING~ As shown on the official BLM plat, approved

LEGAL DESCRIPTION

LEFLORE AND SEQUOYAH COUNTY, STATE OF OKLAHOMA


A parcel of land situated in section 27 of township 10 north, range 26 east, Indian Meridian, LeFlore and Sequoyah County, Oklahoma, being the wet bed acres of section 27, and being more particularly described as follows

BEGINNING at the angle point of sections 26 and 27, at the digitized 2003 left bank ordinary high-water mark, upstream along said mark in section 27;



THENCE, N. 88°47' W., 161.04 feet THENCE, N. 88°47' W., 668,58 feet THENCE, N. 49°57' W., 112.86 feet; THENCE, S. 70°41' W., 85,14 feet; THENCE, S. 70°41' W., 19.14 feet THENCE, S. 07°54' E., 140.58 feet; THENCE, N. 76°33' W., 231.66 feet THENCE, N. 88°32' W., 144.54 feet THENCE, S. 88°37' W., 185.46 feet: THENCE, N. 68°45' W., 153.78 feet; THENCE, N. 81°09' W., 324.06 feet; THENCE, S. 19°16' W., 145.86 feet; THENCE, N. 70°59' W., 243,54 feet THENCE, N. 70°59' W. 597.96 feet THENCE, S. 59°22' W., 69.96 feet THENCE, S. 85°33' W., 151,14 feet: THENCE, N. 70°57' W., 405.90 feet; THENCE, N. 70°50' W., 68.64 feet; THENCE, N. 39°08' W., 216.48 feet THENCE, S. 74°01' W., 184.14 feet; THENCE, N. 59°57' W. 267.30 feet THENCE, N. 69°28' W., 175.56 feet; THENCE, N. 49°37' W., 161.04 feet: THENCE, N. 59°57' W., 163.02 feet THENCE, N. 13°29' W., 87.78 feet; THENCE, N. 47°44' W., 38.28 feet; THENCE, S. 48°16' W., 67.98 feet THENCE, N. 76°07' W., 81.84 feet; THENCE, S. 40°17' W., 64.68 feet; THENCE, N. 70°17' W., 93.72 feet: THENCE, N. 09°46' W., 56.10 feet THENCE, N. 71°42' W., 84.48 feet; THENCE, N. 37°30' W., 30.36 feet to the angle point between sections 27 and 28, at the digitized 2003 left bank ordinary high-water mark. THENCE, S. 00°37' W., along the line between sections 27 and 28, 1096.26 feet to the angle point between sections 27 and 28, at the digitized 2003 right bank ordinary high-water mark, downstream along said mark in section 27 THENCE, downstream along aforesaid mark, S. 68°55' E., 489.06 feet; THENCE, S. 59°08' E., 171.60 feet: THENCE, S. 68°48' F., 289.08 feet THENCE, S. 73°14' E., 621.06 feet; THENCE, S. 73°16' E., 257.40 feet; THENCE, S. 78°19' E., 610.50 feet; THENCE, S. 80°51' E., 317.46 feet; THENCE, S. 81°39' E., 714.12 feet; THENCE, S. 89°40' E., 599.28 feet; THENCE, N. 88°09' E., 611,16 feet THENCE, N. 84°52' E., 698.94 feet THENCE, N. 84°52' E., 11.22 feet to the angle point between sections 26 and 27, at the digitized 2003 right bank ordinary high-water mark; THENCE, N. 00°03' E., along the line between sections 26 and 27, 1079.76 feet to the POINT OF BEGINNING, containing +/- 120.72 acres BASIS OF BEARINGS: As shown on the official BLM plat, approved October 2, 2008, referenced to the true meridian. Meaning and intending to describe the parcel derived from the Official Bureau of Land Management plats and field notes of the Dependent Resurvey and Survey of the Arkansas River Bed approved October 2, 2008. The purpose of this description is to describe the wet bed areas as shown on the plat. This is exclusively for use by the Arkansas Riverbed Authority and the Choctaw, Chickasaw and Cherokee Nations of Oklahoma. Accuracy and acreages defined by the original survey documentation. Note: See Exhibit "A" enlargement of the official Bureau of Land Management Plat attached

David L. Page, Jr. (3/30/21) LS #1566




LOCATION MAP

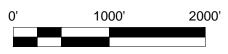
. MEANING AND INTENDING TO DESCRIBE THE PARCEL DERIVED FROM THE OFFICIAL BUREAU OF LAND MANAGEMENT PLATS AND FIELDNOTES OF THE DEPENDENT RESURVEY AND SURVEY OF THE ARKANSAS RIVER BED APPROVED OCTOBER 2, 2008. THE PURPOSE OF THIS DESCRIPTION IS TO DESCRIBE THE WET BED AREAS AS SHOWN ON THE PLAT. THIS IS EXCLUSIVELY FOR USE BY THE ARKANSAS RIVERBED AUTHORITY AND THE CHOCTAW, CHICKASAW AND CHEROKEE NATIONS OF OKLAHOMA. ACCURACY AND ACREAGES DEFINED BY THE ORIGINAL SURVEY DOCUMENTATION

2. THIS IS NOT A BOUNDARY SURVEY AND IS NOT INTENDED TO BE USED AS A BOUNDARY SURVEY. NO FIELD WORK HAS BEEN DONE AND NO MONUMENTS HAVE BEEN VERIFIED.





- CALCULATED AREA LIMITS
- CALCULATED CORNER



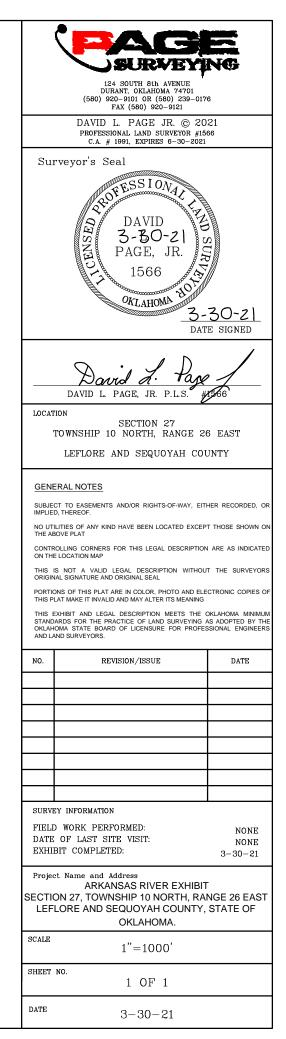
# October 2, 2008, referenced to the true meridian.

SECTION 27, TOWNSHIP 10 NORTH, RANGE 26 EAST

# LEGAL DESCRIPTION EXHIBIT







A parcel of land situated in section 27 of township 10 north, range 26 east, Indian Meridian, LeFlore and Sequoyah County, Oklahoma, being the wet bed acres of section 27, and being more particularly described as follows:

BEGINNING at the angle point of sections 26 and 27, at the digitized 2003 left bank ordinary high-water mark, upstream along said mark in section 27;

THENCE, upstream along aforesaid mark, N. 69°39' W., 13.20 feet;

THENCE, N. 78°20' W., 106.26 feet; THENCE, S. 71°25' W., 118.14 feet; THENCE, S. 78°43' W., 73.26 feet; THENCE, S. 34°01' W., 44.22 feet: THENCE, S. 03°55' W., 93.06 feet; THENCE, N. 88°47' W., 161.04 feet: THENCE, N. 88°47' W., 668.58 feet; THENCE, N. 49°57' W., 112.86 feet; THENCE, S. 70°41' W., 85.14 feet; THENCE, S. 70°41' W., 19.14 feet; THENCE, S. 07°54' E., 140.58 feet; THENCE, N. 76°33' W., 231.66 feet; THENCE, N. 88°32' W., 144,54 feet: THENCE, S. 88°37' W., 185.46 feet; THENCE, N. 68°45' W., 153.78 feet; THENCE, N. 81°09' W., 324.06 feet; THENCE, S. 19°16' W., 145.86 feet; THENCE, N. 70°59' W., 243.54 feet; THENCE, N. 70°59' W., 597.96 feet; THENCE, S. 59°22' W., 69.96 feet: THENCE, S. 85°33' W., 151.14 feet; THENCE, N. 70°57' W., 405.90 feet; THENCE N 70°50' W 68 64 feet THENCE, N. 39°08' W., 216.48 feet; THENCE, S. 74°01' W., 184.14 feet; THENCE, N. 59°57' W., 267.30 feet; THENCE, N. 69°28' W., 175.56 feet: THENCE, N. 49°37' W., 161.04 feet: THENCE, N. 59°57' W., 163.02 feet; THENCE, N. 13°29' W., 87,78 feet: THENCE, N. 47°44' W., 38.28 feet; THENCE, S. 48°16' W., 67,98 feet: THENCE, N. 76°07' W., 81.84 feet; THENCE, S. 40°17' W., 64.68 feet; THENCE, N. 70°17' W., 93.72 feet: THENCE, N. 09°46' W., 56.10 feet;

THENCE, N. 71°42' W., 84.48 feet;

THENCE, N. 37°30' W., 30.36 feet to the angle point between sections 27 and 28, at the digitized 2003 left bank ordinary high-water mark;

THENCE, S. 00°37' W., along the line between sections 27 and 28, 1096.26 feet to the angle point between sections 27 and 28, at the digitized 2003 right bank ordinary high-water mark, downstream along said mark in section 27:

THENCE, downstream along aforesaid mark, S. 68°55' E., 489.06 feet;

 THENCE, S. 59'08' E., 171.60 feet;

 THENCE, S. 68'48' E., 289.08 feet;

 THENCE, S. 73'14' E., 621.06 feet;

 THENCE, S. 73'16' E., 257.40 feet;

 THENCE, S. 73'16' E., 257.40 feet;

 THENCE, S. 78'19' E., 610.50 feet;

 THENCE, S. 80'51' E., 317.46 feet;

 THENCE, S. 81''39' E., 714.12 feet;

 THENCE, S. 89''40' E., 599.28 feet;

 THENCE, N. 88''99' E., 611.16 feet;

 THENCE, N. 84''52' E., 698.94 feet;

THENCE, N. 84°52' E., 11.22 feet to the angle point between sections 26 and 27, at the digitized 2003 right bank ordinary high-water mark;

THENCE, N. 00°03' E., along the line between sections 26 and 27, 1079.76 feet to the POINT OF BEGINNING, containing +/- 120.72 acres.

BASIS OF BEARINGS: As shown on the official BLM plat, approved October 2, 2008, referenced to the true meridian.

Meaning and intending to describe the parcel derived from the Official Bureau of Land Management plats and field notes of the Dependent Resurvey and Survey of the Arkansas River Bed approved October 2, 2008. The purpose of this description is to describe the wet bed areas as shown on the plat. This is exclusively for use by the Arkansas Riverbed Authority and the Choctaw, Chickasaw and Cherokee Nations of Oklahoma. Accuracy and acreages defined by the original survey documentation.

Note: See Exhibit "A" enlargement of the official Bureau of Land Management Plat attached.

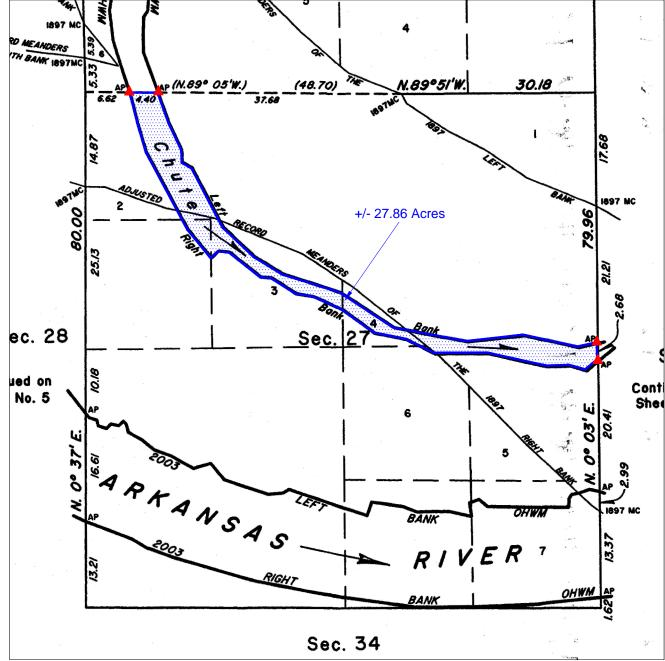


PAGE, JR

1566

OKLAHOMA

#### ~BASIS OF BEARING~ As shown on the official BLM plat, approved October 2, 2008, referenced to the true meridian.

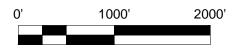


#### SURVEYOR'S SPECIAL NOTE:

. MEANING AND INTENDING TO DESCRIBE THE PARCEL DERIVED FROM THE OFFICIAL BUREAU OF LAND MANAGEMENT PLATS AND FIELDNOTES OF THE DEPENDENT RESURVEY AND SURVEY OF THE ARKANSAS RIVER BED APPROVED OCTOER 8, 2008. THE PURPOSE OF THIS DESCRIPTION IS TO DESCRIBE THE WET BED AREAS AS SHOWN ON THE PLAT. THIS IS EXCLUSIVELY FOR USE BY THE ARKANSAS RIVERBED AUTHORITY AND THE CHOCTAW, CHICKASAW AND CHEROKEE NATIONS OF OKLAHOMA. ACCURACY AND ACREAGES DEFINED BY THE ORIGINAL SURVEY DOCUMENTATION

2. THIS IS NOT A BOUNDARY SURVEY AND IS NOT INTENDED TO BE USED AS A BOUNDARY SURVEY. NO FIELD WORK HAS BEEN DONE AND NO MONUMENTS HAVE BEEN VERIFIED.

These standard symbols may be found in the drawing



### LEGAL DESCRIPTION EXHIBIT

SECTION 27, TOWNSHIP 10 NORTH, RANGE 26 EAST SEQUOYAH COUNTY, STATE OF OKLAHOMA.


A parcel of land situated in section 27 of township 10 north, range 26 east, Indian Meridian, Sequoyah County, Oklahoma, being the wet bed acres of the Cherokee Chute in section 27, and being more particularly described as follows:

BEGINNING at the angle point of sections 26 and 27, at the digitized 2003 right bank ordinary high-water mark of the Cherokee Chute, upstream along said mark in section 27

THENCE, upstream along aforesaid mark, S. 51°04' W., 161.01 feet;

THENCE, N. 73°47' W., 169.62 feet; THENCE, S. 89°07' W., 236.94 feet; THENCE, N. 76°51' W., 617.10 feet; THENCE, N 89°35' W 549 12 feet: THENCE, N 63°20' W 323 40 feet: THENCE, N. 77°39' W., 217.80 feet; THENCE, N. 78°22' W., 114.84 feet; THENCE, N. 53°19' W., 409.20 feet; THENCE, N. 65°20' W., 318.12 feet; THENCE, N. 79°54' W., 186,78 feet: THENCE. N. 56°37' W., 291.06 feet: THENCE. N. 84°33' W., 112.86 feet: THENCE, N. 50°52' W., 407.22 feet; THENCE, N. 13°26' W., 254.76 feet;

LEGAL DESCRIPTION:



THENCE, N. 16°55' W., 73.92 feet to the angle point between sections 22 and 27, at the digitized 2003 right bank ordinary high-water mark of the Cherokee

THENCE, S. 89°05' E., along the line between sections 22 and 27, 290.40 feet to the angle point of sections 22 and 27 at the digitized 2003 left bank ordinary high-water mark of the Cherokee Chute, downstream along said mark in section 27;

THENCE, downstream along aforesaid mark, S. 00°19' E., 329.34 feet;

THENCE,	S. 24°24' E., 312.84 feet;
THENCE,	S. 00°54' E., 124.74 feet;
THENCE,	S. 58°53' E., 117.48 feet;
THENCE,	S. 26°59' E., 680.46 feet;
THENCE,	S. 45°54' E., 440.88 feet;
THENCE,	S. 57°47' E., 342.54 feet;
THENCE,	S. 72°05' E., 619.08 feet;
THENCE,	S. 55°59' E., 654.06 feet;
THENCE,	S. 78°40' E., 765.60 feet;
THENCE,	N. 84°15' E., 588.06 feet;
THENCE,	S. 76°51' E., 565.62 feet;

THENCE, N. 78°20' E., 207.90 feet to the angle point between sections 26 and 27, at the digitized 2003 left bank ordinary high-water mark of the Cherokee

THENCE, S. 00°03' W., along line between sections 26 and 27, 176.88 feet to the POINT OF BEGINNING, containing +/- 27.86 acres.

BASIS OF BEARINGS: As shown on the official BLM plat, approved October 8, 2008, referenced to the true meridian.

Meaning and intending to describe the parcel derived from the Official Bureau of Land Management plats and field notes of the Dependent Resurvey and Survey of the Arkansas River Bed approved October 8, 2008. The purpose of this description is to describe the wet bed areas of the Cherokee Chute as shown on the plat. This is exclusively for use by the Arkansas Riverbed Authority and the Choctaw, Chickasaw and Cherokee Nations of Oklahoma. Accuracy and acreages defined by the original survey documentation.

Note: See Exhibit "A" enlargement of the official Bureau of Land Management Plat attached.

David L. Page, Jr. (3/30/21) LS #1566

Chute

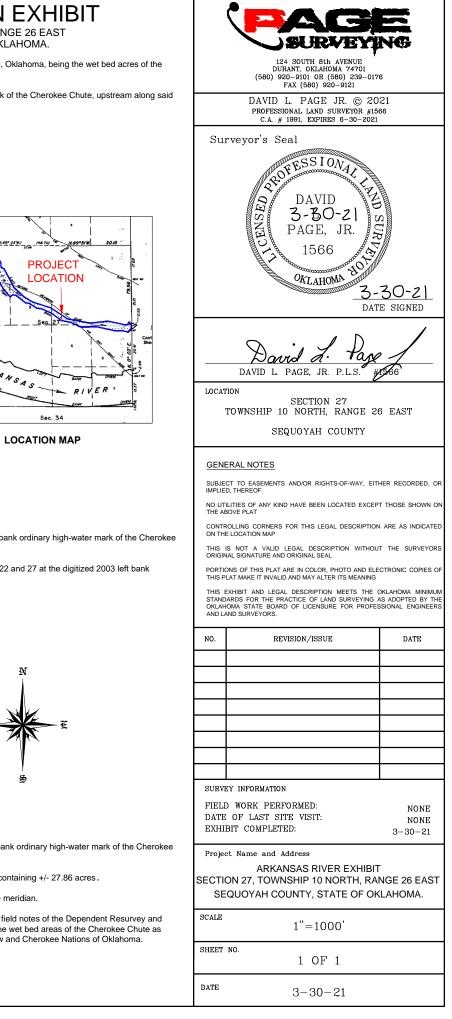
LEGEND

CALCULATED AREA LIMITS

CALCULATED CORNER

Chute

THENCE, N. 82°59' W., 113.52 feet; THENCE, S. 48°52' W., 103.62 feet; THENCE. N. 38°36' W., 380,16 feet: THENCE, N. 27°28' W., 892.32 feet; THENCE, N. 15°44' W., 312,18 feet:



A parcel of land situated in section 27 of township 10 north, range 26 east, Indian Meridian, Sequoyah County, Oklahoma, being the wet bed acres of the Cherokee Chute in section 27, and being more particularly described as follows:

BEGINNING at the angle point of sections 26 and 27, at the digitized 2003 right bank ordinary high-water mark of the Cherokee Chute, upstream along said mark in section 27:

THENCE, upstream along aforesaid mark, S. 51°04' W., 161.01 feet;

THENCE, N. 73°47' W., 169.62 feet;

THENCE, S. 89°07' W., 236.94 feet;

THENCE, N. 76°51' W., 617.10 feet;

THENCE, N. 89°35' W., 549.12 feet;

THENCE, N. 63°20' W., 323.40 feet;

THENCE, N. 77°39' W., 217.80 feet;

THENCE, N. 78°22' W., 114.84 feet; THENCE, N. 53°19' W., 409.20 feet;

THENCE. N. 65°20' W., 318,12 feet:

THENCE, N. 79°54' W., 186.78 feet: THENCE, N. 56°37' W., 291.06 feet:

THENCE, N. 84°33' W., 112.86 feet;

THENCE, N. 50°52' W., 407.22 feet;

THENCE, N. 82°59' W., 113.52 feet;

THENCE, S. 48°52' W., 103.62 feet;

THENCE, N. 38°36' W., 380,16 feet;

THENCE, N. 27°28' W., 892.32 feet:

THENCE, N. 15°44' W., 312.18 feet;

THENCE, N. 13°26' W., 254.76 feet;

David A. Page DAVID L. PAGE, JR. P.L.S. #1566

3-30-2



THENCE, N. 16°55' W., 73.92 feet to the angle point between sections 22 and 27, at the digitized 2003 right bank ordinary high-water mark of the Cherokee Chute:

THENCE, S. 89°05' E., along the line between sections 22 and 27, 290.40 feet to the angle point of sections 22 and 27 at the digitized 2003 left bank ordinary high-water mark of the Cherokee Chute, downstream along said mark in section 27;

THENCE, downstream along aforesaid mark, S. 00°19' E., 329.34 feet;

THENCE, S 24°24' F 312 84 feet

THENCE, S. 00°54' E., 124.74 feet;

THENCE, S. 58°53' E., 117.48 feet;

THENCE, S. 26°59' E., 680.46 feet;

THENCE, S. 45°54' E., 440.88 feet;

THENCE, S. 57°47' E., 342.54 feet;

THENCE, S. 72°05' E., 619.08 feet;

THENCE. S. 55°59' E., 654.06 feet:

THENCE, S. 78°40' E., 765.60 feet;

THENCE, N. 84°15' E., 588.06 feet;

THENCE, S. 76°51' E., 565.62 feet;

THENCE, N. 78°20' E., 207.90 feet to the angle point between sections 26 and 27, at the digitized 2003 left bank ordinary high-water mark of the Cherokee Chute:

THENCE, S. 00°03' W., along line between sections 26 and 27, 176.88 feet to the POINT OF BEGINNING, containing +/- 27.86 acres.

BASIS OF BEARINGS: As shown on the official BLM plat, approved October 8, 2008, referenced to the true meridian.

Meaning and intending to describe the parcel derived from the Official Bureau of Land Management plats and field notes of the Dependent Resurvey and Survey of the Arkansas River Bed approved October 8, 2008. The purpose of this description is to describe the wet bed areas of the Cherokee Chute as shown on the plat. This is exclusively for use by the Arkansas Riverbed Authority and the Choctaw, Chickasaw and Cherokee Nations of Oklahoma. Accuracy and acreages defined by the original survey documentation.

Note: See Exhibit "A" enlargement of the official Bureau of Land Management Plat attached.

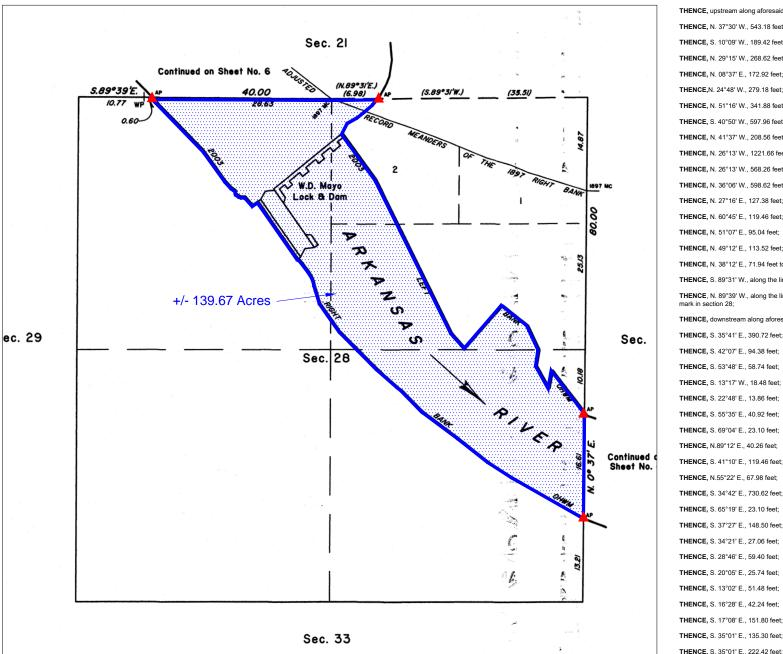
#### ~BASIS OF BEARING~ As shown on the official BLM plat, approved October 2, 2008, referenced to the true meridian.

### LEGAL DESCRIPTION EXHIBIT

SECTION 28. TOWNSHIP 10 NORTH. RANGE 26 EAST LEFLORE AND SEQUOYAH COUNTY, STATE OF OKLAHOMA

LEGAL DESCRIPTION A parcel of land situated in section 28 of township 10 north, range 26 east, Indian Meridian, LeFlore and Sequoyah County, Oklahoma, being the wet bed acres of section 28, and being more particularly described

BEGINNING at the angle point of sections 27 and 28, at the digitized 2003 left bank ordinary high-water mark, upstream along said mark in section 28;




#### SURVEYOR'S SPECIAL NOTE:

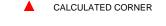
. MEANING AND INTENDING TO DESCRIBE THE PARCEL DERIVED FROM THE OFFICIAL BUREAU OF LAND MANAGEMENT PLATS AND FIELDNOTES OF THE DEPENDENT RESURVEY AND SURVEY OF THE ARKANSAS RIVER BED APPROVED OCTOBER 2, 2008. THE PURPOSE OF THIS DESCRIPTION IS TO DESCRIBE THE WET BED AREAS AS SHOWN ON THE PLAT. THIS IS EXCLUSIVELY FOR USE BY THE ARKANSAS RIVERBED AUTHORITY AND THE CHOCTAW, CHICKASAW AND CHEROKEE NATIONS OF OKLAHOMA. ACCURACY AND ACREAGES DEFINED BY THE ORIGINAL SURVEY DOCUMENTATION

2. THIS IS NOT A BOUNDARY SURVEY AND IS NOT INTENDED TO BE USED AS A BOUNDARY SURVEY. NO FIELD WORK HAS BEEN DONE AND NO MONUMENTS HAVE BEEN VERIFIED.
















LOCATION MAP

THENCE, S. 66°55' E., 15.84 feet to the angle point between sections 27 and 28, at the digitized 2003 right bank ordinary high-water mark

THENCE, N. 00°37' E., along the line between sections 27 and 28, 1096.26 feet to the POINT OF BEGINNING, containing +/- 139.67 acres

BASIS OF BEARINGS: As shown on the official BLM plat, approved October 2, 2008, referenced to the true meridian.

Meaning and intending to describe the parcel derived from the Official Bureau of Land Management plats and field notes of the Dependent Resurvey and Survey of the Arkansas River Bed approved October 2, 2008. The purpose of this description is to describe the wet bed areas as shown on the plat. This is exclusively for use by the Arkansas Riverbed Authority and the Choctaw, Chickasaw and Cherokee Nations of Oklahoma. Accuracy and acreages defined by the original survey documentation.

Note: See Exhibit "A" enlargement of the official Bureau of Land Management Plat attached.

THENCE, S. 44°44' E., 269.94 feet: THENCE, S. 44°44' E., 273.90 feet;

THENCE, S. 48°22' E., 296.34 feet: THENCE, S. 53°04' E., 48.84 feet;

THENCE, S. 44°12' E., 309.54 feet:


THENCE, S. 53°15' E., 468.60 feet;

THENCE, S. 51°37' E., 403.26 feet:

THENCE, S. 57°07' E., 290.40 feet;

THENCE, S. 60°17' E., 862.62 feet:

124 SOUTH 8th AVENUE DURANT, OKLAHOMA 74701 (580) 920-9101 OR (580) 239-0176 FAX (580) 920-9121 DAVID L. PAGE JR. © 2021 PROFESSIONAL LAND SURVEYOR #1566 C.A. # 1991, EXPIRES 6-30-2021 Surveyor's Seal ESSION ENSED DAVID 3-30-21 § W PAGE, JR. 1566 OKLAHOMA 3-30-2 DATE SIGNED Tak and Л DAVID L. PAGE, JR. P.L.S. #156 LOCATION SECTION 28 TOWNSHIP 10 NORTH, RANGE 26 EAST LEFLORE AND SEQUOYAH COUNTY GENERAL NOTES SUBJECT TO EASEMENTS AND/OR RIGHTS-OF-WAY, EITHER RECORDED, OF IMPLIED. THEREOF NO UTILITIES OF ANY KIND HAVE BEEN LOCATED EXCEPT THOSE SHOWN OF THE ABOVE PLAT CONTROLLING CORNERS FOR THIS LEGAL DESCRIPTION ARE AS INDICATED ON THE LOCATION MAP THIS IS NOT A VALID LEGAL DESCRIPTION WITHOUT THE SURVEYORS ORIGINAL SIGNATURE AND ORIGINAL SEAL PORTIONS OF THIS PLAT ARE IN COLOR, PHOTO AND ELECTRONIC COPIES O THIS PLAT MAKE IT INVALID AND MAY ALTER ITS MEANING THIS EXHIBIT AND LEGAL DESCRIPTION MEETS THE OKLAHOMA MINIMUM STANDARDS FOR THE PRACTICE OF LAND SURVEYING AS ADOPTED BY THE OKLAHOMA STATE BOARD OF LICENSURE FOR PROFESSIONAL ENGINEERS AND LAND SURVEYORS. NO. REVISION/ISSUE DATE SURVEY INFORMATION FIELD WORK PERFORMED: NONE DATE OF LAST SITE VISIT NONE EXHIBIT COMPLETED: 3-30-21 Project Name and Address ARKANSAS RIVER EXHIBIT SECTION 28, TOWNSHIP 10 NORTH, RANGE 26 EAST LEFLORE AND SEQUOYAH COUNTY. STATE OF OKLAHOMA. SCALE 1"=1000' SHEET NO. 1 OF 1 DATE 3-30-21



A parcel of land situated in section 28 of township 10 north, range 26 east, Indian Meridian, LeFlore and Sequoyah County, Oklahoma, being the wet bed acres of section 28, and being more particularly described as follows:

BEGINNING at the angle point of sections 27 and 28, at the digitized 2003 left bank ordinary high-water mark, upstream along said mark in section 28;

THENCE, upstream along aforesaid mark, N. 37°30' W., 27.06 feet; THENCE, N. 37°30' W., 543.18 feet; THENCE, S. 10°09' W., 189.42 feet; THENCE, N. 29°15' W., 268.62 feet; THENCE, N. 08°37' E., 172.92 feet; THENCE, N. 24°48' W., 279.18 feet; THENCE, N. 51°16' W., 341.88 feet;

THENCE, S. 40°50' W., 597.96 feet; THENCE, N. 41°37' W., 208.56 feet;

THENCE, N. 26°13' W., 1221.66 feet;

THENCE, N. 26°13' W., 568.26 feet;

THENCE, N. 36°06' W., 598.62 feet:

THENCE, N. 27°16' E., 127.38 feet;

THENCE, N. 60°45' E., 119.46 feet:

THENCE, N. 51°07' E., 95.04 feet;

THENCE, N. 49°12' F., 113.52 feet:

THENCE, N. 38°12' E., 71.94 feet to the angle point between sections 21 and 28, at the digitized 2003 left bank ordinary high-water mark;

THENCE, S. 89°31' W., along the line between sections 21 and 28, 460.68 feet to the 1897 meander corner between sections 21 and 28;

THENCE, N. 89\*39' W., along the line between sections 21 and 28, 1889.58 feet to the angle point between sections 21 and 28, at the digitized 2003 right bank ordinary high-water mark, downstream along said mark in section 28;


THENCE, downstream along aforesaid mark, S. 44°05' E., 765.60 feet;

THENCE, S. 35°41' E., 390.72 feet; THENCE, S. 42°07' E., 94.38 feet; THENCE, S. 53°48' E., 58.74 feet; THENCE, S. 13°17' W., 18.48 feet; THENCE, S. 22°48' E., 13.86 feet; THENCE, S. 55°35' E., 40.92 feet: THENCE, S. 69°04' E., 23.10 feet; THENCE, N 89°12' E., 40.26 feet: THENCE, S. 41°10' E., 119.46 feet; THENCE, N.55°22' E., 67.98 feet; THENCE, S. 34°42' E., 730.62 feet; THENCE, S. 65°19' E., 23.10 feet: THENCE, S. 37°27' E., 148.50 feet; THENCE, S. 34°21' E., 27.06 feet; THENCE, S. 28°46' E., 59.40 feet; THENCE S 20°05' E 25.74 feet: THENCE, S. 13°02' E., 51.48 feet; THENCE, S. 16°28' E., 42.24 feet: THENCE, S. 17°08' E., 151.80 feet; THENCE, S. 35°01' E., 135.30 feet: THENCE, S. 35°01' E., 222.42 feet; THENCE, S. 44°44' E., 269.94 feet: THENCE, S. 44°44' E., 273.90 feet; THENCE, S. 48°22' E., 296.34 feet; THENCE, S. 53°04' E., 48.84 feet; THENCE, S. 44°12' E., 309.54 feet; THENCE, S. 53°15' E., 468.60 feet; THENCE S 51°37' E 403 26 feet: THENCE, S. 57°07' E., 290.40 feet;

THENCE, S. 60°17' E., 862.62 feet;

David J. Page DAVID L. PAGE, JR. P.L.S. #1566

3-30-z DATE SIGNED



THENCE, S. 66°55' E., 15.84 feet to the angle point between sections 27 and 28, at the digitized 2003 right bank ordinary high-water mark;

THENCE, N. 00°37' E., along the line between sections 27 and 28, 1096.26 feet to the POINT OF BEGINNING, containing +/- 139.67 acres.

BASIS OF BEARINGS: As shown on the official BLM plat, approved October 2, 2008, referenced to the true meridian.

Meaning and intending to describe the parcel derived from the Official Bureau of Land Management plats and field notes of the Dependent Resurvey and Survey of the Arkansas River Bed approved October 2, 2008. The purpose of this description is to describe the wet bed areas as shown on the plat. This is exclusively for use by the Arkansas Riverbed Authority and the Choctaw, Chickasaw and Cherokee Nations of Oklahoma. Accuracy and acreages defined by the original survey documentation.

Note: See Exhibit "A" enlargement of the official Bureau of Land Management Plat attached.

#### ~BASIS OF BEARING~ As shown on the official BLM plat, approved October 2, 2008, referenced to the true meridian.

### LEGAL DESCRIPTION EXHIBIT

SECTION 21. TOWNSHIP 10 NORTH. RANGE 26 EAST LEFLORE AND SEQUOYAH COUNTY, STATE OF OKLAHOMA

A parcel of land situated in section 21 of township 10 north, range 26 east, Indian Meridian, LeFlore and Sequoyah County, Oklahoma, being the wet bed acres of section 21, and being more particularly described as follows:

BEGINNING at the angle point of sections 21 and 28, at the digitized 2003 left bank ordinary high-water mark, upstream along said mark in section

THENCE, upstream along aforesaid mark, N.38°12' E.,31.02 feet;

LEGAL DESCRIPTION:

THENCE, N. 27°54' E., 151.14 feet; THENCE, N 21°30' E 86 46 feet THENCE, N. 08°30' E., 173.58 feet; THENCE, N. 04°40' W., 182.16 feet; THENCE, N. 10°34' W., 169.62 feet; THENCE, N. 77°19' W., 81.18 feet; THENCE, S. 53°56' W., 147.84 feet; THENCE, S. 76°27' W., 206.58 feet THENCE, N. 41°20' W., 462.00 feet THENCE, S. 80°04' W., 199.98 feet; THENCE, N. 65°12' W., 102.30 feet; THENCE, S. 47°57' W., 137.28 feet; THENCE, N. 68°25' W., 176.22 feet; THENCE, N. 50°23' W., 415,14 feet THENCE. N. 41°49' W., 359,70 feet: THENCE, N. 46°25' W., 165.00 feet THENCE, N. 22°39' W., 153.12 feet; THENCE, S. 44°51' W., 133.98 feet; THENCE, N. 39°22' W., 423.06 feet; THENCE, N. 54°25' W., 463.32 feet: THENCE, N. 07°59' W., 120,12 feet THENCE, N. 24°14' W., 66.66 feet; THENCE, N. 55°04' W., 88.44 feet; THENCE, S. 67°16' W., 77.22 feet; THENCE, N. 38°44' W., 365.64 feet;



Sec. | 16 Cherokee N.89°55'W 13.38 43.04 POB chute Table 2 See Enlarged Diagram No. BUT ANDERS RECORD F ADJUSTED MEANDERS Continued on Table 3 POB chute-Sheet No. 4 See Enlarged Table I POB 8 18971 ntinued \*OUSTED Eq. heet No. 7 20 Sec. | 21 BOTMC Sec. 2 1/4 RECORD Sec. c SAN . 9 10JUSTED 1897 1 PECORD P 4 /- 101.30 Acr 7 WE AND CRS 2 - 14 S ISLANC 7 12 15 S ANK 13 (N.89°3/E.) 5.89°39'E. 40.00 (S.89°3/'W.) (33.51) 10.77 WP 28.63 3 0.60 Continued \$ Shee No. 5 Sec. 28

#### SURVEYOR'S SPECIAL NOTE:

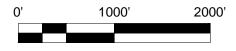
. MEANING AND INTENDING TO DESCRIBE THE PARCEL DERIVED FROM THE OFFICIAL BUREAU OF LAND MANAGEMENT PLATS AND FIELDNOTES OF THE DEPENDENT RESURVEY AND SURVEY OF THE ARKANSAS RIVER BED APPROVED OCTOBER 2, 2008. THE PURPOSE OF THIS DESCRIPTION IS TO DESCRIBE THE WET BED AREAS AS SHOWN ON THE PLAT. THIS IS EXCLUSIVELY FOR USE BY THE ARKANSAS RIVERBED AUTHORITY AND THE CHOCTAW, CHICKASAW AND CHEROKEE NATIONS OF OKLAHOMA. ACCURACY AND ACREAGES DEFINED BY THE ORIGINAL SURVEY DOCUMENTATION

2. THIS IS NOT A BOUNDARY SURVEY AND IS NOT INTENDED TO BE USED AS A BOUNDARY SURVEY. NO FIELD WORK HAS BEEN DONE AND NO MONUMENTS HAVE BEEN VERIFIED.



These standard symbols may be found in the drawing

- CALCULATED AREA LIMITS
- CALCULATED CORNER



THENCE, N. 53°12' W., 91.08 feet to the angle point between sections 20 and 21, at the digitized 2003 left bank ordinary high-water mark;

THENCE, S. 00°31' E., along the line between sections 20 and 21, 2019.60 feet to the angle point between sections 20 and 21, at the digitized 2003 right bank ordinary high-water mark, downstream along said mark in section 21;

THENCE, downstream along aforesaid mark, S. 44°27' E., 1080.42 feet;

THENCE, S. 44°05' E., 1.98 feet to the angle point between sections 21 and 28, at the digitized 2003 right bank ordinary high-water mark;

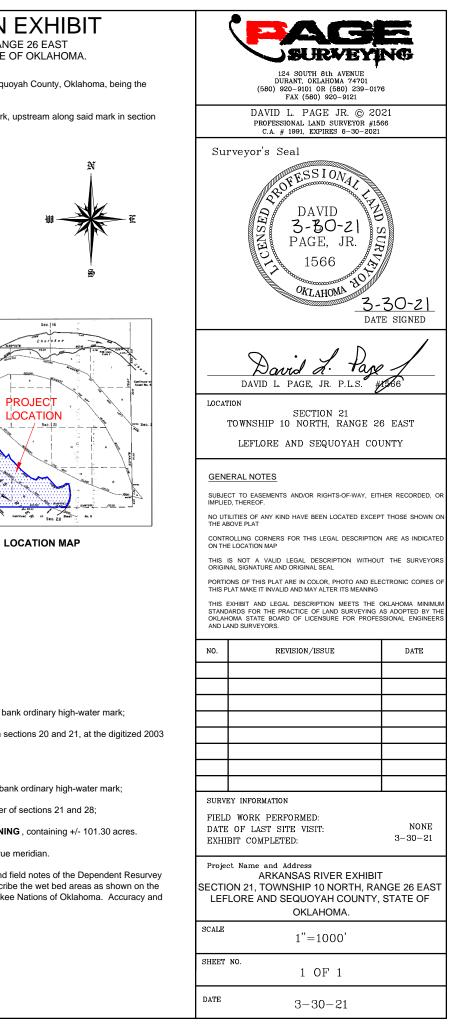
THENCE, S. 89°39' E., along the line between sections 21 and 28, 1889.58 feet to the 1897 meander corner of sections 21 and 28;

THENCE, N. 89°31' E., along the line between sections 21 and 28, 460.49 feet to the POINT OF BEGINNING, containing +/- 101.30 acres.

BASIS OF BEARINGS: As shown on the official BLM plat, approved October 2, 2008, referenced to the true meridian.

Meaning and intending to describe the parcel derived from the Official Bureau of Land Management plats and field notes of the Dependent Resurvey and Survey of the Arkansas River Bed approved October 2, 2008. The purpose of this description is to describe the wet bed areas as shown on the plat. This is exclusively for use by the Arkansas Riverbed Authority and the Choctaw, Chickasaw and Cherokee Nations of Oklahoma. Accuracy and acreages defined by the original survey documentation.

Note: See Exhibit "A" enlargement of the official Bureau of Land Management Plat attached.



A parcel of land situated in section 21 of township 10 north, range 26 east, Indian Meridian, LeFlore and Sequoyah County, Oklahoma, being the wet bed acres of section 21, and being more particularly described as follows:

**BEGINNING** at the angle point of sections 21 and 28, at the digitized 2003 left bank ordinary high-water mark, upstream along said mark in section 21;

THENCE, upstream along aforesaid mark, N.38°12' E.,31.02 feet;

THENCE, N. 27°54' E., 151.14 feet;

THENCE, N. 21°30' E., 86.46 feet;

THENCE, N. 08°30' E., 173.58 feet;

THENCE, N. 04°40' W., 182.16 feet;

THENCE, N. 10°34' W., 169.62 feet;

THENCE, N. 77°19' W., 81.18 feet;

THENCE, S. 53°56' W., 147.84 feet;

THENCE, S. 76°27' W., 206.58 feet;

THENCE, N. 41°20' W., 462.00 feet;

THENCE, S. 80°04' W., 199.98 feet;

THENCE, N. 65°12' W., 102.30 feet;

THENCE, S. 47°57' W., 137.28 feet;

THENCE, N. 68°25' W., 176.22 feet;

THENCE, N. 50°23' W., 415.14 feet; THENCE, N. 41°49' W., 359.70 feet;

THENCE, N. 46°25' W., 165.00 feet;

THENCE, N. 22°39' W., 153.12 feet;

THENCE, S. 44°51' W., 133.98 feet;

THENCE, N. 39°22' W., 423.06 feet;

THENCE, N. 54°25' W., 463.32 feet;

THENCE, N. 07°59' W., 120.12 feet;

THENCE, N. 24°14' W., 66.66 feet;

THENCE, N. 55°04' W., 88.44 feet;

THENCE, S. 67°16' W., 77.22 feet;

THENCE, N. 38°44' W., 365.64 feet;

THENCE, N. 53°12' W., 91.08 feet to the angle point between sections 20 and 21, at the digitized 2003 left bank ordinary high-water mark;

**THENCE**, S. 00°31' E., along the line between sections 20 and 21, 2019.60 feet to the angle point between sections 20 and 21, at the digitized 2003 right bank ordinary high-water mark, downstream along said mark in section 21;

THENCE, downstream along aforesaid mark, S. 44°27' E., 1080.42 feet;

THENCE, S. 44°05' E., 1.98 feet to the angle point between sections 21 and 28, at the digitized 2003 right bank ordinary high-water mark;

THENCE, S. 89°39' E., along the line between sections 21 and 28, 1889.58 feet to the 1897 meander corner of sections 21 and 28;


THENCE, N. 89°31' E., along the line between sections 21 and 28, 460.49 feet to the POINT OF BEGINNING, containing +/- 101.30 acres.

BASIS OF BEARINGS: As shown on the official BLM plat, approved October 2, 2008, referenced to the true meridian.

Meaning and intending to describe the parcel derived from the Official Bureau of Land Management plats and field notes of the Dependent Resurvey and Survey of the Arkansas River Bed approved October 2, 2008. The purpose of this description is to describe the wet bed areas as shown on the plat. This is exclusively for use by the Arkansas Riverbed Authority and the Choctaw, Chickasaw and Cherokee Nations of Oklahoma. Accuracy and acreages defined by the original survey documentation.

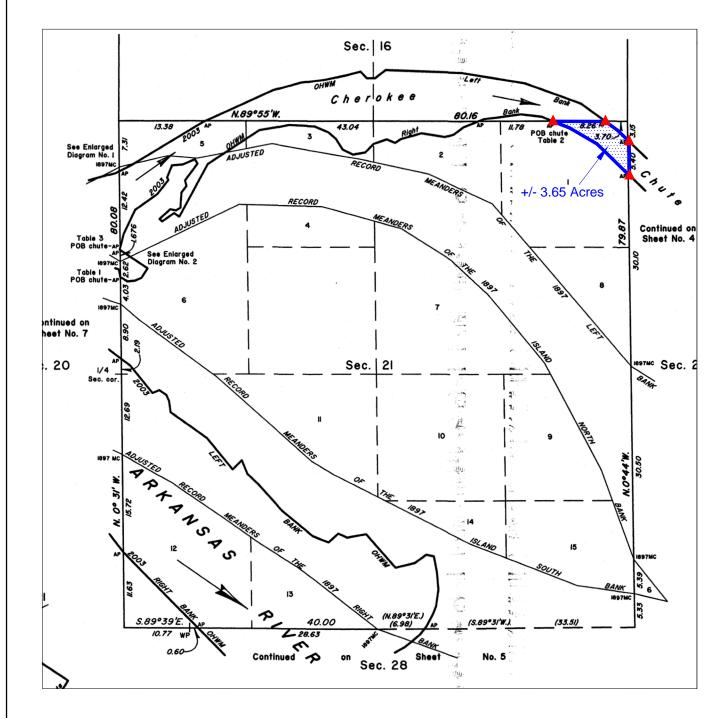
Note: See Exhibit "A" enlargement of the official Bureau of Land Management Plat attached.

David J. Page -DAVID L PAGE, JR. P.L.S. #1566 DATE SIGNED



~BASIS OF BEARING~ As shown on the official BLM plat, approved October 2, 2008, referenced to the true meridian.


#### LEGAL DESCRIPTION EXHIBIT SECTION 21. TOWNSHIP 10 NORTH. RANGE 26 EAST SEQUOYAH COUNTY, STATE OF OKLAHOMA.



#### SURVEYOR'S SPECIAL NOTE:

. MEANING AND INTENDING TO DESCRIBE THE PARCEL DERIVED FROM THE OFFICIAL BUREAU OF LAND MANAGEMENT PLATS AND FIELDNOTES OF THE DEPENDENT RESURVEY AND SURVEY OF THE ARKANSAS RIVER BED APPROVED OCTOBER 2, 2008. THE PURPOSE OF THIS DESCRIPTION IS TO DESCRIBE THE WET BED AREAS AS SHOWN ON THE PLAT. THIS IS EXCLUSIVELY FOR USE BY THE ARKANSAS RIVERBED AUTHORITY AND THE CHOCTAW, CHICKASAW AND CHEROKEE NATIONS OF OKLAHOMA. ACCURACY AND ACREAGES DEFINED BY THE ORIGINAL SURVEY DOCUMENTATION

2. THIS IS NOT A BOUNDARY SURVEY AND IS NOT INTENDED TO BE USED AS A BOUNDARY SURVEY. NO FIELD WORK HAS BEEN DONE AND NO MONUMENTS HAVE BEEN VERIFIED.





#### LEGAL DESCRIPTION:

A parcel of land situated in section 21 of township 10 north, range 26 east, Indian Meridian, Sequoyah County, Oklahoma, being the wet bed acres of the Cherokee Chute in section 21, and being more particularly described as follows:

BEGINNING at the angle point of sections 21 and 16, at the digitized 2003 right bank ordinary high-water mark of the Cherokee Chute, downstream along said mark in section 21;

THENCE, downstream along aforesaid mark, S. 68°15' E., 186.78 feet;

THENCE, S. 59°42' E., 331.32 feet;

THENCE, S. 45°43' E., 471.24 feet to the angle point between sections 21 and 22, at the digitized 2003 right bank ordinary high-water mark of the Cherokee Chute;

THENCE, N. 00°44' W., along the line between sections 21 and 22, 365.40 feet to the digitized 2003 left bank ordinary high-water mark of the Cherokee Chute, upstream along said mark in section 21;

THENCE, upstream along aforesaid mark, N. 45°52' W., 163.02 feet;

THENCE, N. 53°55' W., 161.04 feet to the angle point between sections 16 and 21, at the digitized 2003 right bank ordinary high-water mark of the Cherokee Chute:

THENCE, N. 89°55' W., along line between sections 16 and 21, 545.16 feet to the POINT OF BEGINNING, containing +/-3.65 acres.

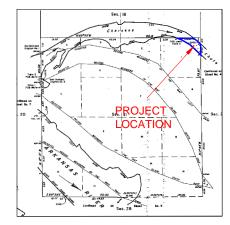
BASIS OF BEARINGS: As shown on the official BLM plat, approved October 2, 2008, referenced to the true meridian.

Meaning and intending to describe the parcel derived from the Official Bureau of Land Management plats and field notes of the Dependent Resurvey and Survey of the Arkansas River Bed approved October 2, 2008. The purpose of this description is to describe the wet bed areas of the Cherokee Chute as shown on the plat. This is exclusively for use by the Arkansas Riverbed Authority and the Choctaw, Chickasaw and Cherokee Nations of Oklahoma. Accuracy and acreages defined by the original survey documentation.

Note: See Exhibit "A" enlargement of the official Bureau of Land Management Plat attached.

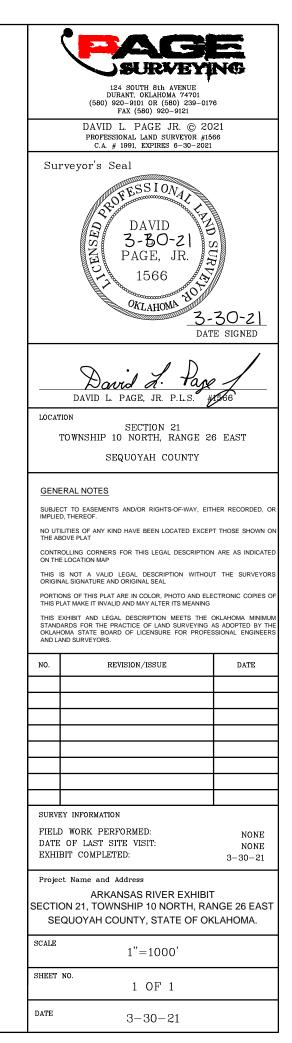
David L. Page, Jr. (3/30/21) LS #1566







LOCATION MAP



A parcel of land situated in section 21 of township 10 north, range 26 east, Indian Meridian, Sequoyah County, Oklahoma, being the wet bed acres of the Cherokee Chute in section 21, and being more particularly described as follows:

BEGINNING at the angle point of sections 21 and 16, at the digitized 2003 right bank ordinary high-water mark of the Cherokee Chute, downstream along said mark in section 21;

THENCE, downstream along aforesaid mark, S. 68°15' E., 186.78 feet;

THENCE, S. 59°42' E., 331.32 feet;

THENCE, S. 45°43' E., 471.24 feet to the angle point between sections 21 and 22, at the digitized 2003 right bank ordinary high-water mark of the Cherokee Chute;

THENCE, N. 00°44' W., along the line between sections 21 and 22, 365.40 feet to the digitized 2003 left bank ordinary high-water mark of the Cherokee Chute, upstream along said mark in section 21;

THENCE, upstream along aforesaid mark, N. 45°52' W., 163.02 feet;

THENCE, N. 53°55' W., 161.04 feet to the angle point between sections 16 and 21, at the digitized 2003 right bank ordinary high-water mark of the Cherokee Chute;

THENCE, N. 89°55' W., along line between sections 16 and 21, 545.16 feet to the POINT OF BEGINNING, containing +/-3.65 acres.

BASIS OF BEARINGS: As shown on the official BLM plat, approved October 2, 2008, referenced to the true meridian.


Meaning and intending to describe the parcel derived from the Official Bureau of Land Management plats and field notes of the Dependent Resurvey and Survey of the Arkansas River Bed approved October 2, 2008. The purpose of this description is to describe the wet bed areas of the Cherokee Chute as shown on the plat. This is exclusively for use by the Arkansas Riverbed Authority and the Choctaw, Chickasaw and Cherokee Nations of Oklahoma. Accuracy and acreages defined by the original survey documentation.

Note: See Exhibit "A" enlargement of the official Bureau of Land Management Plat attached.

David L. Page, Jr. (3/30/21) LS #1566

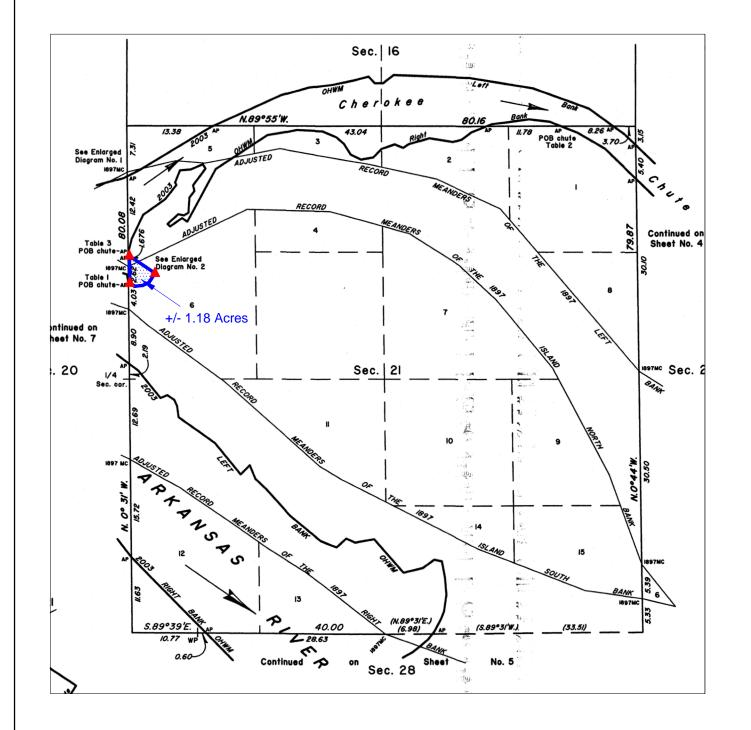
David J. Page DAVID L PAGE, JR. P.L.S. #2

DATE SIGNED



~BASIS OF BEARING~ As shown on the official BLM plat, approved October 2, 2008, referenced to the true meridian.





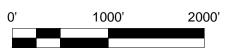
#### SURVEYOR'S SPECIAL NOTE:

. MEANING AND INTENDING TO DESCRIBE THE PARCEL DERIVED FROM THE OFFICIAL BUREAU OF LAND MANAGEMENT PLATS AND FIELDNOTES OF THE DEPENDENT RESURVEY AND SURVEY OF THE ARKANSAS RIVER BED APPROVED OCTOBER 2, 2008. THE PURPOSE OF THIS DESCRIPTION IS TO DESCRIBE THE WET BED AREAS AS SHOWN ON THE PLAT. THIS IS EXCLUSIVELY FOR USE BY THE ARKANSAS RIVERBED AUTHORITY AND THE CHOCTAW, CHICKASAW AND CHEROKEE NATIONS OF OKLAHOMA. ACCURACY AND ACREAGES DEFINED BY THE ORIGINAL SURVEY DOCUMENTATION

2. THIS IS NOT A BOUNDARY SURVEY AND IS NOT INTENDED TO BE USED AS A BOUNDARY SURVEY. NO FIELD WORK HAS BEEN DONE AND NO MONUMENTS HAVE BEEN VERIFIED.







#### **LEGAL DESCRIPTION:**

A parcel of land situated in section 21 of township 10 north, range 26 east, Indian Meridian, Sequoyah County, Oklahoma, being the wet bed acres of the Cherokee Chute in section 21, and being more particularly described as follows

BEGINNING at the angle point of sections 21 and 20, at the digitized 2003 right bank ordinary high-water mark of the Cherokee Chute, downstream along said mark in section 21;

THENCE, downstream along aforesaid mark, S. 58°14' E., 61.38 feet;

THENCE, N. 84°24' E., 79.86 feet;

THENCE. N. 66°56' E., 71.94 feet:

THENCE, N. 32°54' E., 119.46 feet;

THENCE, N. 55°53' W., 320.10 feet to the angle point of sections 20 and 21, at the digitized 2003 right bank ordinary high-water mark of the Cherokee Chute;

THENCE, S. 00°31' E., along the line between section 20 and 21, 110.616 feet to the 1897 meander corner of sections 20 and 21

THENCE, S. 00°31' E., along the line between sections 20 and 21, 172.92 feet to the POINT OF BEGINNING, containing +/- 1.18 acres.

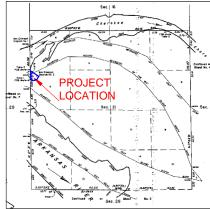
BASIS OF BEARINGS: As shown on the official BLM plat, approved October 2, 2008, referenced to the true meridian.

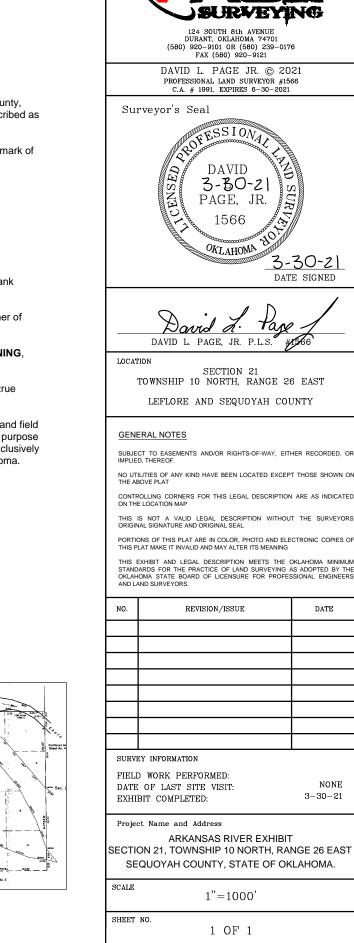
Meaning and intending to describe the parcel derived from the Official Bureau of Land Management plats and field notes of the Dependent Resurvey and Survey of the Arkansas River Bed approved October 2, 2008. The purpose of this description is to describe the wet bed areas of the Cherokee Chute as shown on the plat. This is exclusively for use by the Arkansas Riverbed Authority and the Choctaw, Chickasaw and Cherokee Nations of Oklahoma. Accuracy and acreages defined by the original survey documentation.

Note: See Exhibit "A" enlargement of the official Bureau of Land Management Plat attached.

David L. Page, Jr. (3/30/21) LS #1566







LOCATION MAP

3-30-21

DATE

A parcel of land situated in section 21 of township 10 north, range 26 east, Indian Meridian, Seguoyah County, Oklahoma, being the wet bed acres of the Cherokee Chute in section 21, and being more particularly described as follows:

BEGINNING at the angle point of sections 21 and 20, at the digitized 2003 right bank ordinary high-water mark of the Cherokee Chute, downstream along said mark in section 21;

THENCE, downstream along aforesaid mark, S. 58°14' E., 61.38 feet;

THENCE, N. 84°24' E., 79.86 feet;

THENCE, N. 66°56' E., 71.94 feet;

THENCE, N. 32°54' E., 119.46 feet;

THENCE, N. 55°53' W., 320.10 feet to the angle point of sections 20 and 21, at the digitized 2003 right bank ordinary high-water mark of the Cherokee Chute;

THENCE, S. 00°31' E., along the line between section 20 and 21, 110.616 feet to the 1897 meander corner of sections 20 and 21;

THENCE, S. 00°31' E., along the line between sections 20 and 21, 172.92 feet to the POINT OF BEGINNING, containing +/- 1.18 acres.

BASIS OF BEARINGS: As shown on the official BLM plat, approved October 2, 2008, referenced to the true meridian.

Meaning and intending to describe the parcel derived from the Official Bureau of Land Management plats and field notes of the Dependent Resurvey and Survey of the Arkansas River Bed approved October 2, 2008. The purpose of this description is to describe the wet bed areas of the Cherokee Chute as shown on the plat. This is exclusively for use by the Arkansas Riverbed Authority and the Choctaw, Chickasaw and Cherokee Nations of Oklahoma. Accuracy and acreages defined by the original survey documentation.

Note: See Exhibit "A" enlargement of the official Bureau of Land Management Plat attached.

David L. Page, Jr. (3/30/21) LS #1566

David L. David J. Page DAVID L. PAGE, JR. P.L.S. #2 #1566

30-2 DATE SIGNED



#### **~BASIS OF BEARING~** As shown on the official BLM plat, approved October 2, 2008, referenced to the true meridian.

### LEGAL DESCRIPTION EXHIBIT

SECTION 21, TOWNSHIP 10 NORTH, RANGE 26 EAST SEQUOYAH COUNTY, STATE OF OKLAHOMA.

A parcel of land situated in section 21 of township 10 north, range 26 east, Indian Meridian, Sequoyah County, Oklahoma, being the wet bed acres of the Cherokee Chute in section 21, and being more particularly described as follows:

BEGINNING at the angle point of sections 20 and 21., at the digitized 2003 right bank ordinary high-water mark of the Cherokee Chute, downstream along said mark in section 21;

THENCE, downstream along aforesaid mark, N. 08°07' E., 146.52 feet;

LEGAL DESCRIPTION

THENCE, N.23°52' E., 285,78 feet: THENCE N 54°36' E 282.48 feet THENCE, N.38°24' E., 188,76 feet: THENCE, N.27°28' W., 29.70 feet; THENCE, N.21°52' E., 137.28 feet; THENCE, N. 85°22' E., 113.52 feet; THENCE, N. 66°32' E., 136.62 feet; THENCE, S. 30°51' E., 52.80 feet; THENCE, S. 36°35' W., 217.80 feet: THENCE, S. 13°22' E., 61.38 feet: THENCE, S. 37°47' W., 85, 14 feet: THENCE, S. 03°54' W., 160.38 feet; THENCE, S. 59°37' W., 53.46 feet; THENCE, N. 78°33' W., 61.38 feet; THENCE, S. 47°34' W., 151.14 feet; THENCE, S. 46°21' E., 37.62 feet; THENCE, N. 54°48' E., 153.12 feet; THENCE, S. 54°18' E., 66.00 feet; THENCE, N. 28°23' E., 625.68 feet; THENCE, N. 56°45' E., 645.48 feet: THENCE, N. 80°47' E., 192.72 feet; THENCE, N. 31°05' E., 1.32 feet THENCE, N. 78°31' E., 120.78 feet; THENCE, S. 86°50' E., 265.32 feet; THENCE, S. 66°50' E., 155.10 feet; THENCE, S. 48°32' E., 106.26 feet; THENCE, S. 31°57' E., 130.02 feet; THENCE, S. 63°35' E., 121.44 feet; THENCE, N. 80°38' E., 128.04 feet: THENCE, N. 44°02' E., 126.06 feet: THENCE, N. 71°18' E., 144.54 feet: THENCE, S. 67°36' E., 93.06 feet: THENCE, N. 57°16' E., 69.96 feet; THENCE, N. 74°07' E., 224.40 feet; THENCE, S. 81°00' E., 246.84 feet THENCE, N. 73°35' E., 95.04 feet; THENCE, N. 53°29' E., 128.04 feet;

THENCE, N. 68°20' E., 166.32 feet to the angle point between sections 16 and 21, at the digitized 2003 right bank ordinary high-water mark of the Cherokee Chute;

THENCE, N.89°55' W., along the line between sections 16 and 21, 2840.64 feet to the angle point between sections 16 and 21, at the digitized 2003 left bank ordinary high-water mark of the Cherokee Chute, upstream along said mark in section 21;

THENCE, upstream along aforesaid mark, S. 65°41' W., 26.40 feet;

THENCE, S. 58°56' W., 885.72 feet;

THENCE, S. 63°24' W., 106.92 feet to the angle point between sections 20 and 21 at the digitized 2003 left bank ordinary high-water mark of the Cherokee Chute;

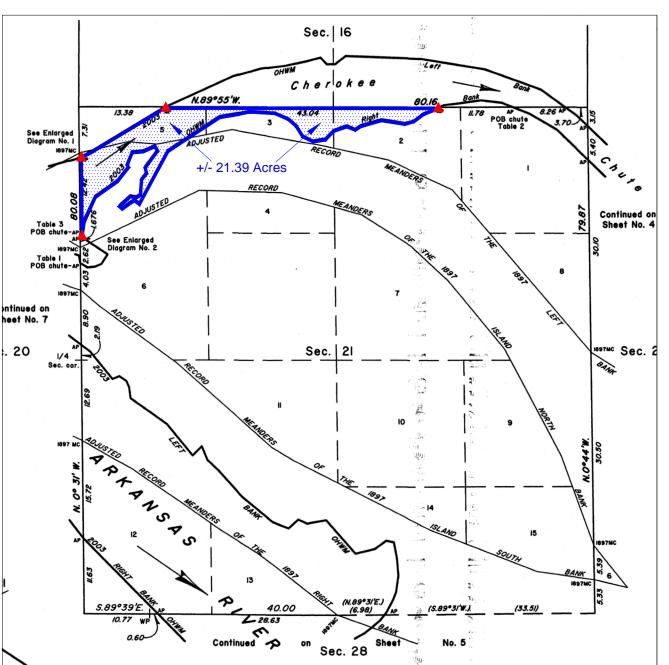
THENCE, S. 00°31' E., along the line between sections 20 and 21, 819.72 feet to the POINT OF BEGINNING, containing +/- 21.39 acres.

BASIS OF BEARINGS: As shown on the official BLM plat, approved October 2, 2008, referenced to the true meridian.

Meaning and intending to describe the parcel derived from the Official Bureau of Land Management plats and field notes of the Dependent Resurvey and Survey of the Arkansas River Bed approved October 2, 2008. The purpose of this description is to describe the wet bed of the Cherokee Chute areas as shown on the plat. This is exclusively for use by the Arkansas Riverbed Authority and the Choctaw, Chickasaw and Cherokee Nations of Oklahoma. Accuracy and acreages defined by the original survey documentation.

Note: See Exhibit "A" enlargement of the official Bureau of Land Management Plat attached

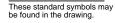
David L. Page, Jr. (3/30/21) LS #1566



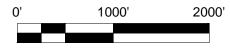
#### SURVEYOR'S SPECIAL NOTE:

1. MEANING AND INTENDING TO DESCRIBE THE PARCEL DERIVED FROM THE OFFICIAL BUREAU OF LAND MANAGEMENT PLATS AND FIELDNOTES OF THE DEPENDENT RESURVEY AND SURVEY OF THE ARKANSAS RIVER BED APPROVED A OCTOBER 2, 2008. THE PURPOSE OF THIS DESCRIPTION IS TO DESCRIBE THE WET BED AREAS AS SHOWN ON THE PLAT. THIS IS EXCLUSIVELY FOR USE BY THE ARKANSAS RIVERBED AUTHORITY AND THE CHOCTAW, CHICKASAW AND CHEROKEE NATIONS OF OKLAHOMA. ACCURACY AND ACREAGES DEFINED BY THE ORIGINAL SURVEY DOCUMENTATION.

2. THIS IS NOT A BOUNDARY SURVEY AND IS NOT INTENDED TO BE USED AS A BOUNDARY SURVEY. NO FIELD WORK HAS BEEN DONE AND NO MONUMENTS HAVE BEEN VERIFIED. LEGEND



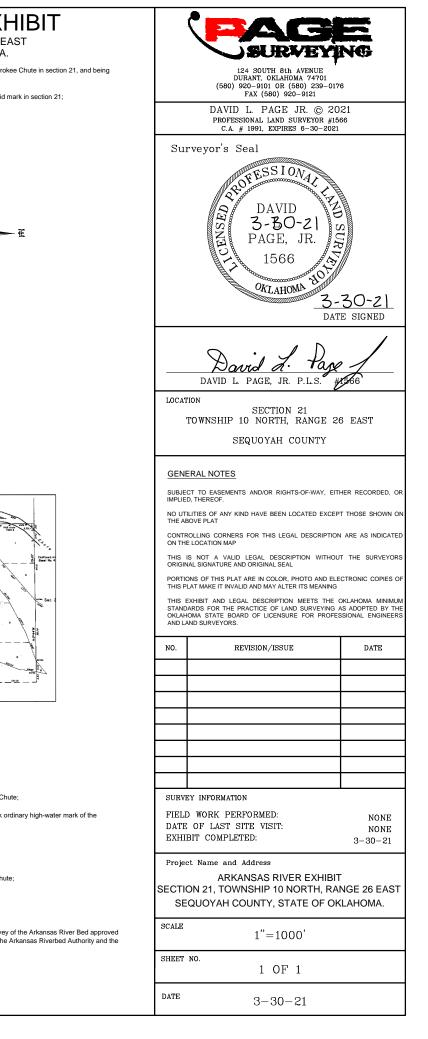
- CALCULATED AREA LIMITS
- CALCULATED CORNER











A parcel of land situated in section 21 of township 10 north, range 26 east, Indian Meridian, Sequoyah County, Oklahoma, being the wet bed acres of the Cherokee Chute in section 21, and being more particularly described as follows

BEGINNING at the angle point of sections 20 and 21., at the digitized 2003 right bank ordinary high-water mark of the Cherokee Chute, downstream along said mark in section 21;

THENCE, downstream along aforesaid mark, N. 08°07' E., 146.52 feet;

THENCE, N.23°52' E., 285.78 feet; THENCE, N.54°36' E., 282.48 feet; THENCE, N.38°24' E., 188.76 feet; THENCE, N.27°28' W., 29.70 feet; THENCE, N.21°52' E., 137.28 feet; THENCE, N. 85°22' E., 113.52 feet: THENCE, N. 66°32' E., 136.62 feet; THENCE, S. 30°51' E., 52.80 feet; THENCE, S. 36°35' W., 217.80 feet; THENCE, S. 13°22' E., 61.38 feet; THENCE, S. 37°47' W., 85.14 feet; THENCE, S. 03°54' W., 160.38 feet; THENCE, S. 59°37' W., 53.46 feet; THENCE, N. 78°33' W., 61.38 feet; THENCE, S. 47°34' W., 151,14 feet; THENCE, S. 46°21' E., 37.62 feet: THENCE N 54°48' E 153 12 feet: THENCE, S. 54°18' E., 66.00 feet: THENCE, N. 28°23' E., 625.68 feet; THENCE, N. 56°45' E., 645.48 feet; THENCE, N. 80°47' E., 192.72 feet; THENCE, N. 31°05' E., 1.32 feet; THENCE, N. 78°31' E., 120.78 feet; THENCE, S. 86°50' E., 265.32 feet: THENCE, S. 66°50' E., 155.10 feet; THENCE, S. 48°32' E., 106.26 feet: THENCE, S. 31°57' E., 130.02 feet; THENCE, S. 63°35' E., 121.44 feet; THENCE, N. 80°38' E., 128.04 feet; THENCE, N. 44°02' E., 126.06 feet; THENCE, N. 71°18' E., 144.54 feet; THENCE, S. 67°36' E., 93.06 feet; THENCE, N. 57°16' E., 69.96 feet;

THENCE, N. 74°07' E., 224.40 feet;

THENCE, S. 81°00' E., 246.84 feet:

THENCE, N. 73°35' E., 95.04 feet:

THENCE, N. 53°29' E., 128.04 feet:

THENCE, N. 68°20' E., 166.32 feet to the angle point between sections 16 and 21, at the digitized 2003 right bank ordinary high-water mark of the Cherokee Chute;

THENCE, N.89°55' W., along the line between sections 16 and 21, 2840.64 feet to the angle point between sections 16 and 21, at the digitized 2003 left bank ordinary high-water mark of the Cherokee Chute, upstream along said mark in section 21;

THENCE, upstream along aforesaid mark, S. 65°41' W., 26.40 feet

THENCE S 58°56' W 885 72 feet:

THENCE, S. 63°24' W., 106.92 feet to the angle point between sections 20 and 21 at the digitized 2003 left bank ordinary high-water mark of the Cherokee Chute;


THENCE, S. 00°31' E., along the line between sections 20 and 21, 819.72 feet to the POINT OF BEGINNING, containing +/- 21.39 acres.

BASIS OF BEARINGS: As shown on the official BLM plat, approved October 2, 2008, referenced to the true meridian.

Meaning and intending to describe the parcel derived from the Official Bureau of Land Management plats and field notes of the Dependent Resurvey and Survey of the Arkansas River Bed approved October 2, 2008. The purpose of this description is to describe the wet bed of the Cherokee Chute areas as shown on the plat. This is exclusively for use by the Arkansas Riverbed Authority and the Choctaw, Chickasaw and Cherokee Nations of Oklahoma. Accuracy and acreages defined by the original survey documentation.

Note: See Exhibit "A" enlargement of the official Bureau of Land Management Plat attached.

David J. Page -DAVID L. PAGE, JR. P.L.S. #566 3-30-2 DATE SIGNED



13.36

 $\square$ ADJUSTED

See Enlarged

POJUSTED

ABJUSTED

1

チ

7

12

5.89°39'E

10.77

r

S

7

S

-

See Enlarged Diagram No. I 1897

Table 3

Table I

1/4

1897 N

Sec.

nued or

t No. 7

20

POB chut

N.89°55'W.

RECORD

HE ANDER.

13

L 28.63

3

40.00

5

~BASIS OF BEARING~ As shown on the official BLM plat, approved October 2, 2008, referenced to the true meridian.

+/- 34.10 Acres

POB chut

9

15

(33.5/)

BANK

11.78

SUPPLEMENTAL PLAT

AO IA

DERS

14

(S.89°3/'W.)

ANDERS

(N.89°3/'E.

Sec. | 21

Sec. | 16

Che

43.04

RECORD

70

8

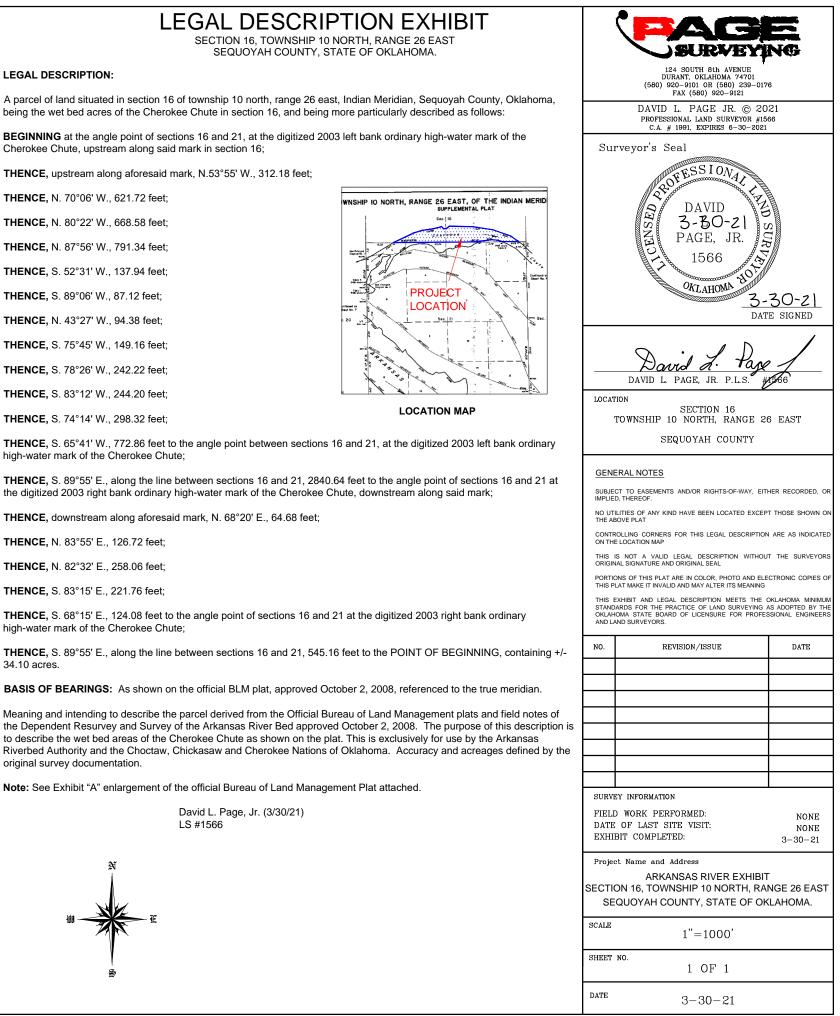
LEF-

Continued on

Sheet No. 4

897Mc Sec. 22

ONN



#### LEGAL DESCRIPTION:

being the wet bed acres of the Cherokee Chute in section 16, and being more particularly described as follows:

Cherokee Chute, upstream along said mark in section 16;

THENCE, upstream along aforesaid mark, N.53°55' W., 312.18 feet;

THENCE, N. 70°06' W., 621.72 feet;
THENCE, N. 80°22' W., 668.58 feet;
THENCE, N. 87°56' W., 791.34 feet;
THENCE, S. 52°31' W., 137.94 feet;
THENCE, S. 89°06' W., 87.12 feet;
THENCE, N. 43°27' W., 94.38 feet;
THENCE, S. 75°45' W., 149.16 feet;
THENCE, S. 78°26' W., 242.22 feet;
THENCE, S. 83°12' W., 244.20 feet;
THENCE, S. 74°14' W., 298.32 feet;



high-water mark of the Cherokee Chute:

the digitized 2003 right bank ordinary high-water mark of the Cherokee Chute, downstream along said mark;

THENCE, downstream along aforesaid mark, N. 68°20' E., 64.68 feet;

THENCE, N. 83°55' E., 126.72 feet;

THENCE, N. 82°32' E., 258.06 feet;

THENCE, S. 83°15' E., 221.76 feet;

high-water mark of the Cherokee Chute;

34.10 acres.

Meaning and intending to describe the parcel derived from the Official Bureau of Land Management plats and field notes of the Dependent Resurvey and Survey of the Arkansas River Bed approved October 2, 2008. The purpose of this description is to describe the wet bed areas of the Cherokee Chute as shown on the plat. This is exclusively for use by the Arkansas Riverbed Authority and the Choctaw, Chickasaw and Cherokee Nations of Oklahoma. Accuracy and acreages defined by the original survey documentation.

Note: See Exhibit "A" enlargement of the official Bureau of Land Management Plat attached.



. MEANING AND INTENDING TO DESCRIBE THE PARCEL DERIVED FROM THE OFFICIAL BUREAU OF LAND MANAGEMENT PLATS AND FIELDNOTES OF THE DEPENDENT RESURVEY AND SURVEY OF THE ARKANSAS RIVER BED APPROVED OCTOBER 2, 2008. THE PURPOSE OF THIS DESCRIPTION IS TO DESCRIBE THE WET BED AREAS AS SHOWN ON THE PLAT. THIS IS EXCLUSIVELY FOR USE BY THE ARKANSAS RIVERBED AUTHORITY AND THE CHOCTAW, CHICKASAW AND CHEROKEE NATIONS OF OKLAHOMA. ACCURACY AND ACREAGES DEFINED BY THE ORIGINAL SURVEY DOCUMENTATION

2. THIS IS NOT A BOUNDARY SURVEY AND IS NOT INTENDED TO BE USED AS A BOUNDARY SURVEY. NO FIELD WORK HAS BEEN DONE AND NO MONUMENTS HAVE BEEN VERIFIED.









A parcel of land situated in section 16 of township 10 north, range 26 east, Indian Meridian, Sequoyah County, Oklahoma, being the wet bed acres of the Cherokee Chute in section 16, and being more particularly described as follows:

**BEGINNING** at the angle point of sections 16 and 21, at the digitized 2003 left bank ordinary high-water mark of the Cherokee Chute, upstream along said mark in section 16;

THENCE, upstream along aforesaid mark, N.53°55' W., 312.18 feet;

THENCE, N. 70°06' W., 621.72 feet;

THENCE, N. 80°22' W., 668.58 feet;

THENCE, N. 87°56' W., 791.34 feet;

THENCE, S. 52°31' W., 137.94 feet;

THENCE, S. 89°06' W., 87.12 feet;

THENCE, N. 43°27' W., 94.38 feet;

THENCE, S. 75°45' W., 149.16 feet;

**THENCE,** S. 78°26' W., 242.22 feet;

THENCE, S. 83°12' W., 244.20 feet;

THENCE, S. 74°14' W., 298.32 feet;

**THENCE**, S. 65°41' W., 772.86 feet to the angle point between sections 16 and 21, at the digitized 2003 left bank ordinary high-water mark of the Cherokee Chute;

**THENCE**, S. 89°55' E., along the line between sections 16 and 21, 2840.64 feet to the angle point of sections 16 and 21 at the digitized 2003 right bank ordinary high-water mark of the Cherokee Chute, downstream along said mark;

THENCE, downstream along aforesaid mark, N. 68°20' E., 64.68 feet;

THENCE, N. 83°55' E., 126.72 feet;

THENCE, N. 82°32' E., 258.06 feet;

THENCE, S. 83°15' E., 221.76 feet;

**THENCE,** S. 68°15' E., 124.08 feet to the angle point of sections 16 and 21 at the digitized 2003 right bank ordinary high-water mark of the Cherokee Chute;

THENCE, S. 89°55' E., along the line between sections 16 and 21, 545.16 feet to the POINT OF BEGINNING, containing +/-34.10 acres.

BASIS OF BEARINGS: As shown on the official BLM plat, approved October 2, 2008, referenced to the true meridian.

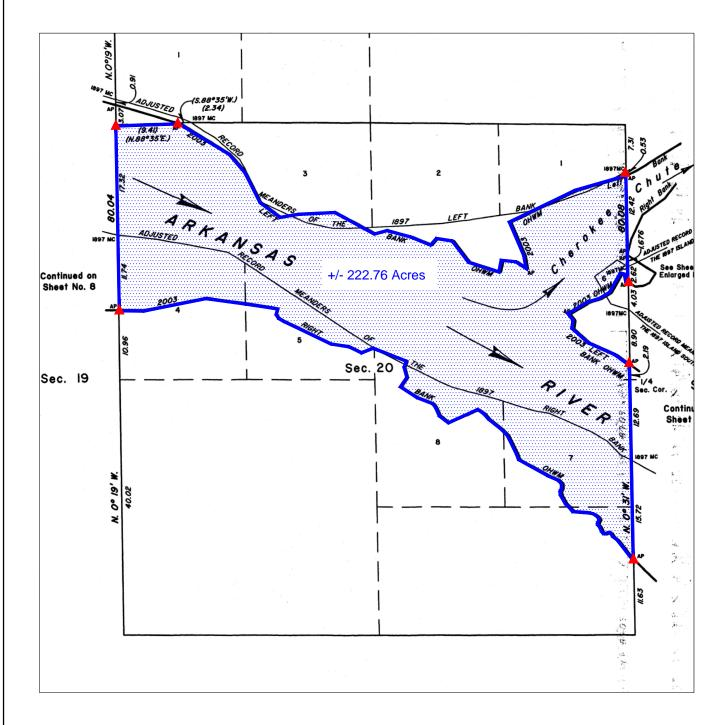
Meaning and intending to describe the parcel derived from the Official Bureau of Land Management plats and field notes of the Dependent Resurvey and Survey of the Arkansas River Bed approved October 2, 2008. The purpose of this description is to describe the wet bed areas of the Cherokee Chute as shown on the plat. This is exclusively for use by the Arkansas Riverbed Authority and the Choctaw, Chickasaw and Cherokee Nations of Oklahoma. Accuracy and acreages defined by the original survey documentation.

Note: See Exhibit "A" enlargement of the official Bureau of Land Management Plat attached.

David J. Page -DAVID L PAGE, JR. P.L.S. 4566 -30-2 DATE SIGNED




**~BASIS OF BEARING~** As shown on the official BLM plat, approved October 2, 2008, referenced to the true meridian.



#### SURVEYOR'S SPECIAL NOTE:

1. MEANING AND INTENDING TO DESCRIBE THE PARCEL DERIVED FROM THE OFFICIAL BUREAU OF LAND MANAGEMENT PLATS AND FIELDNOTES OF THE DEPENDENT RESURVEY AND SURVEY OF THE ARKANSAS RIVER BED APPROVED OCTOBER 2, 2008. THE PURPOSE OF THIS DESCRIPTION IS TO DESCRIBE THE WET BED AREAS AS SHOWN ON THE PLAT. THIS IS EXCLUSIVELY FOR USE BY THE ARKANSAS RIVERBED AUTHORITY AND THE CHOCTAW, CHICKASAW AND CHEROKEE NATIONS OF OKLAHOMA. ACCURACY AND ACREAGES DEFINED BY THE ORIGINAL SURVEY DOCUMENTATION.

2. THIS IS NOT A BOUNDARY SURVEY AND IS NOT INTENDED TO BE USED AS A BOUNDARY SURVEY. NO FIELD WORK HAS BEEN DONE AND NO MONUMENTS HAVE BEEN VERIFIED.



### THENCE, S. 81°43' E., 405.24 feet; THENCE, S. 80°54' E., 279.84 feet; THENCE, S. 79°20' E., 66.00 feet; THENCE, S. 15°57' W., 60.06 feet; THENCE, S. 33°28' E., 48.18 feet; THENCE, S. 59°11' E., 56.10 feet; THENCE, S. 63°49' E., 547.14 feet; THENCE, S. 80°50' E., 190.08 feet; THENCE, S. 63°19' E., 143.22 feet; THENCE, N. 68°36' E., 127.38 feet; THENCE, S. 68°13' E., 370.92 feet; THENCE, S. 20°19' W., 68.64 feet; THENCE, S. 14°16' E., 108.24 feet; THENCE, S. 34°26' W., 116.82 feet; THENCE, S. 56°05' E., 204.60 feet; THENCE, S. 68°28' E., 172.26 feet; THENCE, S. 43°30' E., 27.72 feet; THENCE, S. 30°58' E., 27.72 feet; THENCE, S. 23°14' E., 91.08 feet; THENCE, S. 51°45' E., 118.14 feet; THENCE, N. 66°02' E., 333.96 feet THENCE, S. 55°16' E., 76.56 feet: THENCE, S. 39°51' E., 74.58 feet; THENCE, S. 50°44' E., 179.52 feet; THENCE, S. 43°48' E., 83.82 feet; THENCE, S. 25°21' E., 209.22 feet; THENCE, S. 20°02' E., 63.36 feet; THENCE, S. 60°38' E., 350.46 feet; THENCE, S. 65°38' E., 109.56 feet; THENCE, S. 44°58' E., 53.46 feet; THENCE, S. 00°36' W., 50.16 feet; THENCE, S. 28°32' W., 23.10 feet; THENCE, S. 20°52' W., 13.20 feet; THENCE, S. 08°39' E., 36.96 feet; THENCE, S. 29°12' E., 102.96 feet; THENCE, S. 48°24' E., 44.22 feet; THENCE, S. 38°26' E., 65.34 feet; THENCE, S. 85°28' E., 73.92 feet; THENCE, S. 85°22' E., 41.58 feet; THENCE, S. 86°21' E., 33.66 feet;

### LEGAL DESCRIPTION EXH

SECTION 20, TOWNSHIP 10 NORTH, RANGE 26 EA LEFLORE AND SEQUOYAH COUNTY, STATE OF OKLAI


#### LEGAL DESCRIPTION:

THENCE, N. 79°19' E., 661.32 feet;

A parcel of land situated in section 20 of township 10 north, range 26 east, Indian Meridian, LeFlore and Sequoyah County, acres of section 20, and being more particularly described as follows:

BEGINNING at the angle point of sections 19 and 20., at the digitized 2003 right bank ordinary high-water mark, downstream

THENCE, downstream along aforesaid mark, S. 89°01' E., 235.62 feet;



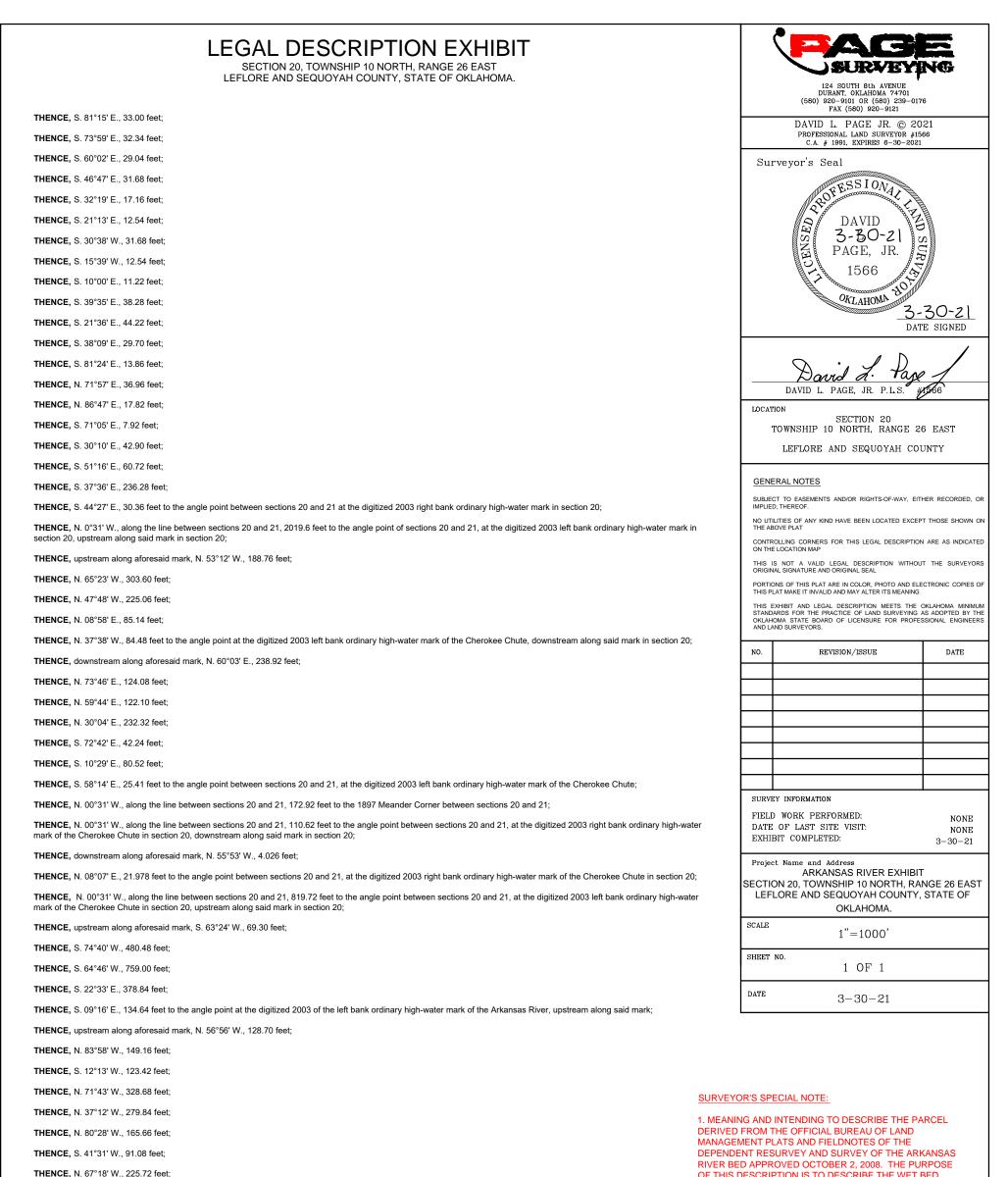
IIBIT			E	
NST HOMA.		SURVEY	NG	
, Oklahoma, being the wet bed		124 SOUTH 8th AVENUE DURANT, OKLAHOMA 74701 (580) 920-9101 OR (580) 239-017 FAX (580) 920-9121	6	
am along said mark in section 20;		DAVID L. PAGE JR. © 20 PROFESSIONAL LAND SURVEYOR #150 C.A. # 1991, EXPIRES 6-30-2021		
	Sur	veyor's Seal PROFESSIONAL DAVID 3-BO-21 PAGE, JR. 1566 ORLAHOMA BO DAT	<u>30-21</u> E SIGNED	
	David A. Page DAVID L. PAGE, JR. P.L.S. #266 LOCATION SECTION 20 TOWNSHIP 10 NORTH, RANGE 26 EAST			
	LEFLORE AND SEQUOYAH COUNTY			
	RAL NOTES T TO EASEMENTS AND/OR RIGHTS-OF-WAY, EITH , THEREOF. JTIES OF ANY KIND HAVE BEEN LOCATED EXCEP DVE PLAT JULING CORNERS FOR THIS LEGAL DESCRIPTION LOCATION MAP S NOT A VALID LEGAL DESCRIPTION WITHOUT AL SIGNATURE AND ORIGINAL SEAL NS OF THIS PLAT ARE IN COLOR, PHOTO AND ELE AT MAKE IT INVALID AND MAY ALTER ITS MEANING KHIBIT AND LEGAL DESCRIPTION MEETS THE CO RIDS FOR THE PRACTICE OF LAND SURVEYING A MAS ATATE BOARD OF LICENSURE FOR PROFES ND SURVEYORS.	LOCATED EXCEPT THOSE SHOWN ON GAL DESCRIPTION ARE AS INDICATED RIPTION WITHOUT THE SURVEYORS AL , PHOTO AND ELECTRONIC COPIES OF TER ITS MEANING DN MEETS THE OKLAHOMA MINIMUM MID SURVEYING AS ADOPTED BY THE		
	NO.	REVISION/ISSUE	DATE	
	FIELD	Y INFORMATION WORK PERFORMED: OF LAST SITE VISIT:	NONE	
	EXHIB Project SECTIC	NONE 3-30-21 NGE 26 EAST STATE OF		
	SCALE	OKLAHOMA. 1"=1000'		
	SHEET I			
Sheet 1 of 2	DATE	3-30-21		

A parcel of land situated in section 20 of township 10 north, range 26 east, Indian Meridian, LeFlore and Sequoyah County, Oklahoma, being the wet bed acres of section 20, and being more particularly described as follows:

BEGINNING at the angle point of sections 19 and 20., at the digitized 2003 right bank ordinary high-water mark, downstream along said mark in section 20;

THENCE, downstream along aforesaid mark, S. 89°01' E., 235.62 feet;

THENCE, N. 79°19' E., 661.32 feet; THENCE, S. 81°43' E., 405.24 feet: THENCE, S. 80°54' E., 279.84 feet; THENCE, S. 79°20' E., 66.00 feet; THENCE, S. 15°57' W., 60.06 feet; THENCE, S. 33°28' E., 48.18 feet; THENCE, S. 59°11' E., 56.10 feet; THENCE, S. 63°49' E., 547.14 feet; THENCE, S. 80°50' E., 190.08 feet; THENCE, S. 63°19' E., 143.22 feet: THENCE, N. 68°36' E., 127.38 feet; THENCE, S. 68°13' E., 370.92 feet; THENCE, S. 20°19' W., 68.64 feet; THENCE, S. 14°16' E., 108.24 feet; THENCE, S. 34°26' W., 116.82 feet; THENCE, S. 56°05' E., 204.60 feet: THENCE, S. 68°28' E., 172.26 feet; THENCE, S. 43°30' E., 27.72 feet; THENCE, S. 30°58' E., 27.72 feet; THENCE, S. 23°14' E., 91.08 feet; THENCE, S. 51°45' E., 118.14 feet; THENCE, N. 66°02' E., 333.96 feet: THENCE, S. 55°16' E., 76.56 feet; THENCE, S. 39°51' E., 74.58 feet; THENCE, S. 50°44' E., 179.52 feet; THENCE, S. 43°48' E., 83.82 feet; THENCE, S. 25°21' E., 209.22 feet; THENCE, S. 20°02' E., 63.36 feet; THENCE, S. 60°38' E., 350.46 feet: THENCE, S. 65°38' E., 109.56 feet; THENCE, S. 44°58' E., 53.46 feet; THENCE, S. 00°36' W., 50.16 feet; THENCE, S. 28°32' W., 23.10 feet; THENCE, S. 20°52' W., 13.20 feet; THENCE, S. 08°39' E., 36.96 feet: THENCE, S. 29°12' E., 102.96 feet: THENCE, S. 48°24' E., 44.22 feet; THENCE, S. 38°26' E., 65.34 feet; THENCE, S. 85°28' E., 73.92 feet; THENCE, S. 85°22' E., 41.58 feet; THENCE S 86°21' E 33.66 feet: THENCE, S. 81°15' E., 33.00 feet; THENCE, S. 73°59' E., 32.34 feet; THENCE, S. 60°02' E., 29.04 feet; THENCE, S. 46°47' E., 31.68 feet; THENCE, S. 32°19' E., 17.16 feet; THENCE, S. 21°13' E., 12.54 feet; THENCE, S. 30°38' W., 31.68 feet; THENCE, S. 15°39' W., 12.54 feet; THENCE, S. 10°00' E., 11.22 feet; THENCE, S. 39°35' E., 38.28 feet; THENCE, S. 21°36' E., 44.22 feet; THENCE, S. 38°09' E., 29.70 feet; THENCE, S. 81°24' E., 13.86 feet;



THENCE, N. 74°32' W., 252.78 feet;

THENCE, S. 75°19' W., 135.30 feet;

THENCE, N. 60°51' W., 132.66 feet;

THENCE, N. 60°51' W., 332.64 feet;

THENCE, S. 87°44' W., 375.54 feet;

THENCE, S. 81°05' W., 196.68 feet;

THENCE, N. 52°50' W., 258.06 feet;

THENCE, N. 26°12' W., 348.48 feet;

THENCE, N. 40°12' W., 247.50 feet;

THENCE, N. 57°58' W., 591.36 feet;

THENCE, N. 73°15' W., 31.68 feet to the angle point between sections 17 and 20 at the digitized 2003 of the left bank ordinary high-water mark;

THENCE, S. 88°35' W., along the line between sections 17 and 20, 621.06 feet to the corner of sections 17, 18, 19 and 20;

THENCE, S. 00°19' E., along line between sections 19 and 20, 1917.96 feet to the POINT OF BEGINNING, containing +/- 222.76 acres.

BASIS OF BEARINGS: As shown on the official BLM plat, approved October 2, 2008, referenced to the true meridian.

Meaning and intending to describe the parcel derived from the Official Bureau of Land Management plats and field notes of the Dependent Resurvey and Survey of the Arkansas River Bed approved October 2, 2008. The purpose of this description is to describe the wet bed areas as shown on the plat. This is exclusively for use by the Arkansas Riverbed Authority and the Choctaw, Chickasaw and Cherokee Nations of Oklahoma. Accuracy and acreages defined by the original survey documentation.

Note: See Exhibit "A" enlargement of the official Bureau of Land Management Plat attached.

David L. Page, Jr. (3/30/21) LS #1566 AREAS AS SHOWN ON THE PLAT. THIS IS EXCLUSIVELY FOR USE BY THE ARKANSAS RIVERBED AUTHORITY AND THE CHOCTAW, CHICKASAW AND CHEROKEE NATIONS OF OKLAHOMA. ACCURACY AND ACREAGES DEFINED BY THE ORIGINAL SURVEY DOCUMENTATION.

2. THIS IS NOT A BOUNDARY SURVEY AND IS NOT INTENDED TO BE USED AS A BOUNDARY SURVEY. NO FIELD WORK HAS BEEN DONE AND NO MONUMENTS HAVE BEEN VERIFIED.

**~BASIS OF BEARING~** As shown on the official BLM plat, approved October 2, 2008, referenced to the true meridian.

Sheet 2 of 2

THENCE, N. 71°57' E., 36.96 feet

THENCE, N. 86°47' E., 17.82 feet;

THENCE, S. 71°05' E., 7.92 feet;

THENCE, S. 30°10' E., 42.90 feet:

THENCE, S. 51°16' E., 60.72 feet:

THENCE, S. 37°36' E., 236,28 feet:

THENCE, S. 44°27' E., 30.36 feet to the angle point between sections 20 and 21 at the digitized 2003 right bank ordinary high-water mark in section 20;

THENCE, N. 0°31' W., along the line between sections 20 and 21, 2019.6 feet to the angle point of sections 20 and 21, at the digitized 2003 left bank ordinary high-water mark in section 20, upstream along said mark in section 20;

THENCE, upstream along aforesaid mark, N. 53°12' W., 188.76 feet;

THENCE, N. 65°23' W., 303.60 feet;

THENCE, N. 47°48' W., 225.06 feet;

THENCE, N. 08°58' E., 85.14 feet;

THENCE, N. 37°38' W., 84.48 feet to the angle point at the digitized 2003 left bank ordinary high-water mark of the Cherokee Chute, downstream along said mark in section 20;

THENCE, downstream along aforesaid mark, N. 60°03' E., 238.92 feet;

THENCE, N. 73°46' E., 124.08 feet;

THENCE, N. 59°44' E., 122.10 feet;

THENCE, N. 30°04' E., 232.32 feet;

THENCE, S. 72°42' E., 42.24 feet;

THENCE, S. 10°29' E., 80.52 feet;

THENCE, S. 58°14' E., 25.41 feet to the angle point between sections 20 and 21, at the digitized 2003 left bank ordinary high-water mark of the Cherokee Chute;

THENCE, N. 00°31' W., along the line between sections 20 and 21, 172.92 feet to the 1897 Meander Corner between sections 20 and 21;

THENCE, N. 00°31' W., along the line between sections 20 and 21, 110.62 feet to the angle point between sections 20 and 21, at the digitized 2003 right bank ordinary high-water mark of the Cherokee Chute in section 20, downstream along said mark in section 20;

THENCE, downstream along aforesaid mark, N. 55°53' W., 4.026 feet;

THENCE, N. 08°07' E., 21.978 feet to the angle point between sections 20 and 21, at the digitized 2003 right bank ordinary high-water mark of the Cherokee Chute in section 20;

THENCE, N. 00°31' W., along the line between sections 20 and 21, 819.72 feet to the angle point between sections 20 and 21, at the digitized 2003 left bank ordinary high-water mark of the Cherokee Chute in section 20, upstream along said mark in section 20;

THENCE, upstream along aforesaid mark, S. 63°24' W., 69.30 feet;

THENCE, S. 74°40' W., 480.48 feet;

THENCE, S. 64°46' W., 759.00 feet;

THENCE, S. 22°33' E., 378.84 feet;

THENCE, S. 09°16' E., 134.64 feet to the angle point at the digitized 2003 of the left bank ordinary high-water mark of the Arkansas River, upstream along said mark;

THENCE, upstream along aforesaid mark, N. 56°56' W., 128.70 feet;

THENCE, N. 83°58' W., 149.16 feet;

THENCE, S. 12°13' W., 123.42 feet;

THENCE, N. 71°43' W., 328.68 feet;

THENCE, N. 37°12' W., 279.84 feet;

THENCE, N. 80°28' W., 165.66 feet;

THENCE, S. 41°31' W., 91.08 feet;

THENCE, N. 67°18' W., 225.72 feet;

THENCE, N. 74°32' W., 252.78 feet:

THENCE, S. 75°19' W., 135.30 feet:

THENCE, N. 60°51' W., 132.66 feet;

THENCE, N. 60°51' W., 332.64 feet;

THENCE, S. 87°44' W., 375.54 feet;

THENCE, S. 81°05' W., 196.68 feet;

THENCE, N. 52°50' W., 258.06 feet;

THENCE, N. 26°12' W., 348.48 feet;

THENCE, N. 40°12' W., 247.50 feet;

THENCE, N. 57°58' W., 591.36 feet;

David J. Page DAVID L PAGE, JR. P.L.S. #2566

3-30-21 DATE SIGNED



THENCE, N. 73°15' W., 31.68 feet to the angle point between sections 17 and 20 at the digitized 2003 of the left bank ordinary high-water mark;

THENCE, S. 88°35' W., along the line between sections 17 and 20, 621.06 feet to the corner of sections 17, 18, 19 and 20;

THENCE, S. 00°19' E., along line between sections 19 and 20, 1917.96 feet to the POINT OF BEGINNING, containing +/- 222.76 acres.

BASIS OF BEARINGS: As shown on the official BLM plat, approved October 2, 2008, referenced to the true meridian.

Meaning and intending to describe the parcel derived from the Official Bureau of Land Management plats and field notes of the Dependent Resurvey and Survey of the Arkansas River Bed approved October 2, 2008. The purpose of this description is to describe the wet bed areas as shown on the plat. This is exclusively for use by the Arkansas Riverbed Authority and the Choctaw, Chickasaw and Cherokee Nations of Oklahoma. Accuracy and acreages defined by the original survey documentation.

Note: See Exhibit "A" enlargement of the official Bureau of Land Management Plat attached

+/- 1.44 Acres

(9.41) (N.88°35'E.)

ADJUSTED

-(S.88°35'W.)

ARKANSAS

(2.34)

97 MC

00

~BASIS OF BEARING~ As shown on the official BLM plat, approved October 2, 2008, referenced to the true meridian.

at 2003 Left Bank OHWM,

thence upstream in section 17;

N.73º15'W., 9.85 AP, sections 17 and 18,

S. 0º19'E. 3.07

N.88°35'E., 9.41

AP, sections 17 and 20, at 2003 Left Bank OHWM, place

±1.44 Acres

Claim Area

Cor. of \$17-\$18-\$19-\$20

Sec. 17

### LEGAL DESCRIPTION EXHIBIT

SECTION 17, TOWNSHIP 10 NORTH, RANGE 26 EAST LEFLORE AND SEQUOYAH COUNTY, STATE OF OKLAHOMA



A parcel of land situated in section 17 of township 10 north, range 26 east, Indian Meridian, LeFlore and Sequoyah County, Oklahoma, being the wet bed acres of section 17, and being more particularly described as follows:

BEGINNING at the angle point of sections 17 and 20., at the digitized 2003 left bank ordinary high-water mark, upstream along said mark in section 17:

THENCE, upstream along aforesaid mark, N. 73°15' W., 650.10 feet to the angle point between sections 17 and 18;

THENCE, S. 00°19' E., along the line between sections 17 and 18, 202.62 feet to the corner of sections 17, 18, 19 and 20;

THENCE, N. 88°35' E., along the line between sections 17 and 22, 621.06 feet to the POINT OF BEGINNING, containing +/-1.44 acres.

BASIS OF BEARINGS: As shown on the official BLM plat, approved October 8, 2008, referenced to the true meridian.

Meaning and intending to describe the parcel derived from the Official Bureau of Land Management plats and field notes of the Dependent Resurvey and Survey of the Arkansas River Bed approved October 8, 2008. The purpose of this description is to describe the wet bed areas as shown on the plat. This is exclusively for use by the Arkansas Riverbed Authority and the Choctaw, Chickasaw and Cherokee Nations of Oklahoma. Accuracy and acreages defined by the original survey documentation.

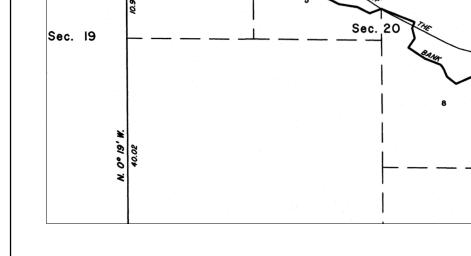
Note: See Exhibit "A" enlargement of the official Bureau of Land Management Plat attached.

David L. Page, Jr. (3/30/21) LS #1566





LOCATION MAP




#### SURVEYOR'S SPECIAL NOTE:

Sec. 18

Continued on Sheet No. 8

. MEANING AND INTENDING TO DESCRIBE THE PARCEL DERIVED FROM THE OFFICIAL BUREAU OF LAND MANAGEMENT PLATS AND FIELDNOTES OF THE DEPENDENT RESURVEY AND SURVEY OF THE ARKANSAS RIVER BED APPROVED OCTOBER 2, 2008. THE PURPOSE OF THIS DESCRIPTION IS TO DESCRIBE THE WET BED AREAS AS SHOWN ON THE PLAT. THIS IS EXCLUSIVELY FOR USE BY THE ARKANSAS RIVERBED AUTHORITY AND THE CHOCTAW, CHICKASAW AND CHEROKEE NATIONS OF OKLAHOMA. ACCURACY AND ACREAGES DEFINED BY THE ORIGINAL SURVEY DOCUMENTATION

2. THIS IS NOT A BOUNDARY SURVEY AND IS NOT INTENDED TO BE USED AS A BOUNDARY SURVEY. NO FIELD WORK HAS BEEN DONE AND NO MONUMENTS HAVE BEEN VERIFIED.

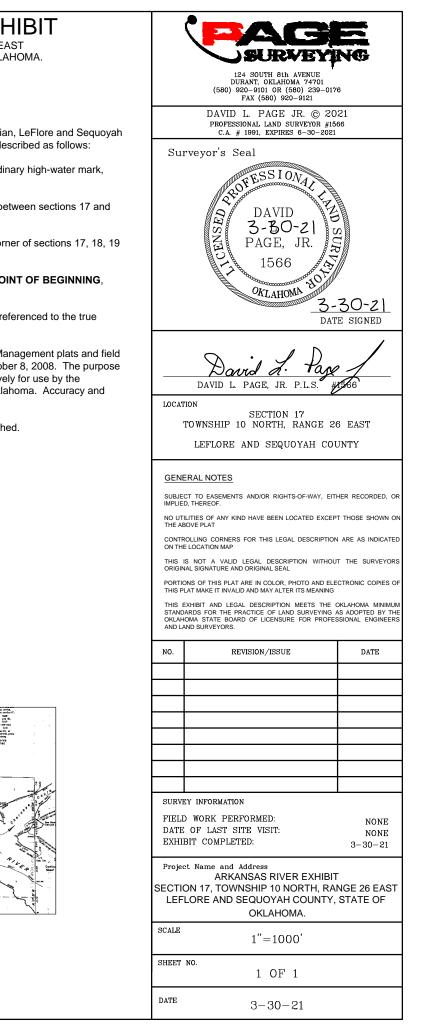


PILEP"

ec. Cor.

Contin Sheet





A parcel of land situated in section 17 of township 10 north, range 26 east, Indian Meridian, LeFlore and Sequoyah County, Oklahoma, being the wet bed acres of section 17, and being more particularly described as follows:

**BEGINNING** at the angle point of sections 17 and 20., at the digitized 2003 left bank ordinary high-water mark, upstream along said mark in section 17;

**THENCE**, upstream along aforesaid mark, N. 73°15' W., 650.10 feet to the angle point between sections 17 and 18;

**THENCE**, S. 00°19' E., along the line between sections 17 and 18, 202.62 feet to the corner of sections 17, 18, 19 and 20;

THENCE, N. 88°35' E., along the line between sections 17 and 22, 621.06 feet to the **POINT OF BEGINNING**, containing +/-1.44 acres.

**BASIS OF BEARINGS:** As shown on the official BLM plat, approved October 8, 2008, referenced to the true meridian.

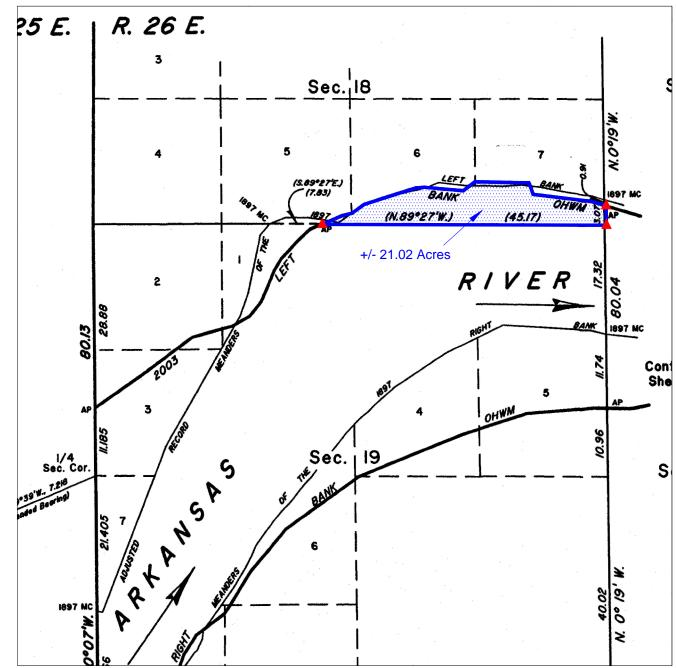
Meaning and intending to describe the parcel derived from the Official Bureau of Land Management plats and field notes of the Dependent Resurvey and Survey of the Arkansas River Bed approved October 8, 2008. The purpose of this description is to describe the wet bed areas as shown on the plat. This is exclusively for use by the Arkansas Riverbed Authority and the Choctaw, Chickasaw and Cherokee Nations of Oklahoma. Accuracy and acreages defined by the original survey documentation.

Note: See Exhibit "A" enlargement of the official Bureau of Land Management Plat attached.

David J. Page -DAVID L PAGE, JR. P.L.S. #250 30-2 DATE SIGNED

DAVID DAVID BAVID DAVID DAVIDA

~BASIS OF BEARING~ As shown on the official BLM plat, approved October 2, 2008, referenced to the true meridian.

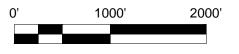


#### SURVEYOR'S SPECIAL NOTE:

. MEANING AND INTENDING TO DESCRIBE THE PARCEL DERIVED FROM THE OFFICIAL BUREAU OF LAND MANAGEMENT PLATS AND FIELDNOTES OF THE DEPENDENT RESURVEY AND SURVEY OF THE ARKANSAS RIVER BED APPROVED OCTOBER 2, 2008. THE PURPOSE OF THIS DESCRIPTION IS TO DESCRIBE THE WET BED AREAS AS SHOWN ON THE PLAT. THIS IS EXCLUSIVELY FOR USE BY THE ARKANSAS RIVERBED AUTHORITY AND THE CHOCTAW, CHICKASAW AND CHEROKEE NATIONS OF OKLAHOMA. ACCURACY AND ACREAGES DEFINED BY THE ORIGINAL SURVEY DOCUMENTATION

2. THIS IS NOT A BOUNDARY SURVEY AND IS NOT INTENDED TO BE USED AS A BOUNDARY SURVEY. NO FIELD WORK HAS BEEN DONE AND NO MONUMENTS HAVE BEEN VERIFIED.





### LEGAL DESCRIPTION EXHIBIT

SECTION 18, TOWNSHIP 10 NORTH, RANGE 26 EAST LEFLORE AND SEQUOYAH COUNTY, STATE OF OKLAHOMA

#### LEGAL DESCRIPTION

A parcel of land situated in section 18 of township 10 north, range 26 east, Indian Meridian, LeFlore and Sequoyah County, Oklahoma, being the wet bed acres of section 18, and being more particularly described as follows:

BEGINNING at the angle point of sections 17 and 18, at the digitized 2003 left bank ordinary high-water mark, upstream along said mark in section 18;

THENCE, upstream along aforesaid mark, N. 73°15' W., 29.70 feet;

THENCE, N. 73°15' W., 132.00 feet;

THENCE, N. 82°45' W., 617.76 feet;

THENCE, N. 19°14' W., 127.38 feet;

THENCE, N. 88°23' W., 567.60 feet;

THENCE, S. 53°19' W., 64.68 feet;

THENCE, S. 53°05' W., 89.10 feet;

THENCE, N. 84°40' W., 405.90 feet;

THENCE, S. 86°53' W., 90.42 feet;

THENCE, S. 72°46' W., 567.60 feet;

THENCE, S. 54°33' W., 162.36 feet;

THENCE, S. 76°05' W., 106.92 feet;

THENCE, S. 67°10' W., 225.06 feet to the angle point between sections 18 and 19 at the digitized 2003 left bank ordinary high-water mark;

THENCE, S. 89°27' E., along the line between sections 19 and 20, 2981.22 feet to the corner of sections 17, 18, 19 and 20;

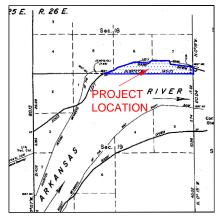
THENCE, N. 0°19' W., along line between sections 17 and 18, 202.62 feet to the POINT OF BEGINNING, containing +/- 21.02 acres

BASIS OF BEARINGS: As shown on the official BLM plat, approved October 2, 2008, referenced to the true meridian.

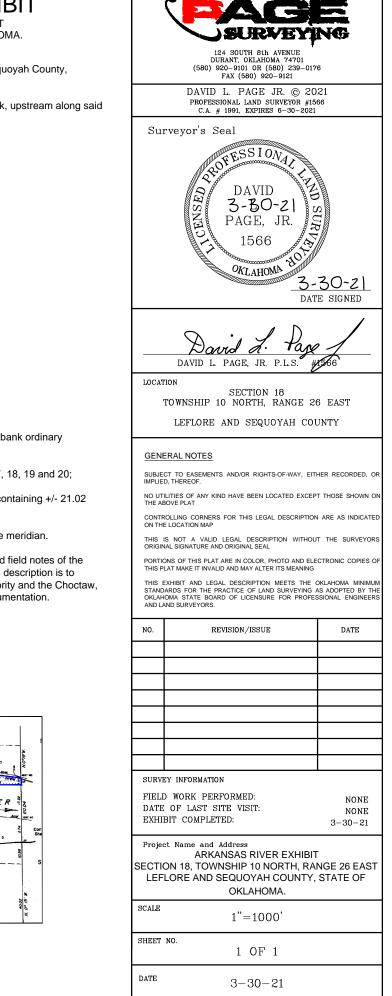
Meaning and intending to describe the parcel derived from the Official Bureau of Land Management plats and field notes of the Dependent Resurvey and Survey of the Arkansas River Bed approved October 2, 2008. The purpose of this description is to describe the wet bed areas as shown on the plat. This is exclusively for use by the Arkansas Riverbed Authority and the Choctaw, Chickasaw and Cherokee Nations of Oklahoma. Accuracy and acreages defined by the original survey documentation.

Note: See Exhibit "A" enlargement of the official Bureau of Land Management Plat attached.

David L. Page, Jr. (3/30/21) LS #1566



LOCATION MAP



A parcel of land situated in section 18 of township 10 north, range 26 east, Indian Meridian, LeFlore and Sequoyah County, Oklahoma, being the wet bed acres of section 18, and being more particularly described as follows:

**BEGINNING** at the angle point of sections 17 and 18, at the digitized 2003 left bank ordinary high-water mark, upstream along said mark in section 18;

THENCE, upstream along aforesaid mark, N. 73°15' W., 29.70 feet;

THENCE, N. 73°15' W., 132.00 feet;

THENCE, N. 82°45' W., 617.76 feet;

THENCE, N. 19°14' W., 127.38 feet;

THENCE, N. 88°23' W., 567.60 feet;

**THENCE,** S. 53°19' W., 64.68 feet;

THENCE, S. 53°05' W., 89.10 feet;

THENCE, N. 84°40' W., 405.90 feet;

THENCE, S. 86°53' W., 90.42 feet;

**THENCE,** S. 72°46' W., 567.60 feet;

THENCE, S. 54°33' W., 162.36 feet;

THENCE, S. 76°05' W., 106.92 feet;

**THENCE,** S. 67°10' W., 225.06 feet to the angle point between sections 18 and 19 at the digitized 2003 left bank ordinary high-water mark;

THENCE, S. 89°27' E., along the line between sections 19 and 20, 2981.22 feet to the corner of sections 17, 18, 19 and 20;

THENCE, N. 0°19' W., along line between sections 17 and 18, 202.62 feet to the **POINT OF BEGINNING**, containing +/- 21.02 acres.

BASIS OF BEARINGS: As shown on the official BLM plat, approved October 2, 2008, referenced to the true meridian.

Meaning and intending to describe the parcel derived from the Official Bureau of Land Management plats and field notes of the Dependent Resurvey and Survey of the Arkansas River Bed approved October 2, 2008. The purpose of this description is to describe the wet bed areas as shown on the plat. This is exclusively for use by the Arkansas Riverbed Authority and the Choctaw, Chickasaw and Cherokee Nations of Oklahoma. Accuracy and acreages defined by the original survey documentation.

Note: See Exhibit "A" enlargement of the official Bureau of Land Management Plat attached.

David L.

DAVID L. PAGE, JR. P.L.S.

30-2 DATE SIGNED





#### ~BASIS OF BEARING~ As shown on the official BLM plat, approved October 2, 2008, referenced to the true meridian.



SECTION 19, TOWNSHIP 10 NORTH, RANGE 26 EAST LEFLORE AND SEQUOYAH COUNTY, STATE OF OKLAHOMA

#### LEGAL DESCRIPTION:

A parcel of land situated in section 19 of township 10 north, range 26 east, Indian Meridian, LeFlore and Sequoyah County, Oklahoma, being the wet bed acres of section 19, and being more particularly described as follows:

BEGINNING at the angle point of sections 18 and 19, at the digitized 2003 left bank ordinary high-water mark, upstream along said mark in section 19;

THENCE, upstream along aforesaid mark, S. 67°10' W., 133.32 feet;

THENCE, S. 46°55' W., 173.58 feet;
THENCE, S. 43°17' W., 261.36 feet;
THENCE, S. 31°00' W., 140.58 feet;
THENCE, S. 23°23' W., 355.08 feet;
THENCE, S. 38°27' W., 194.04 feet;
THENCE, S. 60°23' W., 209.88 feet;
THENCE, S. 74°41' W., 108.24 feet;
THENCE, S. 74°41' W., 326.04 feet;
THENCE, S. 53°27' W., 217.80 feet;
THENCE, S. 53°27' W., 423.06 feet;
THENCE, S. $55^{\circ}07'$ W., $587.40$ feet to the angle point between sections 19 a
THENCE, S. 00°07' E., along the line between section 19 and 24, 3382.50 fe

THENCE, S. 00°07' E., along the line between section 19 and 24, 3382.50 feet to the corner of sections 19, 24, 25 and 30;

THENCE, S. 88°57' E., along the line between sections 19 and 30, 1170.84 feet to the 1897 Meander Corner between sections 19 and 30;

THENCE, S. 89°49' E., 25.74 feet to the angle point between sections 19 and 30, at the digitized 2003 right bank ordinary high-water mark, downstream along said mark in section 19:

THENCE, downstream along aforesaid mark, N. 51°09' W., 3.30 feet;

THENCE, N. 51°09' W., 97.68 feet;

THENCE, N. 40°14' W., 545.16 feet; THENCE, N. 19°46' E., 333.96 feet; THENCE, N. 33°07' E., 242.22 feet; THENCE, N. 53°00' E., 370.92 feet; THENCE, N. 34°13' E., 108.24 feet: THENCE, N 31°29' F 405 24 feet THENCE, N. 40°32' E., 584.76 feet; THENCE, N. 54°24' E., 891.00 feet; THENCE, N. 54°24' E., 51,48 feet THENCE, N. 68°12' E., 1159.62 feet; THENCE, N. 72°16' E., 190.74 feet; THENCE, N. 72°16' E., 524,70 feet: THENCE, N. 85°20' E., 705.54 feet;



THENCE, S. 89°01' E., 133.98 feet;

THENCE, S. 89°01' E., 24.42 feet to the angle point between sections 19 and 20, at the digitized 2003 right bank ordinary high-water mark;

THENCE, N. 00°19' W., along line between sections 19 and 20, 1917.96 feet;

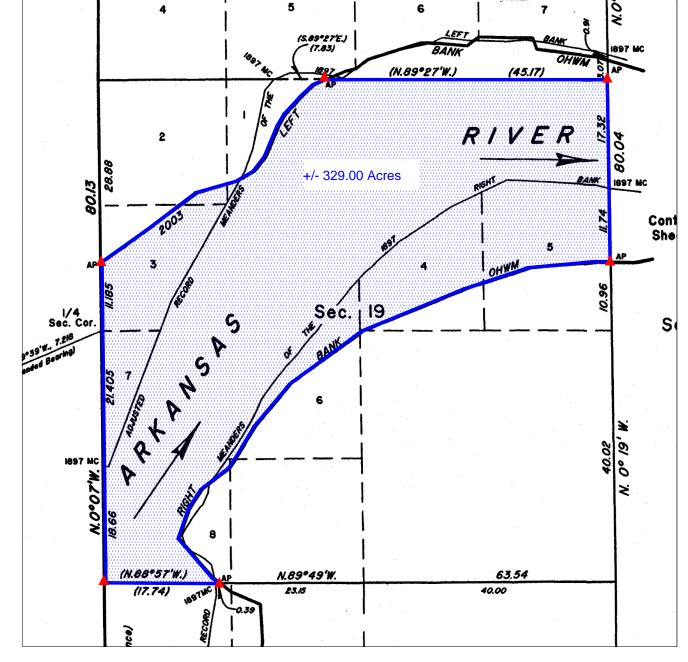
THENCE, N. 89°27' W., along line between sections 19 and 30, 2981.22 feet to the POINT OF BEGINNING, containing +/- 329.00 acres.

BASIS OF BEARINGS: As shown on the official BLM plat, approved October 2, 2008, referenced to the true meridian.

Meaning and intending to describe the parcel derived from the Official Bureau of Land Management plats and field notes of the Dependent Resurvey and Survey of the Arkansas River Bed approved October 2, 2008. The purpose of this description is to describe the wet bed areas as shown on the plat. This is exclusively for use by the Arkansas Riverbed Authority and the Choctaw, Chickasaw and Cherokee Nations of Oklahoma. Accuracy and acreages defined by the original survey documentation.

Note: See Exhibit "A" enlargement of the official Bureau of Land Management Plat attached.

David L. Page, Jr. (3/30/21) LS #1566

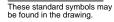


#### SURVEYOR'S SPECIAL NOTE:

. MEANING AND INTENDING TO DESCRIBE THE PARCEL DERIVED FROM THE OFFICIAL BUREAU OF LAND MANAGEMENT PLATS AND FIELDNOTES OF THE DEPENDENT RESURVEY AND SURVEY OF THE ARKANSAS RIVER BED APPROVED OCTOBER 2, 2008. THE PURPOSE OF THIS DESCRIPTION IS TO DESCRIBE THE WET BED AREAS AS SHOWN ON THE PLAT. THIS IS EXCLUSIVELY FOR USE BY THE ARKANSAS RIVERBED AUTHORITY AND THE CHOCTAW, CHICKASAW AND CHEROKEE NATIONS OF OKLAHOMA. ACCURACY AND ACREAGES DEFINED BY THE ORIGINAL SURVEY DOCUMENTATION


2. THIS IS NOT A BOUNDARY SURVEY AND IS NOT INTENDED TO BE USED AS A BOUNDARY SURVEY. NO FIELD WORK HAS BEEN DONE AND NO MONUMENTS HAVE BEEN VERIFIED.



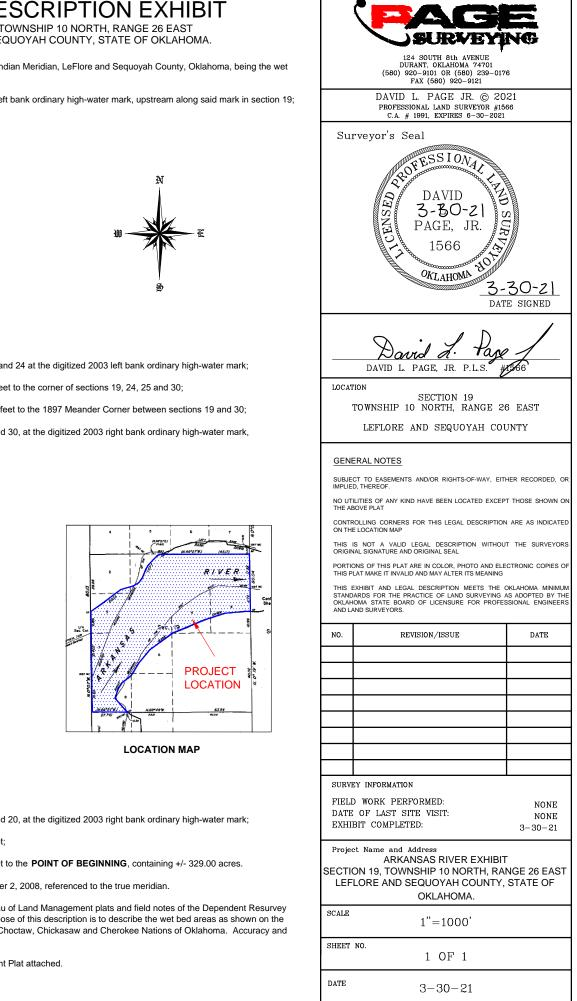


- CALCULATED AREA LIMITS
- CALCULATED CORNER





LOCATION MAP



noren un RIVER PROJECT LOCATION

A parcel of land situated in section 19 of township 10 north, range 26 east, Indian Meridian, LeFlore and Sequoyah County, Oklahoma, being the wet bed acres of section 19, and being more particularly described as follows:

BEGINNING at the angle point of sections 18 and 19, at the digitized 2003 left bank ordinary high-water mark, upstream along said mark in section 19;

THENCE, upstream along aforesaid mark, S. 67°10' W., 133.32 feet;

THENCE, S. 46°55' W., 173.58 feet;

THENCE, S. 43°17' W., 261.36 feet;

THENCE, S. 31°00' W., 140.58 feet;

THENCE, S. 23°23' W., 355.08 feet;

THENCE, S. 38°27' W., 194.04 feet;

THENCE, S. 60°23' W., 209.88 feet;

THENCE, S. 74°41' W., 108.24 feet;

THENCE, S. 74°41' W., 326.04 feet;

THENCE, S. 53°27' W., 217.80 feet;

THENCE, S. 53°27' W., 423.06 feet;

THENCE, S. 55°07' W., 587.40 feet to the angle point between sections 19 and 24 at the digitized 2003 left bank ordinary high-water mark;

THENCE, S. 00°07' E., along the line between section 19 and 24, 3382.50 feet to the corner of sections 19, 24, 25 and 30;

THENCE, S. 88°57' E., along the line between sections 19 and 30, 1170.84 feet to the 1897 Meander Corner between sections 19 and 30;

THENCE, S. 89°49' E., 25.74 feet to the angle point between sections 19 and 30, at the digitized 2003 right bank ordinary high-water mark, downstream along said mark in section 19;

THENCE, downstream along aforesaid mark, N. 51°09' W., 3.30 feet;

THENCE, N. 51°09' W., 97.68 feet;

THENCE, N. 40°14' W., 545.16 feet;

THENCE, N. 19°46' E., 333.96 feet;

THENCE, N. 33°07' E., 242.22 feet;

THENCE, N. 53°00' E., 370.92 feet;

THENCE, N. 34°13' E., 108.24 feet;

THENCE, N. 31°29' E., 405.24 feet;

THENCE, N. 40°32' E., 584.76 feet;

THENCE, N. 54°24' E., 891.00 feet;

THENCE, N. 54°24' E., 51.48 feet;

THENCE, N. 68°12' E., 1159.62 feet;

THENCE, N. 72°16' E., 190.74 feet;

THENCE, N. 72°16' E., 524.70 feet;

THENCE, N. 85°20' E., 705.54 feet;

THENCE, S. 89°01' E., 133.98 feet;

THENCE, S. 89°01' E., 24.42 feet to the angle point between sections 19 and 20, at the digitized 2003 right bank ordinary high-water mark;

THENCE, N. 00°19' W., along line between sections 19 and 20, 1917.96 feet;

THENCE, N. 89°27' W., along line between sections 19 and 30, 2981.22 feet to the POINT OF BEGINNING, containing +/- 329.00 acres.

BASIS OF BEARINGS: As shown on the official BLM plat, approved October 2, 2008, referenced to the true meridian.

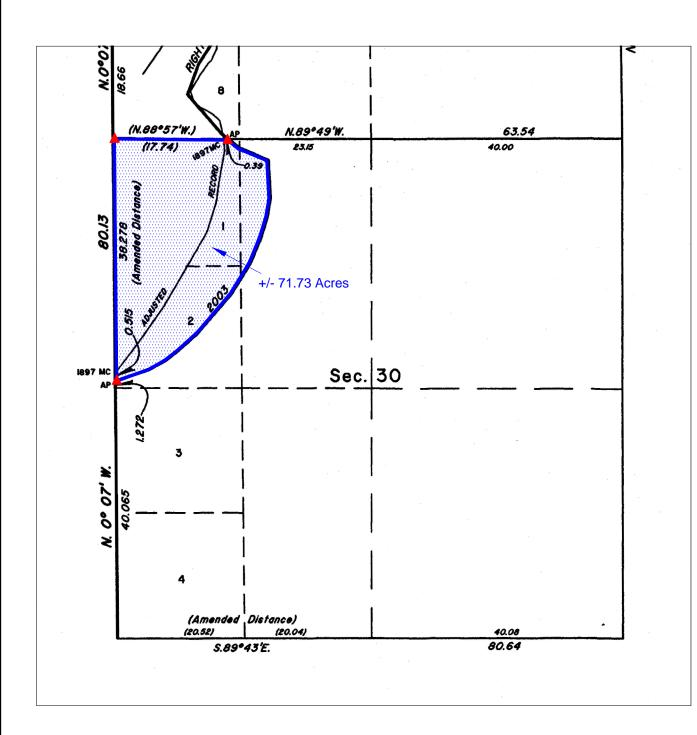
Meaning and intending to describe the parcel derived from the Official Bureau of Land Management plats and field notes of the Dependent Resurvey and Survey of the Arkansas River Bed approved October 2, 2008. The purpose of this description is to describe the wet bed areas as shown on the plat. This is exclusively for use by the Arkansas Riverbed Authority and the Choctaw, Chickasaw and Cherokee Nations of Oklahoma. Accuracy and acreages defined by the original survey documentation.

Note: See Exhibit "A" enlargement of the official Bureau of Land Management Plat attached.

DAVID L PAGE, JR. P.L.S. #1 DATE SIGNED



**~BASIS OF BEARING~** As shown on the official BLM plat, approved October 2, 2008, referenced to the true meridian.

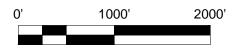


#### SURVEYOR'S SPECIAL NOTE:

1. MEANING AND INTENDING TO DESCRIBE THE PARCEL DERIVED FROM THE OFFICIAL BUREAU OF LAND MANAGEMENT PLATS AND FIELDNOTES OF THE DEPENDENT RESURVEY AND SURVEY OF THE ARKANSAS RIVER BED APPROVED OCTOBER 2, 2008. THE PURPOSE OF THIS DESCRIPTION IS TO DESCRIBE THE WET BED AREAS AS SHOWN ON THE PLAT. THIS IS EXCLUSIVELY FOR USE BY THE ARKANSAS RIVERBED AUTHORITY AND THE CHOCTAW, CHICKASAW AND CHEROKEE NATIONS OF OKLAHOMA. ACCURACY AND ACREAGES DEFINED BY THE ORIGINAL SURVEY DOCUMENTATION.

2. THIS IS NOT A BOUNDARY SURVEY AND IS NOT INTENDED TO BE USED AS A BOUNDARY SURVEY. NO FIELD WORK HAS BEEN DONE AND NO MONUMENTS HAVE BEEN VERIFIED.





#### LEGAL DESCRIPTION EXHIBIT SECTION 30. TOWNSHIP 10 NORTH, RANGE 26 EAST

LEFLORE AND SEQUOYAH COUNTY, STATE OF OKLAHOMA

#### LEGAL DESCRIPTION:

A parcel of land situated in section 30 of township 10 north, range 26 east, Indian Meridian, LeFlore and Sequoyah County, Oklahoma, being the wet bed acres of section 30, and being more particularly described as follows:

**BEGINNING** at the angle point of sections 19 and 30, at the digitized 2003 right bank ordinary high-water mark, upstream along said mark in section 30;

THENCE, upstream along aforesaid mark, S. 51°09' E., 145.20 feet;

THENCE, S. 66°48' E., 330.00 feet;

THENCE, S. 02°39' E., 405.24 feet;

THENCE, S. 10°08' W., 199.32 feet;

THENCE, S. 17°35' W., 234.96 feet;

THENCE, S. 22°51' W., 281.82 feet;

THENCE, S. 32°09' W., 194.70 feet;

THENCE, S. 32°09' W., 188.76 feet:

THENCE, S. 40°54' W., 533.28 feet;

THENCE, S. 48°16' W., 290.40 feet;

THENCE, S. 52°26' W., 166.98 feet;

THENCE, S. 61°10' W., 198.66 feet;

**THENCE**, S. 71°02' W., 353.76 feet to the angle point of sections 25 and 30, at the digitized 2003 right bank ordinary high-water mark;

THENCE, N. 00°07' W., along the line between sections 25 and 30, 2560.338 feet to the corner of sections 19, 24, 25 and 30;

**THENCE**, S. 88°57' E., along the line between sections 19 and 30, 1170.84 feet to the 1897 Meander Corner between sections 19 and 30;


THENCE, S. 89°49' E., along the line between sections 19 and 30, 25.74 feet to the POINT OF BEGINNING, containing +/- 71.73 acres.

BASIS OF BEARINGS: As shown on the official BLM plat, approved October 2, 2008, referenced to the true meridian.

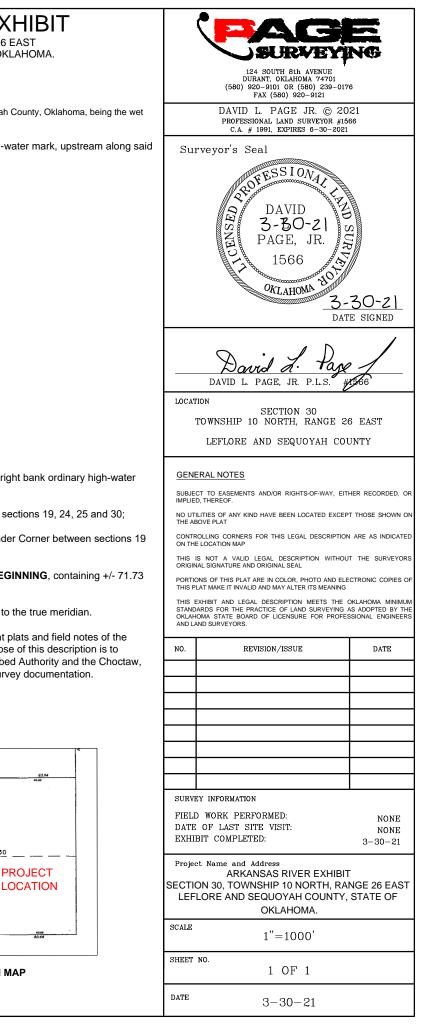
Meaning and intending to describe the parcel derived from the Official Bureau of Land Management plats and field notes of the Dependent Resurvey and Survey of the Arkansas River Bed approved October 2, 2008. The purpose of this description is to describe the wet bed areas as shown on the plat. This is exclusively for use by the Arkansas Riverbed Authority and the Choctaw, Chickasaw and Cherokee Nations of Oklahoma. Accuracy and acreages defined by the original survey documentation.

Note: See Exhibit "A" enlargement of the official Bureau of Land Management Plat attached.





LOCATION MAP



A parcel of land situated in section 30 of township 10 north, range 26 east, Indian Meridian, LeFlore and Sequoyah County, Oklahoma, being the wet bed acres of section 30, and being more particularly described as follows:

BEGINNING at the angle point of sections 19 and 30, at the digitized 2003 right bank ordinary high-water mark, upstream along said mark in section 30;

THENCE, upstream along aforesaid mark, S. 51°09' E., 145.20 feet;

THENCE, S. 66°48' E., 330.00 feet;

THENCE, S. 02°39' E., 405.24 feet;

THENCE, S. 10°08' W., 199.32 feet;

THENCE, S. 17°35' W., 234.96 feet;

THENCE, S. 22°51' W., 281.82 feet;

THENCE, S. 32°09' W., 194.70 feet;

THENCE, S. 32°09' W., 188.76 feet;

THENCE, S. 40°54' W., 533.28 feet;

THENCE, S. 48°16' W., 290.40 feet;

THENCE, S. 52°26' W., 166.98 feet;

THENCE, S. 61°10' W., 198.66 feet;

THENCE, S. 71°02' W., 353.76 feet to the angle point of sections 25 and 30, at the digitized 2003 right bank ordinary high-water mark;

THENCE, N. 00°07' W., along the line between sections 25 and 30, 2560.338 feet to the corner of sections 19, 24, 25 and 30;

THENCE, S. 88°57' E., along the line between sections 19 and 30, 1170.84 feet to the 1897 Meander Corner between sections 19 and 30;

THENCE, S. 89°49' E., along the line between sections 19 and 30, 25.74 feet to the POINT OF BEGINNING, containing +/- 71.73 acres.

BASIS OF BEARINGS: As shown on the official BLM plat, approved October 2, 2008, referenced to the true meridian.

Meaning and intending to describe the parcel derived from the Official Bureau of Land Management plats and field notes of the Dependent Resurvey and Survey of the Arkansas River Bed approved October 2, 2008. The purpose of this description is to describe the wet bed areas as shown on the plat. This is exclusively for use by the Arkansas Riverbed Authority and the Choctaw, Chickasaw and Cherokee Nations of Oklahoma. Accuracy and acreages defined by the original survey documentation.

Note: See Exhibit "A" enlargement of the official Bureau of Land Management Plat attached.

David A. Page / DAVID L PAGE, JR. P.L.S. #2566 3-30-2

DATE SIGNED

