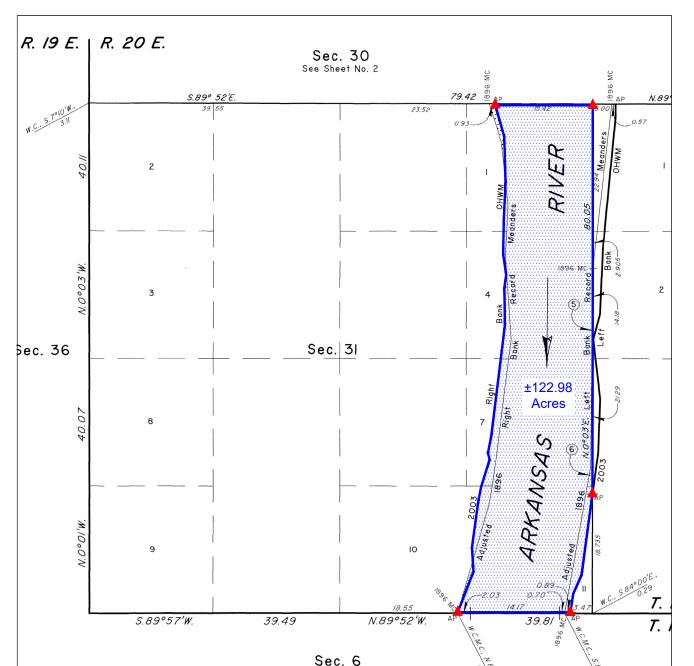
~BASIS OF BEARING~

As shown on the official BLM plat, approved September 28, 2012, referenced to the true

LEGAL DESCRIPTION EXHIBIT

SECTION 31, TOWNSHIP 15 NORTH, RANGE 20 EAST MUSKOGEE COUNTY, STATE OF OKLAHOMA.



LEGAL DESCRIPTION:

A parcel of land situated in section 31 of township 15 north, range 20 east, Indian Meridian, Muskogee County, Oklahoma, being the wet bed acres of section 31, and being more particularly described as follows:

BEGINNING at the angle point of section 31 of township 15N and section 6 of township 14N, at the digitized 2003 right bank ordinary high-water mark, upstream along said mark in

THENCE, upstream along aforesaid mark, N. 21°25' E., 453.42 feet:

THENCE, N. 03°38' W., 121.44 feet to the Adjusted 1896 Right Bank Record Meanders;

THENCE. N. 03°38' W., 133,32 feet:

THENCE, N. 07°45' E., 487.74 feet;

THENCE, N. 11°18' E., 149.82 feet;

THENCE, N. 17°22' E., 297.00 feet;

THENCE, N. 14°34' W., 71.94 feet;

THENCE, N. 11°18' E., 172.26 feet;

THENCE, N. 07°03' E., 1168.20 feet;

THENCE, N. 00°47' W., 393.36 feet; **THENCE**, N. 08°09' E., 131.34 feet;

THENCE, N. 08°11' W., 221.10 feet;

THENCE, N. 01°00' E., 353.10 feet;

THENCE, N. 02°48' E., 390.06 feet to the Adjusted 1896 Right Bank Record Meanders;

THENCE. N. 01°41' W., 480.48 feet:

THENCE, N. 16°03' W., 343.20 feet to the angle point of sections 31 and 30, at the digitized 2003 right bank ordinary high-water mark;

THENCE, S. 89°52' E., along the line between sections 31 and 30, 1017.72 feet to the corner of sections 29, 30, 31, and 32 of township 15 north, range 20 east;

LEGAL DESCRIPTION CONTINUED:

THENCE, S. 00°03' W., along the line between sections 31 and 32, 1705.77 feet to the 1896 Adjusted Left Bank Record

THENCE, S. 00°03' W., continuing along the line between sections 31 and 32, 2341.02 feet to the digitized 2003 left bank ordinary high-water mark;

THENCE, downstream along aforesaid mark, S. 07°41' W., 853.38 feet;

THENCE, S. 24°08' W., 209.88 feet;

THENCE, S. 08°40' W., 201.30 feet to the angle point of section 6 of township 14 north, range 20 east and section 31 of township 15 north, range 20 east, at the digitized 2003 left bank ordinary high-water mark;

THENCE, N. 89°52' W., along the line between section 31 of township 20 north, range 20 east and section 6 of township 19 north, range 20 east, 58.74 feet to the Adjusted 1896 Right Bank Record Meanders:

THENCE, N. 89°52' W., continuing along the line between sections 31 and 6, 1115.40 feet to the POINT OF BEGINNING, containing ±122.98 acres.

BASIS OF BEARINGS: As shown on the official BLM plat, approved September 28, 2012, referenced to the true meridian

Meaning and intending to describe the parcel derived from the Official Bureau of Land Management plats and field notes of the Dependent Resurvey and Survey of the Arkansas River Bed approved September 28, 2012. The purpose of this description is to describe the wet bed areas as shown on the plat. This is exclusively for use by the Arkansas Riverbed Authority and the Cherokee Nation of Oklahoma. Accuracy and acreages defined by the original survey documentation.

Note: See Exhibit "A" enlargement of the official Bureau of Land Management Plat attached.

> David L. Page, Jr. (6/30/23) LS #1566

19 E. | R. 20 E Sec. 30 See Sheet No. 2 **PROJECT** LOCATION

LOCATION MAP

319 N. 3rd AVENUE DURANT, OKLAHOMA 74701 (580) 920-9101 OR (580) 239-0176 FAX (580) 920-9121

DAVID L. PAGE JR. © 2023 PROFESSIONAL LAND SURVEYOR #1566 C.A. # 1991, EXPIRES 6-30-2025

Surveyor's Seal



DAVID L. PAGE, JR. P.L.S.

LOCATION

SECTION 31 TOWNSHIP 15 NORTH, RANGE 20 EAST

MUSKOGEE COUNTY

GENERAL NOTES

SUBJECT TO EASEMENTS AND/OR RIGHTS-OF-WAY, EITHER RECORDED, OF

NO UTILITIES OF ANY KIND HAVE BEEN LOCATED EXCEPT THOSE SHOWN OF THE ABOVE PLAT

CONTROLLING CORNERS FOR THIS LEGAL DESCRIPTION ARE AS INDICATED

THIS IS NOT A VALID LEGAL DESCRIPTION WITHOUT THE SURVEYORS ORIGINAL SIGNATURE AND ORIGINAL SEAL

PORTIONS OF THIS PLAT ARE IN COLOR, PHOTO AND ELECTRONIC COPIES OF THIS PLAT MAKE IT INVALID AND MAY ALTER ITS MEANING

THIS EXHIBIT AND LEGAL DESCRIPTION MEETS THE OKLAHOMA MINIMUM STANDARDS FOR THE PRACTICE OF LAND SURVEYING AS ADOPTED BY THE OKLAHOMA STATE BOARD OF LICENSURE FOR PROFESSIONAL ENGINEERS AND LAND SURVEYORS.

NO.	REVISION/ISSUE	DATE

SURVEY INFORMATION

FIELD WORK PERFORMED: DATE OF LAST SITE VISIT: EXHIBIT COMPLETED:

NONE 6-30-23

NONE


Project Name and Address

ARKANSAS RIVER EXHIBIT SECTION 31, TOWNSHIP 15 NORTH, RANGE 20 EAST MUSKOGEE COUNTY, STATE OF OKLAHOMA.

SCALE 1"=1000 SHEET NO. 1 OF 1 DATE 6 - 30 - 23

SURVEYOR'S SPECIAL NOTE:

- 1. MEANING AND INTENDING TO DESCRIBE THE PARCEL DERIVED FROM THE OFFICIAL BUREAU OF LAND MANAGEMENT PLATS AND FIELDNOTES OF THE DEPENDENT RESURVEY AND SURVEY OF THE ARKANSAS RIVER BED APPROVED SEPTEMBER 28, 2012. THE PURPOSE OF THIS DESCRIPTION IS TO DESCRIBE THE WET BED AREAS AS SHOWN ON THE PLAT. THIS IS EXCLUSIVELY FOR USE BY THE ARKANSAS RIVERBED AUTHORITY AND THE CHEROKEE NATION OF OKLAHOMA. ACCURACY AND ACREAGES DEFINED BY THE ORIGINAL SURVEY DOCUMENTATION.
- 2. THIS IS NOT A BOUNDARY SURVEY AND IS NOT INTENDED TO BE USED AS A BOUNDARY SURVEY. NO FIELD WORK HAS BEEN DONE AND NO MONUMENTS HAVE BEEN VERIFIED.





A parcel of land situated in section 31 of township 15 north, range 20 east, Indian Meridian, Muskogee County, Oklahoma, being the wet bed acres of section 31, and being more particularly described as follows:

BEGINNING at the angle point of section 31 of township 15N and section 6 of township 14N, at the digitized 2003 right bank ordinary high-water mark, upstream along said mark in section 31;

THENCE, upstream along aforesaid mark, N. 21°25' E., 453.42 feet;

THENCE, N. 03°38' W., 121.44 feet to the Adjusted 1896 Right Bank Record Meanders;

THENCE, N. 03°38' W., 133.32 feet;

THENCE, N. 07°45' E., 487.74 feet;

THENCE, N. 11°18' E., 149.82 feet;

THENCE, N. 17°22' E., 297.00 feet;

THENCE, N. 14°34' W., 71.94 feet;

THENCE, N. 11°18' E., 172.26 feet;

THENCE, N. 07°03' E., 1168.20 feet;

THENCE, N. 00°47' W., 393.36 feet;

THENCE, N. 08°09' E., 131.34 feet;

THENCE, N. 08°11' W., 221.10 feet;

THENCE, N. 01°00' E., 353.10 feet;

THENCE, N. 02°48' E., 390.06 feet to the Adjusted 1896 Right Bank Record Meanders;

THENCE, N. 01°41' W., 480.48 feet;

THENCE, N. 16°03' W., 343.20 feet to the angle point of sections 31 and 30, at the digitized 2003 right bank ordinary high-water mark;

THENCE, S. 89°52' E., along the line between sections 31 and 30, 1017.72 feet to the corner of sections 29, 30, 31, and 32 of township 15 north, range 20 east;

LEGAL DESCRIPTION CONTINUED:

THENCE, S. 00°03' W., along the line between sections 31 and 32, 1705.77 feet to the 1896 Adjusted Left Bank Record Meanders;

THENCE, S. 00°03' W., continuing along the line between sections 31 and 32, 2341.02 feet to the digitized 2003 left bank ordinary high-water mark;

THENCE, downstream along aforesaid mark, S. 07°41' W., 853.38 feet;

THENCE, S. 24°08' W., 209.88 feet;

THENCE, S. 08°40' W., 201.30 feet to the angle point of section 6 of township 14 north, range 20 east and section 31 of township 15 north, range 20 east, at the digitized 2003 left bank ordinary high-water mark;

THENCE, N. 89°52' W., along the line between section 31 of township 20 north, range 20 east and section 6 of township 19 north, range 20 east, 58.74 feet to the Adjusted 1896 Right Bank Record Meanders;

THENCE, N. 89°52' W., continuing along the line between sections 31 and 6, 1115.40 feet to the POINT OF BEGINNING, containing ±122.98 acres.

BASIS OF BEARINGS: As shown on the official BLM plat, approved September 28, 2012, referenced to the true meridian.

Meaning and intending to describe the parcel derived from the Official Bureau of Land Management plats and field notes of the Dependent Resurvey and Survey of the Arkansas River Bed approved September 28, 2012. The purpose of this description is to describe the wet bed areas as shown on the plat. This is exclusively for use by the Arkansas Riverbed Authority and the Cherokee Nation of Oklahoma. Accuracy and acreages defined by the original survey documentation.

Note: See Exhibit "A" enlargement of the official Bureau of Land Management Plat attached.

David L. Page, Jr. (6/30/23) LS #1566

SSIONA

OKLAHOMA

David d. Page 6-30-DAVID L. PAGE, JR. P.L.S. #5566 DATE SIGN

DAVID 6-30-23 PAGE, JR. 1566

Ų

1896 MC

(5)

 $^{\circ}$

ARKANS,

0.89-

39.81

14 17

~BASIS OF BEARING~

Sec. 29

Sec. 32

Sec. Cor

39.87

See Sheet No. 2

36.30

N.89°56'W

±9.56 Acres

As shown on the official BLM plat, approved September 28, 2012, referenced to the true

LEGAL DESCRIPTION EXHIBIT

SECTION 32, TOWNSHIP 15 NORTH, RANGE 20 EAST MUSKOGEE COUNTY, STATE OF OKLAHOMA.

LEGAL DESCRIPTION:

A parcel of land situated in section 32 of township 15 north, range 20 east, Indian Meridian, Muskogee County, Oklahoma, being the wet bed acres of section 32, and being more particularly described as follows:

BEGINNING at the angle point of sections 32 and 29, at the digitized 2003 left bank ordinary high-water mark, downstream along said mark in section 32;

THENCE, downstream along aforesaid mark, S. 00°39' E., 135.96 feet;

THENCE, S. 05°33' W., 1368.18 feet;

THENCE, S. 02°45' W., 691.02 feet;

THENCE, S. 14°48' W., 262.68 feet

THENCE, S. 06°35' E., 621.72 feet;

THENCE, S. 02°16' W., 559.02 feet;

THENCE, S. 07°41' W., 432.30 feet to the angle point of sections 31 and 32, at the digitized 2003 left bank ordinary high-water mark;

THENCE, N. 00°03' E., along the line between sections 31 and 32, 2341.02 feet to the Adjusted 1896 Left Bank Record Meanders;

THENCE, N. 00°03′ E., continuing along the line between sections 31 and 32, 1705.77 feet to the corner of sections 29, 30, 31, and 32 of township 15N:

THENCE, S. 89°56' E., along the line between sections 29 and 32, 198.00 feet to the Adjusted 1896 Left Bank Record Meanders;

THENCE, S. 89°56' E., continuing along the line between sections 29 and 32, 37.62 feet to the POINT OF BEGINNING, containing ±9.56 acres.

BASIS OF BEARINGS: As shown on the official BLM plat, approved September 28, 2012, referenced to the true meridian.

Meaning and intending to describe the parcel derived from the Official Bureau of Land Management plats and field notes of the Dependent Resurvey and Survey of the Arkansas River Bed approved September 28, 2012. The purpose of this description is to describe the wet bed areas as shown on the plat. This is exclusively for use by the Arkansas Riverbed Authority and the Cherokee Nation of Oklahoma. Accuracy and acreages defined by the original survey documentation.

Note: See Exhibit "A" enlargement of the official Bureau of Land Management Plat attached.

David L. Page, Jr. (6/30/23) LS #1566

LEGEND These standard symbols may

T. 15 N.

T. 14 N.

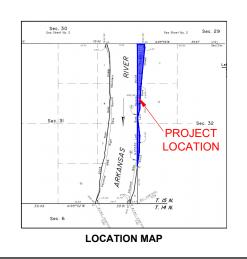
be found in the drawing.

CALCULATED AREA LIMITS

CALCULATED CORNER








FAGE

319 N. 3rd AVENUE DURANT, OKLAHOMA 74701 (580) 920-9101 OR (580) 239-0176 FAX (580) 920-9121

DAVID L. PAGE JR. © 2023 PROFESSIONAL LAND SURVEYOR #1566 C.A. # 1991, EXPIRES 6-30-2025

Surveyor's Seal



David J. Page / DAVID L. PAGE, JR. P.L.S. #566

LOCATION

SECTION 32 TOWNSHIP 15 NORTH, RANGE 20 EAST

MUSKOGEE COUNTY

GENERAL NOTES

SUBJECT TO EASEMENTS AND/OR RIGHTS-OF-WAY, EITHER RECORDED, OF

NO UTILITIES OF ANY KIND HAVE BEEN LOCATED EXCEPT THOSE SHOWN ON THE ABOVE PLAT

CONTROLLING CORNERS FOR THIS LEGAL DESCRIPTION ARE AS INDICATED ON THE LOCATION MAP

THIS IS NOT A VALID LEGAL DESCRIPTION WITHOUT THE SURVEYORS ORIGINAL SIGNATURE AND ORIGINAL SEAL

PORTIONS OF THIS PLAT ARE IN COLOR, PHOTO AND ELECTRONIC COPIES OF THIS PLAT MAKE IT INVALID AND MAY ALTER ITS MEANING

THIS EXHIBIT AND LEGAL DESCRIPTION MEETS THE OKLAHOMA MINIMUM STANDARDS FOR THE PRACTICE OF LAND SURVEYING AS ADOPTED BY THE OKLAHOMA STATE BOARD OF LICENSURE FOR PROFESSIONAL ENGINEERS AND LAND SURVEYORS.

NO.	REVISION/ISSUE	DATE

SURVEY INFORMATION

FIELD WORK PERFORMED:
DATE OF LAST SITE VISIT:
EXHIBIT COMPLETED:

NONE 6-30-23

NONE

Project Name and Address

ARKANSAS RIVER EXHIBIT SECTION 32, TOWNSHIP 15 NORTH, RANGE 20 EAST MUSKOGEE COUNTY, STATE OF OKLAHOMA.

SCALE
1"=

1"=1000'

SHEET NO.

1 OF 1

DATE 6-30-23

SURVEYOR'S SPECIAL NOTE:

39.49

1. MEANING AND INTENDING TO DESCRIBE THE PARCEL DERIVED FROM THE OFFICIAL BUREAU OF LAND MANAGEMENT PLATS AND FIELDNOTES OF THE DEPENDENT RESURVEY AND SURVEY OF THE ARKANSAS RIVER BED APPROVED SEPTEMBER 28, 2012. THE PURPOSE OF THIS DESCRIPTION IS TO DESCRIBE THE WET BED AREAS AS SHOWN ON THE PLAT. THIS IS EXCLUSIVELY FOR USE BY THE ARKANSAS RIVERBED AUTHORITY AND THE CHEROKEE NATION OF OKLAHOMA. ACCURACY AND ACREAGES DEFINED BY THE ORIGINAL SURVEY DOCUMENTATION.

Sec. 6

N.89°52'W

Sec. 30

See Sheet No. 2

Sec. 31

79.42

0.93-

2. THIS IS NOT A BOUNDARY SURVEY AND IS NOT INTENDED TO BE USED AS A BOUNDARY SURVEY. NO FIELD WORK HAS BEEN DONE AND NO MONUMENTS HAVE BEEN VERIFIED.

A parcel of land situated in section 32 of township 15 north, range 20 east, Indian Meridian, Muskogee County, Oklahoma, being the wet bed acres of section 32, and being more particularly described as follows:

BEGINNING at the angle point of sections 32 and 29, at the digitized 2003 left bank ordinary high-water mark, downstream along said mark in section 32;

THENCE, downstream along aforesaid mark, S. 00°39' E., 135.96 feet;

THENCE, S. 05°33' W., 1368.18 feet;

THENCE, S. 02°45' W., 691.02 feet;

THENCE, S. 14°48' W., 262.68 feet;

THENCE, S. 06°35' E., 621.72 feet;

THENCE, S. 02°16' W., 559.02 feet;

THENCE, S. 07°41' W., 432.30 feet to the angle point of sections 31 and 32, at the digitized 2003 left bank ordinary high-water mark;

THENCE, N. 00°03' E., along the line between sections 31 and 32, 2341.02 feet to the Adjusted 1896 Left Bank Record Meanders;

THENCE, N. 00°03' E., continuing along the line between sections 31 and 32, 1705.77 feet to the corner of sections 29, 30, 31, and 32 of township 15N;

THENCE, S. 89°56' E., along the line between sections 29 and 32, 198.00 feet to the Adjusted 1896 Left Bank Record Meanders;

THENCE, S. 89°56' E., continuing along the line between sections 29 and 32, 37.62 feet to the POINT OF BEGINNING, containing ±9.56 acres.

BASIS OF BEARINGS: As shown on the official BLM plat, approved September 28, 2012, referenced to the true meridian.

Meaning and intending to describe the parcel derived from the Official Bureau of Land Management plats and field notes of the Dependent Resurvey and Survey of the Arkansas River Bed approved September 28, 2012. The purpose of this description is to describe the wet bed areas as shown on the plat. This is exclusively for use by the Arkansas Riverbed Authority and the Cherokee Nation of Oklahoma. Accuracy and acreages defined by the original survey documentation.

Note: See Exhibit "A" enlargement of the official Bureau of Land Management Plat attached.

> David L. Page, Jr. (6/30/23) LS #1566

David L. Page J DAVID L. PAGE, JR. P.L.S. #566

6-30-23 PAGE, JR

SSIONAL

OKLAHOMA

~BASIS OF BEARING~

As shown on the official BLM plat, approved September 28, 2012, referenced to the true meridian.

LEGAL DESCRIPTION EXHIBIT

SECTION 29, TOWNSHIP 15 NORTH, RANGE 20 EAST MUSKOGEE COUNTY, STATE OF OKLAHOMA.

GPS No. 131 35°45'17.153"N. 95°13'45.013"W 1927 Sec. 19 Sec. 20 S.89°47'E. N.89°57'W. 1/4 39.81 19.81 9°30'W. 9LM GPS 131) Sec. Cor. Sec. Cor. Sec. 29 SAS Sec. 30 ±3.66 Acres 1/4 79.42 N.89°56'W Sec. Cor

SURVEYOR'S SPECIAL NOTE:

1. MEANING AND INTENDING TO DESCRIBE THE PARCEL DERIVED FROM THE OFFICIAL BUREAU OF LAND MANAGEMENT PLATS AND FIELDNOTES OF THE DEPENDENT RESURVEY AND SURVEY OF THE ARKANSAS RIVER BED APPROVED SEPTEMBER 28, 2012. THE PURPOSE OF THIS DESCRIPTION IS TO DESCRIBE THE WET BED AREAS AS SHOWN ON THE PLAT. THIS IS EXCLUSIVELY FOR USE BY THE ARKANSAS RIVERBED AUTHORITY AND THE CHEROKEE NATION OF OKLAHOMA. ACCURACY AND ACREAGES DEFINED BY THE ORIGINAL SURVEY DOCUMENTATION.

Sec. 31

See Sheet No. 3

2. THIS IS NOT A BOUNDARY SURVEY AND IS NOT INTENDED TO BE USED AS A BOUNDARY SURVEY. NO FIELD WORK HAS BEEN DONE AND NO MONUMENTS HAVE BEEN VERIFIED.

LEGEND

See Sheet No. 3

These standard symbols may be found in the drawing.

Sec. 32

CALCULATED AREA LIMITS

CALCULATED CORNER



LEGAL DESCRIPTION:

A parcel of land situated in section 29 of township 15 north, range 20 east, Indian Meridian, Muskogee County, Oklahoma, being the wet bed acres of section 29, and being more particularly described as follows:

BEGINNING at the angle point of sections 29 and 30, at the digitized 2003 left bank ordinary high-water mark, downstream along said mark in section 29;

THENCE, downstream along aforesaid mark, S. 26°40' E., 103.62 feet;

THENCE, S. 21°05' E., 269.28 feet;

THENCE. S. 09°51' E., 500.94 feet:

THENCE, S. 00°39' E., 170.28 feet to the angle point of sections 29 and 32, at the digitized 2003 left bank ordinary high-water mark;

THENCE, N. 89°56' W., along the line between sections 29 and 32, 37.62 feet to the Adjusted 1986 Left Bank Record Meanders:

THENCE, N. 89°56' W., continuing along the line between sections 29 and 32, 198.00 feet to the corner of sections 29, 30, 31, and 32;

THENCE, N. 00°16' E., along the line between sections 29 and 30, 684.42 feet to the Adjusted 1896 Left Bank Record Meanders:

THENCE, N. 00°16' E., continuing along the line between sections 29 and 30, 323.40 feet to the POINT OF BEGINNING, containing ±3.66 acres.

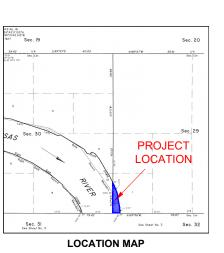
BASIS OF BEARINGS: As shown on the official BLM plat, approved September 28, 2012, referenced to the true meridian.

Meaning and intending to describe the parcel derived from the Official Bureau of Land Management plats and field notes of the Dependent Resurvey and Survey of the Arkansas River Bed approved September 28, 2012. The purpose of this description is to describe the wet bed areas as shown on the plat. This is exclusively for use by the Arkansas Riverbed Authority and the Cherokee Nation of Oklahoma. Accuracy and acreages defined by the original survey documentation.

Note: See Exhibit "A" enlargement of the official Bureau of Land Management Plat attached.

David L. Page, Jr. (6/30/23) LS #1566






FAGE

319 N. 3rd AVENUE DURANT, OKLAHOMA 74701 (580) 920-9101 OR (580) 239-0176 FAX (580) 920-9121

DAVID L. PAGE JR. © 2023 PROFESSIONAL LAND SURVEYOR #1566 C.A. # 1991, EXPIRES 6-30-2025

Surveyor's Seal



David L. Page JR. P.L.S. #566

DATE SIGNED

LOCATION

SECTION 29 TOWNSHIP 15 NORTH, RANGE 20 EAST

MUSKOGEE COUNTY

GENERAL NOTES

SUBJECT TO EASEMENTS AND/OR RIGHTS-OF-WAY, EITHER RECORDED, OIMPLIED, THEREOF.

NO UTILITIES OF ANY KIND HAVE BEEN LOCATED EXCEPT THOSE SHOWN ON THE ABOVE PLAT

CONTROLLING CORNERS FOR THIS LEGAL DESCRIPTION ARE AS INDICATED.

ON THE LOCATION MAP

THIS IS NOT A VALID LEGAL DESCRIPTION WITHOUT THE SURVEYOR ORIGINAL SIGNATURE AND ORIGINAL SEAL

PORTIONS OF THIS PLAT ARE IN COLOR, PHOTO AND ELECTRONIC COPIES OF THIS PLAT MAKE IT INVALID AND MAY ALTER ITS MEANING

THIS EXHIBIT AND LEGAL DESCRIPTION MEETS THE OKLAHOMA MINIMUM STANDARDS FOR THE PRACTICE OF LAND SURVEYING AS ADOPTED BY THE OKLAHOMA STATE BOARD OF LICENSURE FOR PROFESSIONAL ENGINEERS AND LAND SURVEYORS.

NO.	REVISION/ISSUE	DATE

SURVEY INFORMATION

FIELD WORK PERFORMED: DATE OF LAST SITE VISIT: EXHIBIT COMPLETED:

NONE 6-30-23

NONE

Project Name and Address

ARKANSAS RIVER EXHIBIT SECTION 29, TOWNSHIP 15 NORTH, RANGE 20 EAST MUSKOGEE COUNTY, STATE OF OKLAHOMA.

SCALE 1"=1000'
SHEET NO.

1 OF 1

DATE 6-30-23

A parcel of land situated in section 29 of township 15 north, range 20 east, Indian Meridian, Muskogee County, Oklahoma, being the wet bed acres of section 29, and being more particularly described as follows:

BEGINNING at the angle point of sections 29 and 30, at the digitized 2003 left bank ordinary high-water mark, downstream along said mark in section 29;

THENCE, downstream along aforesaid mark, S. 26°40' E., 103.62 feet;

THENCE, S. 21°05' E., 269.28 feet;

THENCE. S. 09°51' E., 500.94 feet:

THENCE, S. 00°39' E., 170.28 feet to the angle point of sections 29 and 32, at the digitized 2003 left bank ordinary high-water mark;

THENCE, N. 89°56' W., along the line between sections 29 and 32, 37.62 feet to the Adjusted 1986 Left Bank Record Meanders;

THENCE, N. 89°56' W., continuing along the line between sections 29 and 32, 198.00 feet to the corner of sections 29, 30, 31, and 32;

THENCE, N. 00°16' E., along the line between sections 29 and 30, 684.42 feet to the Adjusted 1896 Left Bank Record Meanders;

THENCE, N. 00°16' E., continuing along the line between sections 29 and 30, 323.40 feet to the POINT OF BEGINNING, containing ±3.66 acres.

BASIS OF BEARINGS: As shown on the official BLM plat, approved September 28, 2012, referenced to the true meridian.

Meaning and intending to describe the parcel derived from the Official Bureau of Land Management plats and field notes of the Dependent Resurvey and Survey of the Arkansas River Bed approved September 28, 2012. The purpose of this description is to describe the wet bed areas as shown on the plat. This is exclusively for use by the Arkansas Riverbed Authority and the Cherokee Nation of Oklahoma. Accuracy and acreages defined by the original survey documentation.

Note: See Exhibit "A" enlargement of the official Bureau of Land Management Plat attached.

David L. Page, Jr. (6/30/23) LS #1566

David A. Page J DAVID L. PAGE, JR. P.L.S. #566

PAGE, JR

6-30-23

SSIONAL

OKLAHOMA

S.89°47'E.

40.05

Sec. 19

1/4

Sec. Cor.

Sec. 30

Sec. 31

See Sheet No. 3

±165.60 Acres

Long. 95°13'45.013"W

19.81 S.89°30'W. (Tie to BLM GPS 131)

N.A.D. 1927

S.89°49'F

Adjusted

5.89°52'L

1896 N

25 Sec. Cor

SURVEYOR'S SPECIAL NOTE

1896

~BASIS OF BEARING~

N.89°3

N.89°5

As shown on the official BLM plat, approved September 28, 2012, referenced to the true

LEGAL DESCRIPTION EXHIBIT

SECTION 30, TOWNSHIP 15 NORTH, RANGE 20 EAST MUSKOGEE COUNTY, STATE OF OKLAHOMA.

LEGAL DESCRIPTION:

A parcel of land situated in section 30 of township 15 north. range 20 east, Indian Meridian, Muskogee County Oklahoma, being the wet bed acres of section 30, and being more particularly described as follows:

BEGINNING at the angle point of section 30 of township 14 north, range 20 east and section 25 of township 14 north, range 19 east, at the digitized 2003 left bank ordinary high-water mark, downstream along said mark in section 30;

THENCE, downstream along aforesaid mark, N. 82°42' E., 335.28 feet to the Adjusted 1896 Left Bank Record Meanders:

THENCE, N. 82°42' E., 314.82 feet;

THENCE, S. 40°22' E., 95.04 feet;

THENCE, S. 79°15' E., 224.40 feet;

THENCE, N. 89°34' E., 170.28 feet;

THENCE, S. 56°29' E., 162.36 feet;

THENCE, N. 85°09' E., 234.96 feet:

THENCE, S. 65°57' E., 145.86 feet;

THENCE, S. 81°50' E., 285.12 feet;

THENCE, S. 71°14' E., 347.16 feet to the Adjusted 1896 Left Bank Record Meanders:

THENCE, S. 72°14' E., 916.08 feet;

THENCE, S. 65°03' E., 357.06 feet;

THENCE, N. 83°14' E., 110.22 feet to the Adjusted 1896 Left Bank Record Meanders;

THENCE, S. 58°57' E., 896.28 feet;

THENCE, S. 35°47' E., 184.14 feet;

THENCE, S. 76°14' E., 93.72 feet;

THENCE, N. 39°47' E., 89.76 feet;

THENCE, S. 65°29' E., 119.46 feet;

THENCE, S. 38°37' E., 238.92 feet;

THENCE, S. 30°13' E., 376.86 feet;

THENCE, S. 32°38' E., 257.40 feet;

THENCE, S. 26°40' E., 267.30 feet to the angle point of sections 29 and 30, at the digitized 2003 left bank ordinary high-water mark:

THENCE, S. 00°16' W., along the line between sections 29 and 30, 323,40 feet to the Adjusted 1896 Left Bank Record

THENCE, S. 00°16' W., continuing along the line between sections 29 and 30, 684.42 feet to the corner of sections 29, 30, 31, and 32 of township 14 north, range 20 east;

LEGAL DESCRIPTION CONTINUED:

THENCE, N. 89°56' W., along the line between sections 30 and 31, 1017.72 feet to the angle point at the digitized 2003 right bank ordinary high-water mark, upstream along said mark in section 30;

THENCE, upstream along aforesaid mark, N. 16°03' W., 151.14 feet:

THENCE, N. 29°53' W., 421.08 feet;

THENCE, N. 46°29' W., 260.70 feet to the Adjusted 1896 Right Bank Record Meanders:

THENCE, N. 46°29' W., 260.70 feet;

THENCE, N. 13°19' W., 70.62 feet to the Adjusted 1896 Right Bank Record Meanders;

THENCE, N. 49°18' W., 547.80 feet

THENCE, N. 57°40' W., 694.98 feet

THENCE, N. 65°04' W., 687.06 feet

THENCE, N. 71°59' W., 616,44 feet

THENCE, N. 86°56' W., 234.30 feet to the Adjusted 1896 Right Bank Record Meanders;

THENCE, N. 86°56' W., 177.54 feet;

THENCE, N. 75°25' W., 193.38 feet to the Adjusted 1896 Right Bank Record Meanders;

THENCE, N. 75°25' W., 169.62 feet;

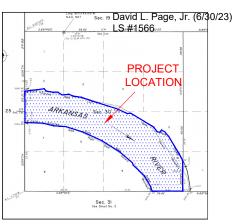
THENCE, N. 88°07' W., 603.90 feet to the angle point of section 30 of township 14 north, range 20 east and section 25 of township 14 north, range 19 east, at the digitized 2003 right bank ordinary high-water mark;

THENCE, N. 00°00' W., along the line between sections 25 and 31, 1034.88 feet to the POINT OF BEGINNING, containing ±165.60 acres.

BASIS OF BEARINGS: As shown on the official BLM plat. approved September 28, 2012, referenced to the true

Meaning and intending to describe the parcel derived from the Official Bureau of Land Management plats and field notes of the Dependent Resurvey and Survey of the Arkansas River Bed approved September 28, 2012. The purpose of this description is to describe the wet bed areas as shown on the plat. This is exclusively for use by the Arkansas Riverbed Authority and the Cherokee Nation of Oklahoma. Accuracy and acreages defined by the original survey documentation.

Note: See Exhibit "A" enlargement of the official Bureau of Land Management Plat attached.



LOCATION MAP



319 N. 3rd AVENUE DURANT, OKLAHOMA 74701 (580) 920-9101 OR (580) 239-0176 FAX (580) 920-9121

DAVID L. PAGE JR. © 2023 PROFESSIONAL LAND SURVEYOR #1566 C.A. # 1991, EXPIRES 6-30-2025

Surveyor's Seal



DAVID L. PAGE, JR. P.L.S.

LOCATION

SECTION 30 TOWNSHIP 15 NORTH, RANGE 20 EAST

MUSKOGEE COUNTY

GENERAL NOTES

SUBJECT TO EASEMENTS AND/OR RIGHTS-OF-WAY, EITHER RECORDED, OF

NO UTILITIES OF ANY KIND HAVE BEEN LOCATED EXCEPT THOSE SHOWN OF THE ABOVE PLAT

CONTROLLING CORNERS FOR THIS LEGAL DESCRIPTION ARE AS INDICATED

THIS IS NOT A VALID LEGAL DESCRIPTION WITHOUT THE SURVEYOR ORIGINAL SIGNATURE AND ORIGINAL SEAL

PORTIONS OF THIS PLAT ARE IN COLOR, PHOTO AND ELECTRONIC COPIES OF THIS PLAT MAKE IT INVALID AND MAY ALTER ITS MEANING

THIS EXHIBIT AND LEGAL DESCRIPTION MEETS THE OKLAHOMA MINIMUM STANDARDS FOR THE PRACTICE OF LAND SURVEYING AS ADOPTED BY THE OKLAHOMA STATE BOARD OF LICENSURE FOR PROFESSIONAL ENGINEERS AND LAND SURVEYORS

NO.	REVISION/ISSUE	DATE

SURVEY INFORMATION

FIELD WORK PERFORMED: DATE OF LAST SITE VISIT: EXHIBIT COMPLETED:

NONE 6-30-23

NONE

Project Name and Address

ARKANSAS RIVER EXHIBIT SECTION 30. TOWNSHIP 15 NORTH, RANGE 20 EAST MUSKOGEE COUNTY, STATE OF OKLAHOMA.

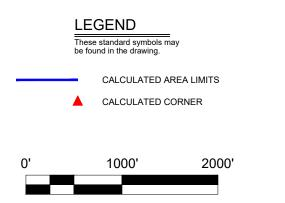
SCALE 1"=1000 SHEET NO. 1 OF 1 DATE 6 - 30 - 23

THE DEPENDENT RESURVEY AND SURVEY OF THE ARKANSAS RIVER BED APPROVED SEPTEMBER 28, 2012. THE PURPOSE OF THIS DESCRIPTION IS TO DESCRIBE THE WET BED AREAS AS SHOWN ON THE PLAT. THIS IS EXCLUSIVELY FOR USE BY THE ARKANSAS RIVERBED AUTHORITY AND THE CHEROKEE NATION OF OKLAHOMA. ACCURACY AND ACREAGES DEFINED BY THE ORIGINAL SURVEY DOCUMENTATION.

1. MEANING AND INTENDING TO DESCRIBE THE PARCEL DERIVED FROM

THE OFFICIAL BUREAU OF LAND MANAGEMENT PLATS AND FIELDNOTES OF

2. THIS IS NOT A BOUNDARY SURVEY AND IS NOT INTENDED TO BE USED AS A BOUNDARY SURVEY. NO FIELD WORK HAS BEEN DONE AND NO MONUMENTS HAVE BEEN VERIFIED.



A parcel of land situated in section 30 of township 15 north, range 20 east, Indian Meridian, Muskogee County, Oklahoma, being the wet bed acres of section 30, and being more particularly described as follows:

BEGINNING at the angle point of section 30 of township 14 north, range 20 east and section 25 of township 14 north, range 19 east, at the digitized 2003 left bank ordinary high-water mark, downstream along said mark in section 30;

THENCE, downstream along aforesaid mark, N. 82°42′ E., 335.28 feet to the Adjusted 1896 Left Bank Record Meanders:

THENCE, N. 82°42' E., 314.82 feet;

THENCE, S. 40°22' E., 95.04 feet;

THENCE, S. 79°15' E., 224.40 feet;

THENCE, N. 89°34' E., 170.28 feet;

THENCE, S. 56°29' E., 162.36 feet;

THENCE, N. 85°09' E., 234.96 feet;

THENCE, S. 65°57' E., 145.86 feet;

THENCE, S. 81°50' E., 285.12 feet;

THENCE, S. 71°14' E., 347.16 feet to the Adjusted 1896 Left Bank Record Meanders;

THENCE, S. 72°14' E., 916.08 feet;

THENCE, S. 65°03' E., 357.06 feet;

THENCE, N. 83°14' E., 110.22 feet to the Adjusted 1896 Left Bank Record Meanders;

THENCE, S. 58°57' E., 896.28 feet;

THENCE, S. 35°47' E., 184.14 feet;

THENCE, S. 76°14' E., 93.72 feet;

THENCE, N. 39°47' E., 89.76 feet;

 $\textbf{THENCE}, \, \textbf{S}. \, 65^{\circ} 29' \, \textbf{E.}, \, 119.46 \, \textbf{feet};$

THENCE, S. 38°37' E., 238.92 feet; **THENCE**. S. 30°13' E., 376.86 feet:

THENCE, S. 32°38' E., 257.40 feet;

THENCE, S. 26°40' E., 267.30 feet to the angle point of sections 29 and 30, at the digitized 2003 left bank ordinary high-water mark:

THENCE, S. 00°16' W., along the line between sections 29 and 30, 323.40 feet to the Adjusted 1896 Left Bank Record Meanders:

THENCE, S. 00°16' W., continuing along the line between sections 29 and 30, 684.42 feet to the corner of sections 29, 30, 31, and 32 of township 14 north, range 20 east;

LEGAL DESCRIPTION CONTINUED:

THENCE, N. 89°56' W., along the line between sections 30 and 31, 1017.72 feet to the angle point at the digitized 2003 right bank ordinary high-water mark, upstream along said mark in section 30;

THENCE, upstream along aforesaid mark, N. 16°03' W., 151.14 feet:

THENCE, N. 29°53' W., 421.08 feet;

THENCE, N. 46°29' W., 260.70 feet to the Adjusted 1896 Right Bank Record Meanders;

THENCE, N. 46°29' W., 260.70 feet;

THENCE, N. 13°19' W., 70.62 feet to the Adjusted 1896 Right Bank Record Meanders;

THENCE, N. 49°18' W., 547.80 feet;

THENCE, N. 57°40' W., 694.98 feet;

THENCE, N. 65°04' W., 687.06 feet;

THENCE. N. 71°59' W., 616.44 feet:

THENCE, N. 86°56' W., 234.30 feet to the Adjusted 1896 Right Bank Record Meanders:

THENCE, N. 86°56' W., 177.54 feet;

THENCE, N. 75°25' W., 193.38 feet to the Adjusted 1896 Right Bank Record Meanders;

THENCE, N. 75°25' W., 169.62 feet;

THENCE, N. 88°07' W., 603.90 feet to the angle point of section 30 of township 14 north, range 20 east and section 25 of township 14 north, range 19 east, at the digitized 2003 right bank ordinary high-water mark;

THENCE, N. 00°00' W., along the line between sections 25 and 31, 1034.88 feet to the POINT OF BEGINNING, containing ±165.60 acres.

BASIS OF BEARINGS: As shown on the official BLM plat, approved September 28, 2012, referenced to the true meridian.

Meaning and intending to describe the parcel derived from the Official Bureau of Land Management plats and field notes of the Dependent Resurvey and Survey of the Arkansas River Bed approved September 28, 2012. The purpose of this description is to describe the wet bed areas as shown on the plat. This is exclusively for use by the Arkansas Riverbed Authority and the Cherokee Nation of Oklahoma. Accuracy and acreages defined by the original survey documentation.

Note: See Exhibit "A" enlargement of the official Bureau of Land Management Plat attached.

6-30-23

DATE SIGNE

David L. Page, Jr. (6/30/23)
LS #1566
ESSIONAL

DAVID
G-30-23
PAGE, JR.

1566

OKLAHOMA

David L. Page J DAVID L. PAGE, JR. P.L.S. 4566