### ~BASIS OF BEARING~

As shown on the official BLM plat, approved March 11, 2009, referenced to the true meridian.

### LEGAL DESCRIPTION EXHIBIT

SECTION 5, TOWNSHIP 10 NORTH, RANGE 27 EAST LEFLORE AND SEQUOYAH COUNTY, STATE OF OKLAHOMA.

# Sec. 32 T. // N., R. 2 S. 89° 56' E. 80.04 19.62 20.40 16.06 23.96 2 +/- 13.65 Acres 1897 MC 5 6 Sec. 5 1897 MC 8 10 (5.89°55'W.) (2.48) TOS MC DETAIL

### **LEGAL DESCRIPTION:**

A parcel of land situated in section 5 of township 10 north, range 27 east, Indian Meridian, LeFlore and Sequoyah County, Oklahoma, being the wet bed acres of section 5, and being more particularly described as follows:

**BEGINNING** at the angle point of sections 5 and 32, at the digitized 2003 right bank ordinary high-water mark, upstream along said mark in section 5:

THENCE, upstream along aforesaid mark, S. 56°43' W., 689.04 feet;

**THENCE**, S. 57°24' W., 207.24 feet;

**THENCE**, S. 56°19' W., 401.94 feet;

**THENCE**, S. 54°35' W., 316.14 feet to the angle point of sections 5 and 6, at the digitized 2003 right bank ordinary high-water mark;

THENCE, N. 00°10' W., along the line between sections 5 and 6, 896.94 feet to the corner of sections 5, 6, 31 and 32;

THENCE, S. 89°56' E., along the line between sections 5 and 32, 1346.40 feet to the **POINT OF BEGINNING**, containing +/- 13.65 acres.

BASIS OF BEARINGS: As shown on the official BLM plat, approved March 11, 2009, referenced to the true meridian.

Meaning and intending to describe the parcel derived from the Official Bureau of Land Management plats and field notes of the Dependent Resurvey and Survey of the Arkansas River Bed approved March 11, 2009. The purpose of this description is to describe the wet bed areas as shown on the plat. This is exclusively for use by the Arkansas Riverbed Authority and the Choctaw, Chickasaw and Cherokee Nations of Oklahoma. Accuracy and acreages defined by the original survey documentation.

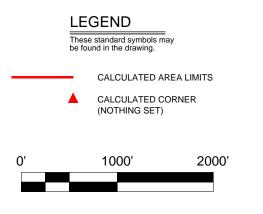
Note: See Exhibit "A" enlargement of the official Bureau of Land Management Plat attached.

David L. Page, Jr. (8/28/20) LS #1566

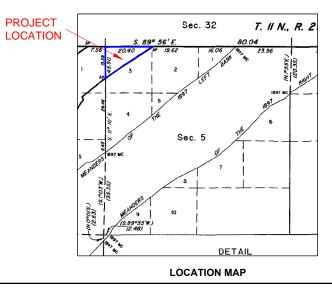
### SURVEYOR'S SPECIAL NOTE:

1. MEANING AND INTENDING TO DESCRIBE THE PARCEL DERIVED FROM THE OFFICIAL BUREAU OF LAND MANAGEMENT PLATS AND FIELDNOTES OF THE DEPENDENT RESURVEY AND SURVEY OF THE ARKANSAS RIVER BED APPROVED MARCH 11, 2009. THE PURPOSE OF THIS DESCRIPTION IS TO DESCRIBE THE WET BED AREAS AS SHOWN ON THE PLAT. THIS IS EXCLUSIVELY FOR USE BY THE ARKANSAS RIVERBED AUTHORITY AND THE CHOCTAW, CHICKASAW AND CHEROKEE NATIONS OF OKLAHOMA. ACCURACY AND ACREAGES DEFINED BY THE ORIGINAL SURVEY DOCUMENTATION

2. THIS IS NOT A BOUNDARY SURVEY AND IS NOT INTENDED TO BE USED AS A BOUNDARY SURVEY. NO FIELD WORK HAS BEEN DONE AND NO MONUMENTS HAVE BEEN VERIFIED.








FAGE

124 SOUTH 8th AVENUE DURANT, OKLAHOMA 74701 (580) 920-9101 OR (580) 239-0176 FAX (580) 920-9121

DAVID L. PAGE JR. © 2020 PROFESSIONAL LAND SURVEYOR #1566 C.A. # 1991, EXPIRES 6-30-2021

Surveyor's Seal



DATE SIGNED

DAVID L. PAGE, JR. P.L.S.

LOCATION

SECTION 5
TOWNSHIP 10 NORTH, RANGE 27 EAST

LEFLORE AND SEQUOYAH COUNTY

#### GENERAL NOTES

SUBJECT TO EASEMENTS AND/OR RIGHTS-OF-WAY, EITHER RECORDED, OF

NO UTILITIES OF ANY KIND HAVE BEEN LOCATED EXCEPT THOSE SHOWN ON THE ABOVE PLAT

CONTROLLING CORNERS FOR THIS LEGAL DESCRIPTION ARE AS INDICATED ON THE LOCATION MAP

THIS IS NOT A VALID LEGAL DESCRIPTION WITHOUT THE SURVEYORS ORIGINAL SIGNATURE AND ORIGINAL SEAL

PORTIONS OF THIS PLAT ARE IN COLOR, PHOTO AND ELECTRONIC COPIES OF THIS PLAT MAKE IT INVALID AND MAY ALTER ITS MEANING

THIS EXHIBIT AND LEGAL DESCRIPTION MEETS THE OKLAHOMA MINIMUM STANDARDS FOR THE PRACTICE OF LAND SURVEYING AS ADOPTED BY THE OKLAHOMA STATE BOARD OF LICENSURE FOR PROFESSIONAL ENGINEERS AND LAND SURVEYORS.

| NO. | REVISION/ISSUE | DATE |
|-----|----------------|------|
|     |                |      |
|     |                |      |
|     |                |      |
|     |                |      |
|     |                |      |
|     |                |      |
|     |                |      |
|     |                |      |
|     |                |      |

SURVEY INFORMATION

FIELD WORK PERFORMED: DATE OF LAST SITE VISIT: EXHIBIT COMPLETED:

NONE 8-28-20

NONE

Project Name and Address
ARKANSAS RIVER EXHIBIT

SECTION 5, TOWNSHIP 10 NORTH, RANGE 27 EAST LEFLORE AND SEQUOYAH COUNTY, STATE OF OKLAHOMA.

OKLAHON

1"=1000'

SHEET NO.

SCALE

1 OF 1

B-28-20

A parcel of land situated in section 5 of township 10 north, range 27 east, Indian Meridian, LeFlore and Sequoyah County, Oklahoma, being the wet bed acres of section 5, and being more particularly described as follows:

**BEGINNING** at the angle point of sections 5 and 32, at the digitized 2003 right bank ordinary high-water mark, upstream along said mark in section 5;

THENCE, upstream along aforesaid mark, S. 56°43' W., 689.04 feet;

THENCE, S. 57°24' W., 207.24 feet;

THENCE, S. 56°19' W., 401.94 feet;

**THENCE**, S. 54°35′ W., 316.14 feet to the angle point of sections 5 and 6, at the digitized 2003 right bank ordinary high-water mark;

THENCE, N. 00°10' W., along the line between sections 5 and 6, 896.94 feet to the corner of sections 5, 6, 31 and 32;

**THENCE**, S. 89°56' E., along the line between sections 5 and 32, 1346.40 feet to the **POINT OF BEGINNING**, containing  $\pm$ 1.13.65 acres.

BASIS OF BEARINGS: As shown on the official BLM plat, approved March 11, 2009, referenced to the true meridian.

Meaning and intending to describe the parcel derived from the Official Bureau of Land Management plats and field notes of the Dependent Resurvey and Survey of the Arkansas River Bed approved March 11, 2009. The purpose of this description is to describe the wet bed areas as shown on the plat. This is exclusively for use by the Arkansas Riverbed Authority and the Choctaw, Chickasaw and Cherokee Nations of Oklahoma. Accuracy and acreages defined by the original survey documentation.

Note: See Exhibit "A" enlargement of the official Bureau of Land Management Plat attached.

David L. Page, Jr. (8/28/20) LS #1566

AVID I PAGE IR PIS

RESSIONAL

DAVID **8-28-20** PAGE, JR 1566

OKLAHOMA

8-28-20

DATE SIGNED

80.04

32.46

2

172.23 Acres

6

(S.89°00'E.)

(48.77)

Sec. 31

S. 89° 56' E.

40.02

31.00

1897 MC

3

#### ~BASIS OF BEARING~

20.4

1897 MC

1/897 4/6

40

As shown on the official BLM plat, approved March 11, 2009, referenced to the true meridian.

### LEGAL DESCRIPTION EXHIBIT

SECTION 6, TOWNSHIP 10 NORTH, RANGE 27 EAST LEFLORE AND SEQUOYAH COUNTY, STATE OF OKLAHOMA.

### LEGAL DESCRIPTION:

A parcel of land situated in section 6 of township 10 north, range 27 east, Indian Meridian, LeFlore and Sequoyah County, Oklahoma, being the wet bed acres of section 6, and being more particularly described as follows:

BEGINNING at the angle point of sections 6 and 31, at the digitized 2003 left bank ordinary high-water mark, upstream along said mark in section 6;

THENCE, upstream along aforesaid mark, S. 56°01' W., 120.78 feet;

THENCE, S. 56°01' W., 192.72 feet;

THENCE, S. 49°59' W., 739.20 feet;

THENCE, S. 50°26' W., 397.98 feet;

THENCE, S. 45°29' W., 591.36 feet;

THENCE, S. 43°44' W., 298.32 feet;

THENCE, S. 42°13' W., 364.98 feet:

THENCE, S. 40°05' W., 711.48 feet:

THENCE, S. 36°51' W., 869.88 feet;

THENCE, S. 34°51' W., 572.22 feet;

THENCE, S. 31°45' W., 228.36 feet:

THENCE, S. 30°34' W., 588,72 feet:

THENCE, S. 24°12' W., 450.12 feet;

THENCE, S. 26°51' W., 731.28 feet to the angle point of sections 6 and 7, at the digitized 2003 left bank ordinary high-water mark;

THENCE, S. 89°57' E., along the line between sections 6 and 7, 1213.08 feet to the angle point of sections 6 and 7, at the digitized 2003 right bank ordinary high-water mark, downstream along said mark in section 6:

THENCE, downstream along aforesaid mark, N. 35°16' E., 733.92 feet:

THENCE, N. 31°25' E., 293.04 feet:

THENCE, N. 30°10' E., 541.86 feet;

THENCE, N. 22°02' E., 75.90 feet:

THENCE, N. 37°13' E., 468.60 feet;

THENCE, N. 38°29' E., 392.70 feet;

THENCE, N. 42°30' E., 872.52 feet; THENCE, N. 46°01' E., 662.64 feet:

THENCE. N. 38°56' E., 375,54 feet:

THENCE, N. 34°42' E., 370.26 feet;

THENCE, N. 27°37' W., 89.10 feet;

THENCE, N. 50°37' E., 770.22 feet:

THENCE, N. 54°35' E., 78.54 feet to the angle point of sections 5 and 6, at the digitized 2003 right bank ordinary high-water mark;

THENCE, N. 00°10' W., along the line between sections 5 and 6, 896.94 feet to the corner of sections 5, 6, 31 and 32;

THENCE, N. 89°56' W., along the line between sections 6 and 31, 498.96 feet to the POINT OF BEGINNING, containing +/- 172.23 acres.

BASIS OF BEARINGS: As shown on the official BLM plat, approved March 11, 2009, referenced to the true meridian.

Meaning and intending to describe the parcel derived from the Official Bureau of Land Management plats and field notes of the Dependent Resurvey and Survey of the Arkansas River Bed approved March 11, 2009. The purpose of this description is to describe the wet bed areas as shown on the plat. This is exclusively for use by the Arkansas Riverbed Authority and the Choctaw, Chickasaw and Cherokee Nations of Oklahoma. Accuracy and acreages defined by the original survey documentation.

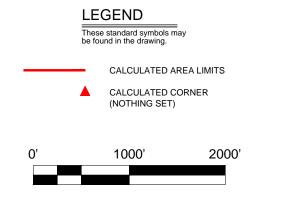
Note: See Exhibit "A" enlargement of the official Bureau of Land Management Plat attached

David L. Page, Jr. (8/28/20)

### SURVEYOR'S SPECIAL NOTE:

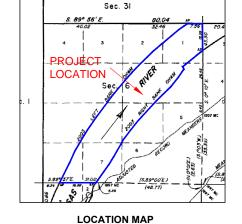
. MEANING AND INTENDING TO DESCRIBE THE PARCEL DERIVED FROM THE OFFICIAL BUREAU OF LAND MANAGEMENT PLATS AND FIELDNOTES OF THE DEPENDENT RESURVEY AND SURVEY OF THE ARKANSAS RIVER BED APPROVED MARCH 11, 2009. THE PURPOSE OF THIS DESCRIPTION IS TO DESCRIBE THE WET BED AREAS AS SHOWN ON THE PLAT. THIS IS EXCLUSIVELY FOR USE BY THE ARKANSAS RIVERBED AUTHORITY AND THE CHOCTAW, CHICKASAW AND CHEROKEE NATIONS OF OKLAHOMA. ACCURACY AND ACREAGES DEFINED BY THE ORIGINAL SURVEY DOCUMENTATION

2. THIS IS NOT A BOUNDARY SURVEY AND IS NOT INTENDED TO BE USED AS A BOUNDARY SURVEY. NO FIELD WORK HAS BEEN DONE AND NO MONUMENTS HAVE BEEN VERIFIED.



5





124 SOUTH 8th AVENUE DURANT, OKLAHOMA 74701 (580) 920-9101 OR (580) 239-0176 FAX (580) 920-9121

DAVID L. PAGE JR. © 2020 PROFESSIONAL LAND SURVEYOR #1566 C.A. # 1991, EXPIRES 6-30-2021

Surveyor's Seal



DAVID L. PAGE, JR. P.L.S.

DATE SIGNED

LOCATION

SECTION 6 TOWNSHIP 10 NORTH, RANGE 27 EAST

LEFLORE AND SEQUOYAH COUNTY

#### GENERAL NOTES

AND LAND SURVEYORS.

SUBJECT TO EASEMENTS AND/OR RIGHTS-OF-WAY, EITHER RECORDED, OF

NO UTILITIES OF ANY KIND HAVE BEEN LOCATED EXCEPT THOSE SHOWN ON THE ABOVE PLAT

CONTROLLING CORNERS FOR THIS LEGAL DESCRIPTION ARE AS INDICATED ON THE LOCATION MAP THIS IS NOT A VALID LEGAL DESCRIPTION WITHOUT THE SURVEYORS ORIGINAL SIGNATURE AND ORIGINAL SEAL

PORTIONS OF THIS PLAT ARE IN COLOR, PHOTO AND ELECTRONIC COPIES O

THIS PLAT MAKE IT INVALID AND MAY ALTER ITS MEANING THIS EXHIBIT AND LEGAL DESCRIPTION MEETS THE OKLAHOMA MINIMUM STANDARDS FOR THE PRACTICE OF LAND SURVEYING AS ADOPTED BY THE OKLAHOMA STATE BOARD OF LICENSURE FOR PROFESSIONAL ENGINEERS

| NO. | REVISION/ISSUE | DATE |
|-----|----------------|------|
|     |                |      |
|     |                |      |
|     |                |      |
|     |                |      |
|     |                |      |
|     |                |      |
|     |                |      |
|     |                |      |

SURVEY INFORMATION

FIELD WORK PERFORMED: DATE OF LAST SITE VISIT: EXHIBIT COMPLETED:

NONE 8-28-20

NONE

Project Name and Address ARKANSAS RIVER EXHIBIT

SECTION 6, TOWNSHIP 10 NORTH, RANGE 27 EAST LEFLORE AND SEQUOYAH COUNTY. STATE OF OKLAHOMA.

SCALE

1"=1000'

SHEET NO.

1 OF 1

DATE 8-28-20

A parcel of land situated in section 6 of township 10 north, range 27 east, Indian Meridian, LeFlore and Sequoyah County, Oklahoma, being the wet bed acres of section 6, and being more particularly described as follows:

BEGINNING at the angle point of sections 6 and 31, at the digitized 2003 left bank ordinary high-water mark, upstream along said mark in section 6;

THENCE, upstream along aforesaid mark, S. 56°01' W., 120.78 feet;

THENCE, S. 56°01' W., 192.72 feet;

THENCE, S. 49°59' W., 739.20 feet;

THENCE, S. 50°26' W., 397.98 feet:

THENCE, S. 45°29' W., 591.36 feet;

THENCE, S. 43°44' W., 298.32 feet;

**THENCE,** S. 42°13' W., 364.98 feet;

**THENCE,** S. 40°05' W., 711.48 feet;

THENCE. S. 36°51' W., 869,88 feet:

**THENCE**, S. 34°51' W., 572.22 feet;

THENCE, S. 31°45' W., 228.36 feet;

**THENCE**, S. 30°34' W., 588.72 feet;

THENCE, S. 24°12' W., 450.12 feet;

THENCE, S. 26°51' W., 731.28 feet to the angle point of sections 6 and 7, at the digitized 2003 left bank ordinary high-water mark;

**THENCE,** S. 89°57' E., along the line between sections 6 and 7, 1213.08 feet to the angle point of sections 6 and 7, at the digitized 2003 right bank ordinary high-water mark, downstream along said mark in section 6;

THENCE, downstream along aforesaid mark, N. 35°16' E., 733.92 feet;

THENCE, N. 31°25' E., 293.04 feet;

THENCE, N. 30°10' E., 541.86 feet:

THENCE, N. 22°02' E., 75.90 feet;

THENCE, N. 37°13' E., 468.60 feet;

THENCE, N. 38°29' E., 392.70 feet;

THENCE, N. 42°30' E., 872.52 feet;

THENCE, N. 46°01' E., 662.64 feet;

**THENCE,** N. 38°56' E., 375.54 feet;

**THENCE,** N. 34°42' E., 370.26 feet;

**THENCE**, N. 27°37' W., 89.10 feet;

THENCE, N. 50°37' E., 770.22 feet;

THENCE, N. 54°35' E., 78.54 feet to the angle point of sections 5 and 6, at the digitized 2003 right bank ordinary high-water mark;

THENCE, N. 00°10' W., along the line between sections 5 and 6, 896.94 feet to the corner of sections 5, 6, 31 and 32;

THENCE, N. 89°56' W., along the line between sections 6 and 31, 498.96 feet to the POINT OF BEGINNING, containing +/- 172.23 acres.

BASIS OF BEARINGS: As shown on the official BLM plat, approved March 11, 2009, referenced to the true meridian.

Meaning and intending to describe the parcel derived from the Official Bureau of Land Management plats and field notes of the Dependent Resurvey and Survey of the Arkansas River Bed approved March 11, 2009. The purpose of this description is to describe the wet bed areas as shown on the plat. This is exclusively for use by the Arkansas Riverbed Authority and the Choctaw, Chickasaw and Cherokee Nations of Oklahoma. Accuracy and acreages defined by the original survey documentation.

**Note:** See Exhibit "A" enlargement of the official Bureau of Land Management Plat attached.

David L. Page, Jr. (8/28/20) LS #1566

DAVID L. PAGE, JR. P.L.S.

0-20 20

DATE SIGNED

DAVID 8-28-20 PAGE, JR. 28 1566

OKLAHOMA

OFESSION V

(S.89°00'E.)

(48.77)

5

### ~BASIS OF BEARING~

رو<sup>6</sup>

40

Δı

From

at 2

then

AP

Cor

160,40

As shown on the official BLM plat, approved March 11, 2009, referenced to the true meridian.

### LEGAL DESCRIPTION EXHIBIT

SECTION 7. TOWNSHIP 10 NORTH, RANGE 27 EAST LEFLORE AND SEQUOYAH COUNTY, STATE OF OKLAHOMA.

#### **LEGAL DESCRIPTION:**

A parcel of land situated in section 7 of township 10 north, range 27 east, Indian Meridian, LeFlore and Sequoyah County, Oklahoma, being the wet bed acres of section 7, and being more particularly described as follows:

BEGINNING at the angle point of sections 6 and 7, at the digitized 2003 left bank ordinary high-water mark, upstream along said mark in section 7;

THENCE, upstream along aforesaid mark, S. 25°50' W., 377.52 feet;

THENCE, S. 21°33' W., 851.40 feet;

THENCE, S. 17°21' W., 256.08 feet to the angle point of sections 7 and 12, at the digitized 2003 left bank ordinary high-water mark;

THENCE, S. 00°08' W., along the line between sections 7 and 12, 3908.52 feet to the corner of sections 7, 12, 13 and 18;

THENCE, S. 88°54' E., along the line between sections 7 and 18, 235.62 feet to the angle point of sections 7 and 18, at the digitized 2003 right bank ordinary high-water mark, downstream along said mark in section 7;

THENCE, downstream along aforesaid mark, N. 04°52' E., 1096.26 feet;

THENCE, N. 35°47' E., 34.98 feet;

THENCE, N. 15°46' E., 140.58 feet;

THENCE, N. 06°58' E., 671.88 feet;

THENCE, N. 09°38' E., 285,78 feet:

THENCE, N. 02°07' W., 215.82 feet;

THENCE, N. 17°39' E., 625.68 feet;

THENCE, N. 21°01' E., 854.04 feet;

THENCE, N. 38°27' E., 272.58 feet;

THENCE, N. 23°02' E., 189,42 feet:

THENCE, N. 35°16' E., 348.48 feet;

THENCE, N. 28°41' E., 406.56 feet;

THENCE, N. 03°49' E., 159.72 feet;

THENCE, N. 09°30' E., 154.44 feet;

THENCE, N. 35°16' E., 163.02 feet to the angle point of sections 6 and 7, at the digitized 2003 right bank ordinary high-water mark;

THENCE, N. 89°57' W., along the line between sections 6 and 7, 1213.08 feet to the POINT OF BEGINNING, containing +/- 84.42 acres.

BASIS OF BEARINGS: As shown on the official BLM plat, approved March 11, 2009, referenced to the true meridian.

Meaning and intending to describe the parcel derived from the Official Bureau of Land Management plats and field notes of the Dependent Resurvey and Survey of the Arkansas River Bed approved March 11, 2009. The purpose of this description is to describe the wet bed areas as shown on the plat. This is exclusively for use by the Arkansas Riverbed Authority and the Choctaw, Chickasaw and Cherokee Nations of Oklahoma. Accuracy and acreages defined by the original survey documentation

Note: See Exhibit "A" enlargement of the official Bureau of Land Management Plat attached.

David L. Page, Jr. (8/28/20)

### SURVEYOR'S SPECIAL NOTE:

12

Sec. Cor.

. MEANING AND INTENDING TO DESCRIBE THE PARCEL DERIVED FROM THE OFFICIAL BUREAU OF LAND MANAGEMENT PLATS AND FIELDNOTES OF THE DEPENDENT RESURVEY AND SURVEY OF THE ARKANSAS RIVER BED APPROVED MARCH 11, 2009. THE PURPOSE OF THIS DESCRIPTION IS TO DESCRIBE THE WET BED AREAS AS SHOWN ON THE PLAT. THIS IS EXCLUSIVELY FOR USE BY THE ARKANSAS RIVERBED AUTHORITY AND THE CHOCTAW, CHICKASAW AND CHEROKEE NATIONS OF OKLAHOMA. ACCURACY AND ACREAGES DEFINED BY THE ORIGINAL SURVEY DOCUMENTATION

(S.88°54'E.)

(19.77)

5.89

1897 MC

0

0,00

0.86

31.00

+/- 84.42 Acres

1897 MC

See Detail

9

for Amended Distance

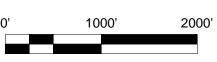
Sec. 7

2. THIS IS NOT A BOUNDARY SURVEY AND IS NOT INTENDED TO BE USED AS A BOUNDARY SURVEY. NO FIELD WORK HAS BEEN DONE AND NO MONUMENTS HAVE BEEN VERIFIED.

### LEGEND

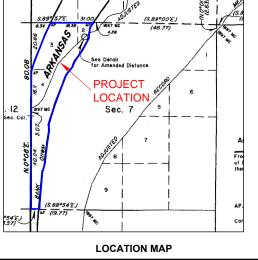
These standard symbols may

CALCULATED AREA LIMITS CALCULATED CORNER



(NOTHING SET)







124 SOUTH 8th AVENUE
DURANT, OKLAHOMA 74701
(580) 920-9101 OR (580) 239-0176
FAX (580) 920-9121

DAVID L. PAGE JR. © 2020 PROFESSIONAL LAND SURVEYOR #1566 C.A. # 1991, EXPIRES 6-30-2021

Surveyor's Seal



DAVID L. PAGE, JR. P.L.S.

DATE SIGNED

### LOCATION

SECTION 7 TOWNSHIP 10 NORTH, RANGE 27 EAST

LEFLORE AND SEQUOYAH COUNTY

#### GENERAL NOTES

SUBJECT TO EASEMENTS AND/OR RIGHTS-OF-WAY, EITHER RECORDED, OF

NO UTILITIES OF ANY KIND HAVE BEEN LOCATED EXCEPT THOSE SHOWN OF THE ABOVE PLAT

CONTROLLING CORNERS FOR THIS LEGAL DESCRIPTION ARE AS INDICATED ON THE LOCATION MAP THIS IS NOT A VALID LEGAL DESCRIPTION WITHOUT THE SURVEYORS ORIGINAL SIGNATURE AND ORIGINAL SEAL

PORTIONS OF THIS PLAT ARE IN COLOR, PHOTO AND ELECTRONIC COPIES O

THIS PLAT MAKE IT INVALID AND MAY ALTER ITS MEANING

THIS EXHIBIT AND LEGAL DESCRIPTION MEETS THE OKLAHOMA MINIMUM STANDARDS FOR THE PRACTICE OF LAND SURVEYING AS ADOPTED BY THE OKLAHOMA STATE BOARD OF LICENSURE FOR PROFESSIONAL ENGINEERS

| NO.   | REVISION/ISSUE | DATE |
|-------|----------------|------|
|       |                |      |
|       |                |      |
|       |                |      |
|       |                |      |
|       |                |      |
|       |                |      |
| ,     |                | ·    |
|       |                |      |
| · · · |                |      |

SURVEY INFORMATION

FIELD WORK PERFORMED: DATE OF LAST SITE VISIT EXHIBIT COMPLETED:

NONE 8-28-20

NONE

Project Name and Address ARKANSAS RIVER EXHIBIT

SECTION 7, TOWNSHIP 10 NORTH, RANGE 27 EAST LEFLORE AND SEQUOYAH COUNTY. STATE OF OKLAHOMA.

SCALE

1"=1000'

SHEET NO.

1 OF 1

DATE 8-28-20

A parcel of land situated in section 7 of township 10 north, range 27 east, Indian Meridian, LeFlore and Sequoyah County, Oklahoma, being the wet bed acres of section 7, and being more particularly described as follows:

BEGINNING at the angle point of sections 6 and 7, at the digitized 2003 left bank ordinary high-water mark, upstream along said mark in section 7;

THENCE, upstream along aforesaid mark, S. 25°50' W., 377.52 feet;

THENCE, S. 21°33' W., 851.40 feet;

THENCE, S. 17°21' W., 256.08 feet to the angle point of sections 7 and 12, at the digitized 2003 left bank ordinary high-water mark;

THENCE, S. 00°08' W., along the line between sections 7 and 12, 3908.52 feet to the corner of sections 7, 12, 13 and 18;

THENCE, S. 88°54' E., along the line between sections 7 and 18, 235.62 feet to the angle point of sections 7 and 18, at the digitized 2003 right bank ordinary high-water mark, downstream along said mark in section 7;

THENCE, downstream along aforesaid mark, N. 04°52' E., 1096.26 feet;

THENCE. N. 35°47' E., 34.98 feet:

THENCE, N. 15°46' E., 140.58 feet;

THENCE, N. 06°58' E., 671.88 feet;

THENCE, N. 09°38' E., 285.78 feet;

THENCE, N. 02°07' W., 215.82 feet;

THENCE. N. 17°39' E., 625.68 feet:

THENCE, N. 21°01' E., 854.04 feet;

THENCE, N. 38°27' E., 272.58 feet;

THENCE, N. 23°02' E., 189.42 feet;

THENCE, N. 35°16' E., 348.48 feet;

THENCE, N. 28°41' E., 406.56 feet;

THENCE, N. 03°49' E., 159.72 feet;

THENCE, N. 09°30' E., 154.44 feet;

THENCE, N. 35°16' E., 163.02 feet to the angle point of sections 6 and 7, at the digitized 2003 right bank ordinary high-water mark;

THENCE, N. 89°57' W., along the line between sections 6 and 7, 1213.08 feet to the POINT OF BEGINNING, containing +/- 84.57 acres.

BASIS OF BEARINGS: As shown on the official BLM plat, approved March 11, 2009, referenced to the true meridian.

Meaning and intending to describe the parcel derived from the Official Bureau of Land Management plats and field notes of the Dependent Resurvey and Survey of the Arkansas River Bed approved March 11, 2009. The purpose of this description is to describe the wet bed areas as shown on the plat. This is exclusively for use by the Arkansas Riverbed Authority and the Choctaw, Chickasaw and Cherokee Nations of Oklahoma. Accuracy and acreages defined by the original survey documentation.

Note: See Exhibit "A" enlargement of the official Bureau of Land Management Plat attached.

David L. Page, Jr. (8/28/20) LS #1566

David J. Page -DAVID L. PAGE, JR. P.L.S. 4456

FESSIONAL

8-28-20 PAGE.

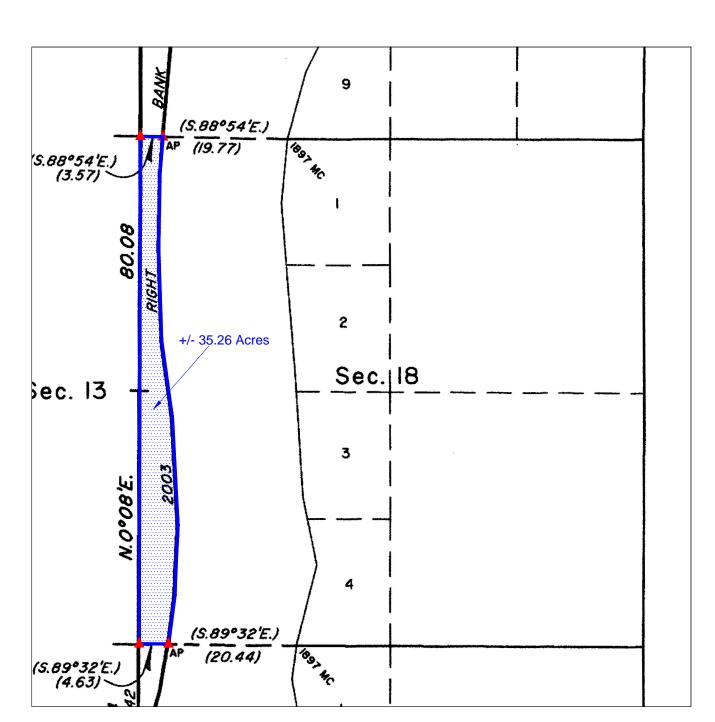
OKLAHOMA

#### ~BASIS OF BEARING~

As shown on the official BLM plat, approved March 11, 2009, referenced to the true meridian.

### LEGAL DESCRIPTION EXHIBIT

SECTION 18, TOWNSHIP 10 NORTH, RANGE 27 EAST LEFLORE AND SEQUOYAH COUNTY, STATE OF OKLAHOMA.



### LEGAL DESCRIPTION:

A parcel of land situated in section 18 of township 10 north, range 27 east, Indian Meridian, LeFlore and Sequoyah County, Oklahoma, being the wet bed acres of section 18, and being more particularly described as follows:

**BEGINNING** at the angle point of sections 7 and 18, at the digitized 2003 right bank ordinary high-water mark, upstream along said mark in section 18:

THENCE, upstream along aforesaid mark, S. 04°52' W., 368.28 feet;

**THENCE,** S. 00°56' W., 790.02 feet;

THENCE, S. 01°45' E., 956.34 feet;

**THENCE,** S. 07°52' E., 826.32 feet;

**THENCE,** S. 03°01' E., 1121.34 feet;

THENCE, S. 02°47' W., 103.62 feet;

THENCE, S. 02°47' W., 339.90 feet;

**THENCE,** S. 02°04' W., 283.14 feet;

THENCE, S. 07°27' W., 489.72 feet;

THENCE, S. 09°49' W., 21.12 feet to the angle point of sections 18 and 19, at the digitized 2003 right bank ordinary high-water mark;

THENCE, N. 89°32' W., along the line between sections 18 and 19, 305.58 feet to the corner of sections 13, 18, 19, and 24;

THENCE, N. 00°08' E., along the line between sections 13 and 18, 5285.28 feet to the corner of sections 7, 12, 13, and 18;

**THENCE,** S. 88°54' E., along the line between sections 7 and 18, 235.62 feet to the **POINT OF BEGINNING**, containing +/- 35.26 acres.

BASIS OF BEARINGS: As shown on the official BLM plat, approved March 11, 2009, referenced to the true meridian.

Meaning and intending to describe the parcel derived from the Official Bureau of Land Management plats and field notes of the Dependent Resurvey and Survey of the Arkansas River Bed approved March 11, 2009. The purpose of this description is to describe the wet bed areas as shown on the plat. This is exclusively for use by the Arkansas Riverbed Authority and the Choctaw, Chickasaw and Cherokee Nations of Oklahoma. Accuracy and acreages defined by the original survey documentation.

Note: See Exhibit "A" enlargement of the official Bureau of Land Management Plat attached

David L. Page, Jr. (8/28/20) LS #1566

### SURVEYOR'S SPECIAL NOTE:

1. MEANING AND INTENDING TO DESCRIBE THE PARCEL DERIVED FROM THE OFFICIAL BUREAU OF LAND MANAGEMENT PLATS AND FIELDNOTES OF THE DEPENDENT RESURVEY AND SURVEY OF THE ARKANSAS RIVER BED APPROVED MARCH 11, 2009. THE PURPOSE OF THIS DESCRIPTION IS TO DESCRIBE THE WET BED AREAS AS SHOWN ON THE PLAT. THIS IS EXCLUSIVELY FOR USE BY THE ARKANSAS RIVERBED AUTHORITY AND THE CHOCTAW, CHICKASAW AND CHEROKEE NATIONS OF OKLAHOMA. ACCURACY AND ACREAGES DEFINED BY THE ORIGINAL SURVEY DOCUMENTATION

2. THIS IS NOT A BOUNDARY SURVEY AND IS NOT INTENDED TO BE USED AS A BOUNDARY SURVEY. NO FIELD WORK HAS BEEN DONE AND NO MONUMENTS HAVE BEEN VERIFIED.

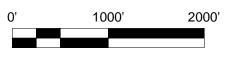
### LEGEND

These standard symbols may be found in the drawing.

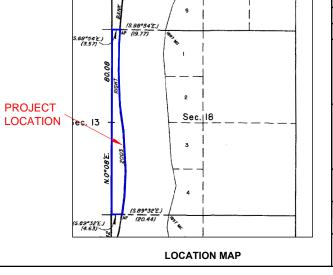
CALCULATED AREA LIMITS

CALCULATED CORNER

(NOTHING SET)







FAGE

124 SOUTH 8th AVENUE DURANT, OKLAHOMA 74701 (580) 920-9101 OR (580) 239-0176 FAX (580) 920-9121

DAVID L. PAGE JR. © 2020 PROFESSIONAL LAND SURVEYOR #1566 C.A. # 1991, EXPIRES 6-30-2021

Surveyor's Seal



DATE SIGNED

David J. Page J DAVID L. PAGE, JR. P.L.S. 45566

LOCATION

SECTION 18 TOWNSHIP 10 NORTH, RANGE 27 EAST

LEFLORE AND SEQUOYAH COUNTY

#### GENERAL NOTES

SUBJECT TO EASEMENTS AND/OR RIGHTS-OF-WAY, EITHER RECORDED, OF IMPLIED, THEREOF.

NO UTILITIES OF ANY KIND HAVE BEEN LOCATED EXCEPT THOSE SHOWN OF THE ABOVE PLAT  $% \left( 1,0\right) =0$ 

CONTROLLING CORNERS FOR THIS LEGAL DESCRIPTION ARE AS INDICATED ON THE LOCATION MAP

THIS IS NOT A VALID LEGAL DESCRIPTION WITHOUT THE SURVEYORS ORIGINAL SIGNATURE AND ORIGINAL SEAL

PORTIONS OF THIS PLAT ARE IN COLOR, PHOTO AND ELECTRONIC COPIES O THIS PLAT MAKE IT INVALID AND MAY ALTER ITS MEANING

THIS EXHIBIT AND LEGAL DESCRIPTION MEETS THE OKLAHOMA MINIMUM STANDARDS FOR THE PRACTICE OF LAND SURVEYING AS ADOPTED BY THE OKLAHOMA STATE BOARD OF LICENSURE FOR PROFESSIONAL ENGINEERS AND LAND SURVEYORS.

| NO. | REVISION/ISSUE | DATE |
|-----|----------------|------|
|     |                |      |
|     |                |      |
|     |                |      |
|     |                |      |
|     |                |      |
|     |                |      |
| ·   |                |      |
| ·   |                |      |
|     |                |      |

SURVEY INFORMATION

FIELD WORK PERFORMED: DATE OF LAST SITE VISIT: EXHIBIT COMPLETED:

NONE 8-28-20

NONE

Project Name and Address
ARKANSAS RIVER EXHIBIT
SECTION 18, TOWNSHIP 10 NORTH, RANGE 27 EAST
LEFLORE AND SEQUOYAH COUNTY. STATE OF

OKLAHOMA.

SHEET NO.

SCALE

1 OF 1

1"=1000'

B-28-20

A parcel of land situated in section 18 of township 10 north, range 27 east, Indian Meridian, LeFlore and Sequoyah County, Oklahoma, being the wet bed acres of section 18, and being more particularly described as follows:

BEGINNING at the angle point of sections 7 and 18, at the digitized 2003 right bank ordinary high-water mark, upstream along said mark in section 18;

THENCE, upstream along aforesaid mark, S. 04°52' W., 368.28 feet;

THENCE, S. 00°56' W., 790.02 feet;

**THENCE,** S. 01°45′ E., 956.34 feet;

THENCE, S. 07°52' E., 826.32 feet;

THENCE, S. 03°01' E., 1121.34 feet;

THENCE, S. 02°47' W., 103.62 feet;

THENCE, S. 02°47' W., 339.90 feet;

THENCE, S. 02°04' W., 283.14 feet;

THENCE, S. 07°27' W., 489.72 feet;

THENCE, S. 09°49' W., 21.12 feet to the angle point of sections 18 and 19, at the digitized 2003 right bank ordinary high-water mark;

THENCE, N. 89°32' W., along the line between sections 18 and 19, 305.58 feet to the corner of sections 13, 18, 19, and 24;

THENCE, N. 00°08' E., along the line between sections 13 and 18, 5285.28 feet to the corner of sections 7, 12, 13, and 18;

THENCE, S. 88°54' E., along the line between sections 7 and 18, 235.62 feet to the POINT OF BEGINNING, containing +/- 35.26 acres.

BASIS OF BEARINGS: As shown on the official BLM plat, approved March 11, 2009, referenced to the true meridian.

Meaning and intending to describe the parcel derived from the Official Bureau of Land Management plats and field notes of the Dependent Resurvey and Survey of the Arkansas River Bed approved March 11, 2009. The purpose of this description is to describe the wet bed areas as shown on the plat. This is exclusively for use by the Arkansas Riverbed Authority and the Choctaw, Chickasaw and Cherokee Nations of Oklahoma. Accuracy and acreages defined by the original survey documentation.

Note: See Exhibit "A" enlargement of the official Bureau of Land Management Plat attached.

David L. Page, Jr. (8/28/20) LS #1566

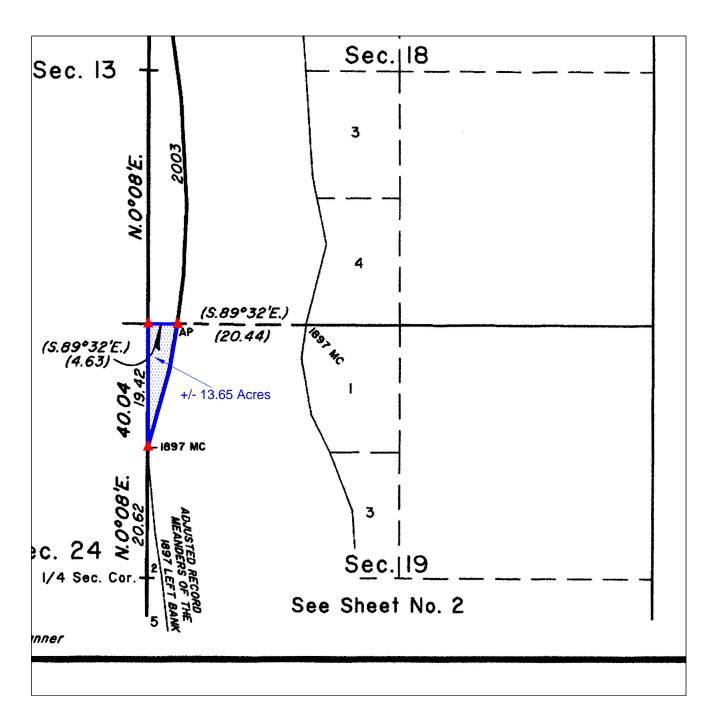
FESSIONAL 8-28-20 PAGE. OKLAHOMA

#### ~BASIS OF BEARING~

As shown on the official BLM plat, approved March 11, 2009, referenced to the true meridian.

### LEGAL DESCRIPTION EXHIBIT

SECTION 19, TOWNSHIP 10 NORTH, RANGE 27 EAST LEFLORE AND SEQUOYAH COUNTY, STATE OF OKLAHOMA.



### **LEGAL DESCRIPTION:**

A parcel of land situated in section 19 of township 10 north, range 27 east, Indian Meridian, LeFlore and Sequoyah County, Oklahoma, being the wet bed acres of section 19, and being more particularly described as follows:

**BEGINNING** at the angle point of sections 18 and 19, at the digitized 2003 right bank ordinary high-water mark, upstream along said mark in section 19;

THENCE, upstream along aforesaid mark, S. 09°49' W., 490.38 feet;

THENCE, S. 15°48' W., 826.98 feet to the 1897 meander corner of sections 19 and 24;

**THENCE,** N. 00°08' E., along the line between sections 19 and 24, 1281.72 feet the corner of sections 13, 18, 19, and 24;

**THENCE**, S. 89°32' E., along the line between sections 18 and 19, 305.58 feet to the **POINT OF BEGINNING**, containing +/- 4.99 acres.

**BASIS OF BEARINGS:** As shown on the official BLM plat, approved March 11, 2009, referenced to the true meridian.

Meaning and intending to describe the parcel derived from the Official Bureau of Land Management plats and field notes of the Dependent Resurvey and Survey of the Arkansas River Bed approved March 11, 2009. The purpose of this description is to describe the wet bed areas as shown on the plat. This is exclusively for use by the Arkansas Riverbed Authority and the Choctaw, Chickasaw and Cherokee Nations of Oklahoma. Accuracy and acreages defined by the original survey documentation.

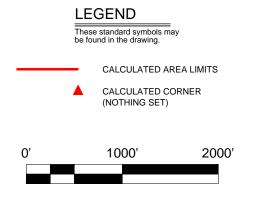
Note: See Exhibit "A" enlargement of the official Bureau of Land Management Plat attached.

David L. Page, Jr. (8/28/20) LS #1566

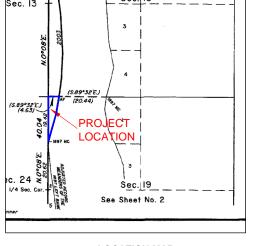
### SURVEYOR'S SPECIAL NOTE:

1. MEANING AND INTENDING TO DESCRIBE THE PARCEL DERIVED FROM THE OFFICIAL BUREAU OF LAND MANAGEMENT PLATS AND FIELDNOTES OF THE DEPENDENT RESURVEY AND SURVEY OF THE ARKANSAS RIVER BED APPROVED MARCH 11, 2009. THE PURPOSE OF THIS DESCRIPTION IS TO DESCRIBE THE WET BED AREAS AS SHOWN ON THE PLAT. THIS IS EXCLUSIVELY FOR USE BY THE ARKANSAS RIVERBED AUTHORITY AND THE CHOCTAW, CHICKASAW AND CHEROKEE NATIONS OF OKLAHOMA. ACCURACY AND ACREAGES DEFINED BY THE ORIGINAL SURVEY DOCUMENTATION.

2. THIS IS NOT A BOUNDARY SURVEY AND IS NOT INTENDED TO BE USED AS A BOUNDARY SURVEY. NO FIELD WORK HAS BEEN DONE AND NO MONUMENTS HAVE BEEN VERIFIED.








LOCATION MAP



124 SOUTH 8th AVENUE
DURANT, OKLAHOMA 74701
(580) 920-9101 OR (580) 239-0176
FAX (580) 920-9121

DAVID L. PAGE JR. © 2020 PROFESSIONAL LAND SURVEYOR #1566 C.A. # 1991, EXPIRES 6-30-2021

Surveyor's Seal



David L. Page

DAVID L. PAGE, JR. P.L.S. #566

DATE SIGNED

LOCATION

SECTION 19 TOWNSHIP 10 NORTH, RANGE 27 EAST

LEFLORE AND SEQUOYAH COUNTY

### GENERAL NOTES

SUBJECT TO EASEMENTS AND/OR RIGHTS-OF-WAY, EITHER RECORDED, O IMPLIED, THEREOF.

NO UTILITIES OF ANY KIND HAVE BEEN LOCATED EXCEPT THOSE SHOWN OF THE ABOVE PLAT

CONTROLLING CORNERS FOR THIS LEGAL DESCRIPTION ARE AS INDICATED ON THE LOCATION MAP

THIS IS NOT A VALID LEGAL DESCRIPTION WITHOUT THE SURVEYORS ORIGINAL SIGNATURE AND ORIGINAL SEAL

PORTIONS OF THIS PLAT ARE IN COLOR, PHOTO AND ELECTRONIC COPIES OF

THIS PLAT MAKE IT INVALID AND MAY ALTER ITS MEANING
THIS EXHIBIT AND LEGAL DESCRIPTION MEETS THE OKLAHOMA MINIMUM

THIS EXHIBIT AND LEGAL DESCRIPTION MEETS THE OKLAHOMA MINIMUM STANDARDS FOR THE PRACTICE OF LAND SURVEYING AS ADOPTED BY THE OKLAHOMA STATE BOARD OF LICENSURE FOR PROFESSIONAL ENGINEERS AND LAND SURVEYORS.

| NO. | REVISION/ISSUE | DATE             |
|-----|----------------|------------------|
|     |                |                  |
|     |                |                  |
|     |                |                  |
|     |                |                  |
|     |                |                  |
|     |                |                  |
|     |                |                  |
|     |                |                  |
|     | •              | , and the second |

SURVEY INFORMATION

FIELD WORK PERFORMED:
DATE OF LAST SITE VISIT:
EXHIBIT COMPLETED:

NONE 8-28-20

NONE

Project Name and Address
ARKANSAS RIVER EXHIBIT
SECTION 19, TOWNSHIP 10 NORTH, RANGE 27 EAST
LEFLORE AND SEQUOYAH COUNTY. STATE OF

OKLAHOMA.

1"=1000'

SHEET NO.

SCALE

1 OF 1

DATE 8-28-20

A parcel of land situated in section 19 of township 10 north, range 27 east, Indian Meridian, LeFlore and Sequoyah County, Oklahoma, being the wet bed acres of section 19, and being more particularly described as follows:

BEGINNING at the angle point of sections 18 and 19, at the digitized 2003 right bank ordinary high-water mark, upstream along said mark in section 19;

THENCE, upstream along aforesaid mark, S. 09°49' W., 490.38 feet;

THENCE, S. 15°48' W., 826.98 feet to the 1897 meander corner of sections 19 and 24;

THENCE, N. 00°08' E., along the line between sections 19 and 24, 1281.72 feet the corner of sections 13, 18, 19, and 24;

THENCE, S. 89°32' E., along the line between sections 18 and 19, 305.58 feet to the POINT OF **BEGINNING**, containing +/- 4.99 acres.

BASIS OF BEARINGS: As shown on the official BLM plat, approved March 11, 2009, referenced to the true meridian.

Meaning and intending to describe the parcel derived from the Official Bureau of Land Management plats and field notes of the Dependent Resurvey and Survey of the Arkansas River Bed approved March 11, 2009. The purpose of this description is to describe the wet bed areas as shown on the plat. This is exclusively for use by the Arkansas Riverbed Authority and the Choctaw, Chickasaw and Cherokee Nations of Oklahoma. Accuracy and acreages defined by the original survey documentation.

Note: See Exhibit "A" enlargement of the official Bureau of Land Management Plat attached.

David L. Page, Jr. (8/28/20) LS #1566

EESSION V

8-28-20 PAGE.

OKLAHOMA