S.89°51'W.

Sec. 13

Sec. | 24

Sec. 25

SEE SHEET No. 10

40.00

S.89°5/W.

35°19'58.24"N. 4 94°37'11.22"W.

1927

23

~BASIS OF BEARING~

R. 26 E.

S

6

R. 25 E.

40.00

As shown on the official BLM plat, approved April 30, 2010, referenced to the true meridian.

LEGAL DESCRIPTION EXHIBIT

SECTION 24, TOWNSHIP 10 NORTH, RANGE 25 EAST LEFLORE AND SEQUOYAH COUNTY. STATE OF OKLAHOMA.

LEGAL DESCRIPTION:

A parcel of land situated in section 24 of township 10 north, range 25 east, Indian Meridian, LeFlore and Sequoyah County, Oklahoma, being the wet bed acres of section 24, and being more particularly described as follows:

BEGINNING at the angle point of sections 19 and 24, at the digitized 2003 left bank ordinary high-water mark, upstream along said mark in section 24;

THENCE, upstream along aforesaid mark, S. 55°07' W., 264.66 feet;

THENCE, S. 38°53' W., 34.98 feet;

THENCE, S. 29°57' W., 14.42 feet;

THENCE, S. 29°57' W., 495.00 feet;

THENCE, S. 32°45' W., 141.24 feet;

THENCE, S. 32°34' W., 372.90 feet;

THENCE, S. 26°18' W., 1127.94 feet;

THENCE, S. 34°52' W., 69.96 feet;

THENCE, S. 34°52' W., 57.42 feet;

THENCE, S. 36°46' W., 281.16 feet;

THENCE, S. 22°52' W., 521.40 feet;

THENCE, S. 33°46' W., 373.56 feet;

THENCE, S. 29°10' W., 228.36 feet to the angle point of sections 24 and 25, at the digitized 2003 left bank ordinary high-water mark;

THENCE, N. 89°55' E., along the line between sections 24 and 25, 2040.72 feet to the corner of sections 19, 24, 25 and 30:

THENCE, N. 00°07' W., along the line between sections 19 and 24, 3382.50 feet to the **POINT OF BEGINNING**, containing +/- 84.78 acres.

BASIS OF BEARINGS: As shown on the official BLM plat, approved April 30, 2010, referenced to the true meridian.

Meaning and intending to describe the parcel derived from the Official Bureau of Land Management plats and field notes of the Dependent Resurvey and Survey of the Arkansas River Bed approved April 30, 2010. The purpose of this description is to describe the wet bed areas as shown on the plat. This is exclusively for use by the Arkansas Riverbed Authority and the Choctaw, Chickasaw and Cherokee Nations of Oklahoma. Accuracy and acreages defined by the original survey documentation.

Note: See Exhibit "A" enlargement of the official Bureau of Land Management Plat attached

David L. Page, Jr. (3/30/21) LS #1566

SURVEYOR'S SPECIAL NOTE:

1. MEANING AND INTENDING TO DESCRIBE THE PARCEL DERIVED FROM THE OFFICIAL BUREAU OF LAND MANAGEMENT PLATS AND FIELDNOTES OF THE DEPENDENT RESURVEY AND SURVEY OF THE ARKANSAS RIVER BED APPROVED APRIL 30, 2010. THE PURPOSE OF THIS DESCRIPTION IS TO DESCRIBE THE WET BED AREAS AS SHOWN ON THE PLAT. THIS IS EXCLUSIVELY FOR USE BY THE ARKANSAS RIVERBED AUTHORITY AND THE CHOCTAW, CHICKASAW AND CHEROKEE NATIONS OF OKLAHOMA. ACCURACY AND ACREAGES DEFINED BY THE ORIGINAL SURVEY DOCUMENTATION

40.02 5.89°55′W.

2. THIS IS NOT A BOUNDARY SURVEY AND IS NOT INTENDED TO BE USED AS A BOUNDARY SURVEY. NO FIELD WORK HAS BEEN DONE AND NO MONUMENTS HAVE BEEN VERIFIED.

These standard symbols may be found in the drawing. CALCULATED AREA LIMITS CALCULATED CORNER

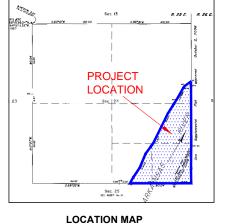
1000'

2000

LEGEND

/- 84.78





CATION WAP



124 SOUTH 8th AVENUE DURANT, OKLAHOMA 74701 (580) 920-9101 OR (580) 239-0176 FAX (580) 920-9121

DAVID L. PAGE JR. © 2021 PROFESSIONAL LAND SURVEYOR #1566 C.A. # 1991, EXPIRES 6-30-2021

Surveyor's Seal



David J. Page / DAVID L. PAGE, JR. P.L.S. #2566

DATE SIGNED

LOCATION

SECTION 24 TOWNSHIP 10 NORTH, RANGE 25 EAST

LEFLORE AND SEQUOYAH COUNTY

GENERAL NOTES

SUBJECT TO EASEMENTS AND/OR RIGHTS-OF-WAY, EITHER RECORDED, OF IMPLIED, THEREOF.

NO UTILITIES OF ANY KIND HAVE BEEN LOCATED EXCEPT THOSE SHOWN ON THE ABOVE PLAT

CONTROLLING CORNERS FOR THIS LEGAL DESCRIPTION ARE AS INDICATED ON THE LOCATION MAP

THIS IS NOT A VALID LEGAL DESCRIPTION WITHOUT THE SURVEYORS ORIGINAL SIGNATURE AND ORIGINAL SEAL

PORTIONS OF THIS PLAT ARE IN COLOR, PHOTO AND ELECTRONIC COPIES OF

THIS PLAT MAKE IT INVALID AND MAY ALTER ITS MEANING
THIS EXHIBIT AND LEGAL DESCRIPTION MEETS THE OKLAHOMA MINIMUM

STANDARDS FOR THE PRACTICE OF LAND SURVEYING AS ADOPTED BY THE OKLAHOMA STATE BOARD OF LICENSURE FOR PROFESSIONAL ENGINEERS AND LAND SURVEYORS.

NO.	REVISION/ISSUE	DATE
		·

SURVEY INFORMATION

FIELD WORK PERFORMED: DATE OF LAST SITE VISIT: EXHIBIT COMPLETED:

NONE 3-30-21

NONE

Project Name and Address
ARKANSAS RIVER EXHIBIT

SECTION 24, TOWNSHIP 10 NORTH, RANGE 25 EAST LEFLORE AND SEQUOYAH COUNTY, STATE OF OKLAHOMA.

SCALE

1"=1000'

SHEET NO.

1 OF 1

DATE 3-30-21

A parcel of land situated in section 24 of township 10 north, range 25 east, Indian Meridian, LeFlore and Sequoyah County, Oklahoma, being the wet bed acres of section 24, and being more particularly described as follows:

BEGINNING at the angle point of sections 19 and 24, at the digitized 2003 left bank ordinary high-water mark, upstream along said mark in section 24;

THENCE, upstream along aforesaid mark, S. 55°07' W., 264.66 feet;

THENCE, S. 38°53' W., 34.98 feet;

THENCE, S. 29°57' W., 14.42 feet;

THENCE, S. 29°57' W., 495.00 feet;

THENCE, S. 32°45' W., 141.24 feet;

THENCE, S. 32°34' W., 372.90 feet;

THENCE, S. 26°18' W., 1127.94 feet;

THENCE, S. 34°52' W., 69.96 feet;

THENCE, S. 34°52' W., 57.42 feet;

THENCE, S. 36°46' W., 281.16 feet;

THENCE, S. 22°52' W., 521.40 feet;

THENCE, S. 33°46' W., 373.56 feet;

THENCE, S. 29°10' W., 228.36 feet to the angle point of sections 24 and 25, at the digitized 2003 left bank ordinary high-water mark;

THENCE, N. 89°55' E., along the line between sections 24 and 25, 2040.72 feet to the corner of sections 19, 24, 25 and 30:

THENCE, N. 00°07' W., along the line between sections 19 and 24, 3382.50 feet to the **POINT OF BEGINNING**, containing +/- 84.78 acres.

BASIS OF BEARINGS: As shown on the official BLM plat, approved April 30, 2010, referenced to the true meridian.

Meaning and intending to describe the parcel derived from the Official Bureau of Land Management plats and field notes of the Dependent Resurvey and Survey of the Arkansas River Bed approved April 30, 2010. The purpose of this description is to describe the wet bed areas as shown on the plat. This is exclusively for use by the Arkansas Riverbed Authority and the Choctaw, Chickasaw and Cherokee Nations of Oklahoma. Accuracy and acreages defined by the original survey documentation.

Note: See Exhibit "A" enlargement of the official Bureau of Land Management Plat attached.

David L. Page, Jr. (3/30/21) LS #1566

DAVID L. PAGE, JR. P.L.S.

0 00 2

DATE SIGNED

3-30-21 PAGE, JR. 5

OKLAHOMA

EESSION

Sec. 24

SEE SHEET No. 9

S.89°55'W.

~BASIS OF BEARING~

R. 26 E.

ď

00

I/4 Sec. Cor.

R. 25 E.

80.04

+/- 314.30 Acres

LEGEND

As shown on the official BLM plat, approved April 30, 2010, referenced to the true meridian.

LEGAL DESCRIPTION EXHIBIT

LEFLORE AND SEQUOYAH COUNTY, STATE OF OKLAHOMA.

Sec. 24

LOCATION MAP

PROJECT

LOCATION

A parcel of land situated in section 25 of township 10 north, range 25 east, Indian Meridian, LeFlore and Sequoyah County, Oklahoma, being the wet bed acres of section 25, and being more particularly described as follows:

BEGINNING at the angle point of sections 24 and 25, at the digitized 2003 left bank ordinary high-water mark, upstream along said mark in section 25:

THENCE, upstream along aforesaid mark, S. 28°21' W., 189.42 feet;

THENCE, S. 26°37' W., 657.36 feet;

THENCE, S. 29°37' W., 174.90 feet;

THENCE, S. 23°56' W., 596.64 feet;

THENCE, S. 38°48' W., 498.30 feet:

THENCE, S. 25°33' W., 430.32 feet;

THENCE, S. 31°15' W., 116.82 feet:

THENCE, S. 33°44' W., 810.48 feet;

THENCE, S. 33°44' W., 231.66 feet;

THENCE, S. 33°44' W., 343.20 feet;

THENCE, S. 00°37' E., along the line between sections 25 and 26, 124.08 feet to the corner of sections 25, 26, 35 and 36;

THENCE, N. 89°58' E., along the line between sections 25 and 36, 2027.52 feet to the angle point of sections 25 and 36, at the digitized 2003 right bank ordinary high-water mark, downstream along said mark in section 25;

THENCE, downstream along aforesaid mark, N. 42°31' E., 700.26 feet;

THENCE, N. 42°31' E., 369.30 feet;

THENCE. N. 45°36' E., 957.66 feet:

THENCE, N. 50°35' E., 836.22 feet;

THENCE, N. 57°01' E., 889.68 feet;

THENCE, N. 57°01' E., 411.18 feet;

THENCE, N. 57°01' E., 54.78 feet;

THENCE, N. 00°07' W., along the line between sections 25 and 30, 2560.338 feet to the corner of sections 19,24, 25 and 30;

314.30 acres.

BASIS OF BEARINGS: As shown on the official BLM plat, approved April 30, 2010, referenced to the true meridian.

Meaning and intending to describe the parcel derived from the Official Bureau of Land Management plats and field notes of the Dependent Resurvey and Survey of the Arkansas River Bed approved April 30, 2010. The purpose of this description is to describe the wet bed areas as shown on the plat. This is exclusively for use by the Arkansas Riverbed Authority and the Choctaw, Chickasaw and Cherokee Nations of Oklahoma. Accuracy and acreages defined by the original survey documentation.

Note: See Exhibit "A" enlargement of the official Bureau of Land Management Plat attached

David L. Page, Jr. (3/30/21)

LEGAL DESCRIPTION:

THENCE, S. 26°37' W., 465.30 feet;

THENCE, S. 22°28' E., 84.48 feet;

THENCE, S. 36°46' W., 836.22 feet; THENCE, S. 41°59' W., 699.60 feet to the angle point of sections 25 and 26, at the digitized 2003 left bank ordinary high-water

THENCE, N. 71°02' E., 11.88 feet to the angle point of sections 25 and 30, at the digitized 2003 right bank ordinary high-water

THENCE, S. 89°55' W., along the line between sections 24 and 25, 2040.72 feet to the POINT OF BEGINNING, containing +/-


LS #1566



124 SOUTH 8th AVENUE DURANT, OKLAHOMA 74701 (580) 920-9101 OR (580) 239-0176 FAX (580) 920-9121

DAVID L. PAGE JR. @ 2021 PROFESSIONAL LAND SURVEYOR #1566 C.A. # 1991, EXPIRES 6-30-2021

Surveyor's Seal



DAVID L. PAGE, JR. P.L.S.

DATE SIGNED

LOCATION

SECTION 25 TOWNSHIP 10 NORTH, RANGE 25 EAST

LEFLORE AND SEQUOYAH COUNTY

GENERAL NOTES

SUBJECT TO EASEMENTS AND/OR RIGHTS-OF-WAY, EITHER RECORDED, OF

NO UTILITIES OF ANY KIND HAVE BEEN LOCATED EXCEPT THOSE SHOWN OF THE ABOVE PLAT

CONTROLLING CORNERS FOR THIS LEGAL DESCRIPTION ARE AS INDICATED ON THE LOCATION MAP

THIS IS NOT A VALID LEGAL DESCRIPTION WITHOUT THE SURVEYORS ORIGINAL SIGNATURE AND ORIGINAL SEAL

PORTIONS OF THIS PLAT ARE IN COLOR, PHOTO AND ELECTRONIC COPIES O THIS PLAT MAKE IT INVALID AND MAY ALTER ITS MEANING

THIS EXHIBIT AND LEGAL DESCRIPTION MEETS THE OKLAHOMA MINIMUM STANDARDS FOR THE PRACTICE OF LAND SURVEYING AS ADOPTED BY THE OKLAHOMA STATE BOARD OF LICENSURE FOR PROFESSIONAL ENGINEERS

NO.	REVISION/ISSUE	DATE
a	THE THE PARTY OF T	

SURVEY INFORMATION

FIELD WORK PERFORMED: DATE OF LAST SITE VISIT: EXHIBIT COMPLETED:

NONE 3-30-21

NONE

Project Name and Address ARKANSAS RIVER EXHIBIT SECTION 25, TOWNSHIP 10 NORTH, RANGE 25 EAST LEFLORE AND SEQUOYAH COUNTY. STATE OF

OKLAHOMA.

1"=1000'

SCALE

SHEET NO.

1 OF 1

3 - 30 - 21



Enlarged Diggram No.

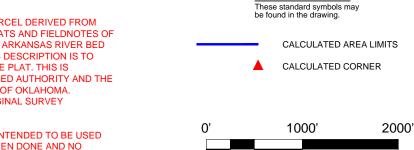
ec. 26

SHEET No. I

. MEANING AND INTENDING TO DESCRIBE THE PARCEL DERIVED FROM THE OFFICIAL BUREAU OF LAND MANAGEMENT PLATS AND FIELDNOTES OF THE DEPENDENT RESURVEY AND SURVEY OF THE ARKANSAS RIVER BED APPROVED APRIL 30, 2010. THE PURPOSE OF THIS DESCRIPTION IS TO DESCRIBE THE WET BED AREAS AS SHOWN ON THE PLAT. THIS IS EXCLUSIVELY FOR USE BY THE ARKANSAS RIVERBED AUTHORITY AND THE CHOCTAW, CHICKASAW AND CHEROKEE NATIONS OF OKLAHOMA. ACCURACY AND ACREAGES DEFINED BY THE ORIGINAL SURVEY DOCUMENTATION

5.89°58'W

2. THIS IS NOT A BOUNDARY SURVEY AND IS NOT INTENDED TO BE USED AS A BOUNDARY SURVEY. NO FIELD WORK HAS BEEN DONE AND NO MONUMENTS HAVE BEEN VERIFIED.



Sec. 36

SEE SHEET No. 18

A parcel of land situated in section 25 of township 10 north, range 25 east, Indian Meridian, LeFlore and Sequoyah County, Oklahoma, being the wet bed acres of section 25, and being more particularly described as follows:

BEGINNING at the angle point of sections 24 and 25, at the digitized 2003 left bank ordinary high-water mark, upstream along said mark in section 25;

THENCE, upstream along aforesaid mark, S. 28°21' W., 189.42 feet;

THENCE, S. 26°37' W., 465.30 feet;

THENCE, S. 26°37' W., 657.36 feet;

THENCE, S. 29°37' W., 174.90 feet;

THENCE, S. 23°56' W., 596.64 feet;

THENCE, S. 38°48' W., 498.30 feet;

THENCE, S. 25°33' W., 430.32 feet;

THENCE, S. 22°28' E., 84.48 feet;

THENCE, S. 31°15' W., 116.82 feet;

THENCE, S. 33°44' W., 810.48 feet;

THENCE, S. 33°44' W., 231.66 feet;

THENCE, S. 33°44' W., 343.20 feet;

THENCE, S. 36°46' W., 836.22 feet;

THENCE, S. 41°59' W., 699.60 feet to the angle point of sections 25 and 26, at the digitized 2003 left bank ordinary high-water mark;

THENCE, S. 00°37' E., along the line between sections 25 and 26, 124.08 feet to the corner of sections 25, 26, 35 and 36;

THENCE, N. 89°58' E., along the line between sections 25 and 36, 2027.52 feet to the angle point of sections 25 and 36, at the digitized 2003 right bank ordinary high-water mark, downstream along said mark in section 25;

THENCE, downstream along aforesaid mark, N. 42°31' E., 700.26 feet;

THENCE, N. 42°31' E., 369.30 feet;

THENCE, N. 45°36' E., 957.66 feet;

THENCE, N. 50°35' E., 836.22 feet;

THENCE, N. 57°01' E., 889.68 feet;

THENCE, N. 57°01' E., 411.18 feet;

THENCE, N. 57°01' E., 54.78 feet;

THENCE, N. 71°02' E., 11.88 feet to the angle point of sections 25 and 30, at the digitized 2003 right bank ordinary high-water mark;

THENCE, N. 00°07' W., along the line between sections 25 and 30, 2560.338 feet to the corner of sections 19,24, 25 and 30;

THENCE, S. 89°55' W., along the line between sections 24 and 25, 2040.72 feet to the POINT OF BEGINNING, containing +/- 314.30 acres.

BASIS OF BEARINGS: As shown on the official BLM plat, approved April 30, 2010, referenced to the true meridian.

Meaning and intending to describe the parcel derived from the Official Bureau of Land Management plats and field notes of the Dependent Resurvey and Survey of the Arkansas River Bed approved April 30, 2010. The purpose of this description is to describe the wet bed areas as shown on the plat. This is exclusively for use by the Arkansas Riverbed Authority and the Choctaw, Chickasaw and Cherokee Nations of Oklahoma. Accuracy and acreages defined by the original survey documentation.

SSIONAL

DAVID

3-30-2 Page, Jr

OKLAHOMA

Note: See Exhibit "A" enlargement of the official Bureau of Land Management Plat attached.

David L. Page, Jr. (3/30/21) LS #1566

LS #1500

3-30-21

DATE SIGNED

Sec. 23

Sec. | 26

Sec. 35

~BASIS OF BEARING~

Sec. 2

SEE SHEET

As shown on the official BLM plat, approved April 30, 2010, referenced to the true meridian.

LEGAL DESCRIPTION EXHIBIT

SECTION 26, TOWNSHIP 10 NORTH, RANGE 25 EAST LEFLORE AND SEQUOYAH COUNTY, STATE OF OKLAHOMA.

LEGAL DESCRIPTION:

A parcel of land situated in section 26 of township 10 north, range 25 east, Indian Meridian, LeFlore and Sequoyah County, Oklahoma, being the wet bed acres of section 25, and being more particularly described as follows:

BEGINNING at the angle point of sections 25 and 26, at the digitized 2003 left bank ordinary high-water mark, upstream along said mark in section 26:

THENCE, upstream along aforesaid mark, S. 42°36' W., 102.30 feet;

THENCE, S. 44°03′ W., 70.62 feet to the angle point of sections 26 and 35, at the digitized 2003 left bank ordinary high-water mark:

THENCE, N. 89°18' E., along the line between sections 26 and 35, 119.46 feet to the corner of sections 25, 26, 35 and 36;

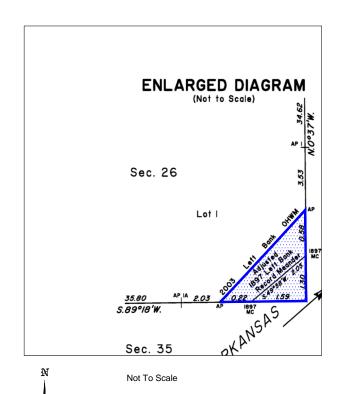
THENCE, N. 00°37' W., along the line between sections 25 and 26, 124.08 feet to the **POINT OF BEGINNING**, containing +/-0.17 acres.

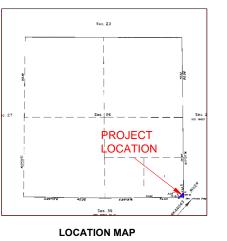
BASIS OF BEARINGS: As shown on the official BLM plat, approved April 30, 2010, referenced to the true meridian.

Meaning and intending to describe the parcel derived from the Official Bureau of Land Management plats and field notes of the Dependent Resurvey and Survey of the Arkansas River Bed approved April 30, 2010. The purpose of this description is to describe the wet bed areas as shown on the plat. This is exclusively for use by the Arkansas Riverbed Authority and the Choctaw, Chickasaw and Cherokee Nations of Oklahoma. Accuracy and acreages defined by the original survey documentation.

Note: See Exhibit "A" enlargement of the official Bureau of Land Management Plat attached.

David L. Page, Jr. (3/30/21) LS #1566







124 SOUTH 8th AVENUE DURANT, OKLAHOMA 74701 (580) 920-9101 OR (580) 239-0176 FAX (580) 920-9121

DAVID L. PAGE JR. © 2021 PROFESSIONAL LAND SURVEYOR #1566 C.A. # 1991, EXPIRES 6-30-2021

Surveyor's Seal



David J. Page

DAVID L. PAGE, JR. P.L.S. #566

DATE SIGNED

LOCATION

SECTION 26 TOWNSHIP 10 NORTH, RANGE 25 EAST

LEFLORE AND SEQUOYAH COUNTY

GENERAL NOTES

SUBJECT TO EASEMENTS AND/OR RIGHTS-OF-WAY, EITHER RECORDED, OF IMPLIED, THEREOF.

NO UTILITIES OF ANY KIND HAVE BEEN LOCATED EXCEPT THOSE SHOWN OF THE ABOVE PLAT

CONTROLLING CORNERS FOR THIS LEGAL DESCRIPTION ARE AS INDICATED ON THE LOCATION MAP

THIS IS NOT A VALID LEGAL DESCRIPTION WITHOUT THE SURVEYORS ORIGINAL SIGNATURE AND ORIGINAL SEAL

PORTIONS OF THIS PLAT ARE IN COLOR, PHOTO AND ELECTRONIC COPIES OF THIS PLAT MAKE IT INVALID AND MAY ALTER ITS MEANING

THIS EXHIBIT AND LEGAL DESCRIPTION MEETS THE OKLAHOMA MINIMUM STANDARDS FOR THE PRACTICE OF LAND SURVEYING AS ADOPTED BY THE OKLAHOMA STATE BOARD OF LICENSURE FOR PROFESSIONAL ENGINEERS AND LAND SURVEYORS.

NO.	REVISION/ISSUE	DATE
, and the second		
SURVEY INFORMATION		

SURVEY INFORMATION

FIELD WORK PERFORMED: DATE OF LAST SITE VISIT: EXHIBIT COMPLETED:

Project Name and Address

NONE 3-30-21

NONE

ARKANSAS RIVER EXHIBIT
SECTION 26, TOWNSHIP 10 NORTH, RANGE 25 EAST
LEFLORE AND SEQUOYAH COUNTY, STATE OF
OKLAHOMA.

1"=1000'

SHEET NO.

DATE

1 OF 1

3-30-21

LEGEND

S.89°/8'W.

These standard symbols may be found in the drawing.

+/- 0.17 Acres

CALCULATED AREA LIMITS

CALCULATED CORNER

0' 1000' 2000'

SURVEYOR'S SPECIAL NOTE:

ec. 27

1. MEANING AND INTENDING TO DESCRIBE THE PARCEL DERIVED FROM THE OFFICIAL BUREAU OF LAND MANAGEMENT PLATS AND FIELDNOTES OF THE DEPENDENT RESURVEY AND SURVEY OF THE ARKANSAS RIVER BED APPROVED APRIL 30, 2010. THE PURPOSE OF THIS DESCRIPTION IS TO DESCRIBE THE WET BED AREAS AS SHOWN ON THE PLAT. THIS IS EXCLUSIVELY FOR USE BY THE ARKANSAS RIVERBED AUTHORITY AND THE CHOCTAW, CHICKASAW AND CHEROKEE NATIONS OF OKLAHOMA. ACCURACY AND ACREAGES DEFINED BY THE ORIGINAL SURVEY DOCUMENTATION.

N.89°10'W.

40.96

2. THIS IS NOT A BOUNDARY SURVEY AND IS NOT INTENDED TO BE USED AS A BOUNDARY SURVEY. NO FIELD WORK HAS BEEN DONE AND NO MONUMENTS HAVE BEEN VERIFIED.

A parcel of land situated in section 26 of township 10 north, range 25 east, Indian Meridian, LeFlore and Sequoyah County, Oklahoma, being the wet bed acres of section 25, and being more particularly described as follows:

BEGINNING at the angle point of sections 25 and 26, at the digitized 2003 left bank ordinary high-water mark, upstream along said mark in section 26;

THENCE, upstream along aforesaid mark, S. 42°36' W., 102.30 feet;

THENCE, S. 44°03' W., 70.62 feet to the angle point of sections 26 and 35, at the digitized 2003 left bank ordinary high-water mark.

THENCE, N. 89°18' E., along the line between sections 26 and 35, 119.46 feet to the corner of sections 25, 26, 35 and 36;

THENCE, N. 00°37' W., along the line between sections 25 and 26, 124.08 feet to the **POINT OF BEGINNING**, containing +/-0.17 acres.

BASIS OF BEARINGS: As shown on the official BLM plat, approved April 30, 2010, referenced to the true meridian.

Meaning and intending to describe the parcel derived from the Official Bureau of Land Management plats and field notes of the Dependent Resurvey and Survey of the Arkansas River Bed approved April 30, 2010. The purpose of this description is to describe the wet bed areas as shown on the plat. This is exclusively for use by the Arkansas Riverbed Authority and the Choctaw, Chickasaw and Cherokee Nations of Oklahoma. Accuracy and acreages defined by the original survey documentation.

Note: See Exhibit "A" enlargement of the official Bureau of Land Management Plat attached.

David L. Page, Jr. (3/30/21) LS #1566

DAVID L. PAGE, JR. P.L.S.

DATE SIGNED

OFESSIONAL

3-30-2| Page, JR 1566

OKLAHOMA

Sec. 25

SEE SHEET No. 10

Sec.

Sec. I

36

S.89°58'W. 4.0

~BASIS OF BEARING~

R. 26 E.

W.C., N.88°53'W.

Sec

B

Z

æ

R. 25 E.

As shown on the official BLM plat, approved April 30, 2010, referenced to the true meridian.

LEGAL DESCRIPTION EXHIBIT

SECTION 36, TOWNSHIP 10 NORTH, RANGE 25 EAST LEFLORE AND SEQUOYAH COUNTY, STATE OF OKLAHOMA.

LEGAL DESCRIPTION:

A parcel of land situated in section 36 of township 10 north, range 25 east, Indian Meridian, LeFlore and Sequoyah County, Oklahoma, being the wet bed acres of section 36, and being more particularly described as follows:

BEGINNING at the angle point of sections 25 and 36, at the digitized 2003 right bank ordinary high-water mark, upstream along said mark in section 36:

THENCE, upstream along aforesaid mark, S. 42°31' W., 38.28 feet;

THENCE, S. 56°03' W., 375.54 feet to the Adjusted 1897 Right Bank Record Meander Line;

THENCE, S. 56°03' W., 56.10 feet;

THENCE, N. 77°52' W., 487.74 feet;

THENCE, S. 45°01' W., 1123.32 feet to the Adjusted 1897 Right Bank Record Meander Line;

THENCE, S. 45°01' W., 89.10 feet;

THENCE, S. 49°13' W., 281.16 feet to the Adjusted 1897 Right Bank Record Meander Line;

THENCE, S. 49°13' W., 141.90 feet to the angle point of sections 35 and 36, at the digitized 2003 right bank ordinary high-water mark;

THENCE, N. 00°29' E., along the line between sections 35 and 36, 1299.54 feet to the corner of sections 25, 26, 35 and 36;

THENCE, N. 89°58' E., along the line between sections 25 and 36, 2027.52 feet to the **POINT OF BEGINNING**, containing +/-23.71 acres.

BASIS OF BEARINGS: As shown on the official BLM plat, approved April 30, 2010, referenced to the true meridian.

Meaning and intending to describe the parcel derived from the Official Bureau of Land Management plats and field notes of the Dependent Resurvey and Survey of the Arkansas River Bed approved April 30, 2010. The purpose of this description is to describe the wet bed areas as shown on the plat. This is exclusively for use by the Arkansas Riverbed Authority and the Choctaw, Chickasaw and Cherokee Nations of Oklahoma. Accuracy and acreages defined by the original survey documentation.

Note: See Exhibit "A" enlargement of the official Bureau of Land Management Plat attached.

David L. Page, Jr. (3/30/21) LS #1566

SURVEYOR'S SPECIAL NOTE:

1. MEANING AND INTENDING TO DESCRIBE THE PARCEL DERIVED FROM THE OFFICIAL BUREAU OF LAND MANAGEMENT PLATS AND FIELDNOTES OF THE DEPENDENT RESURVEY AND SURVEY OF THE ARKANSAS RIVER BED APPROVED APRIL 30, 2010. THE PURPOSE OF THIS DESCRIPTION IS TO DESCRIBE THE WET BED AREAS AS SHOWN ON THE PLAT. THIS IS EXCLUSIVELY FOR USE BY THE ARKANSAS RIVERBED AUTHORITY AND THE CHOCTAW, CHICKASAW AND CHEROKEE NATIONS OF OKLAHOMA. ACCURACY AND ACREAGES DEFINED BY THE ORIGINAL SURVEY DOCUMENTATION

EAST

c. 35

HEET No. 17

T. 10 N.

T. 9 N.

2. THIS IS NOT A BOUNDARY SURVEY AND IS NOT INTENDED TO BE USED AS A BOUNDARY SURVEY. NO FIELD WORK HAS BEEN DONE AND NO MONUMENTS HAVE BEEN VERIFIED.

LEGEND

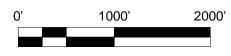
S.89°59'E.

These standard symbols may be found in the drawing.

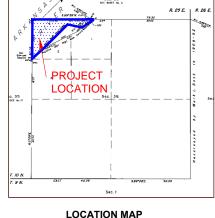
40.09

CALCULATED AREA LIMITS

CALCULATED CORNER







DCATION MAP

FAGE

124 SOUTH 8th AVENUE
DURANT, OKLAHOMA 74701
(580) 920-9101 OR (580) 239-0176
FAX (580) 920-9121

DAVID L. PAGE JR. © 2021 PROFESSIONAL LAND SURVEYOR #1566 C.A. # 1991, EXPIRES 6-30-2021

Surveyor's Seal



David J. Page / DAVID L. PAGE, JR. P.L.S. #5566

DATE SIGNED

LOCATION

SECTION 36 TOWNSHIP 10 NORTH, RANGE 25 EAST

LEFLORE AND SEQUOYAH COUNTY

GENERAL NOTES

SUBJECT TO EASEMENTS AND/OR RIGHTS-OF-WAY, EITHER RECORDED, OF IMPLIED, THEREOF.

NO UTILITIES OF ANY KIND HAVE BEEN LOCATED EXCEPT THOSE SHOWN OF THE ABOVE PLAT

CONTROLLING CORNERS FOR THIS LEGAL DESCRIPTION ARE AS INDICATED ON THE LOCATION MAP

THIS IS NOT A VALID LEGAL DESCRIPTION WITHOUT THE SURVEYORS ORIGINAL SIGNATURE AND ORIGINAL SEAL

PORTIONS OF THIS PLAT ARE IN COLOR, PHOTO AND ELECTRONIC COPIES OF THIS PLAT MAKE IT INVALID AND MAY ALTER ITS MEANING

THIS EXHIBIT AND LEGAL DESCRIPTION MEETS THE OKLAHOMA MINIMUM STANDARDS FOR THE PRACTICE OF LAND SURVEYING AS ADOPTED BY THE OKLAHOMA STATE BOARD OF LICENSURE FOR PROFESSIONAL ENGINEERS AND LAND SURVEYORS.

NO.	REVISION/ISSUE	DATE
,		
, and the second		

SURVEY INFORMATION

FIELD WORK PERFORMED: DATE OF LAST SITE VISIT: EXHIBIT COMPLETED:

NONE 3-30-21

NONE

Project Name and Address ARKANSAS RIVER EXHIBIT SECTION 36, TOWNSHIP 10 NORTH, RANGE 25 EAST LEFLORE AND SEQUOYAH COUNTY, STATE OF

OKLAHOMA.

1"=1000'

SHEET NO.

SCALE

1 OF 1

DATE 3-30-21

A parcel of land situated in section 36 of township 10 north, range 25 east, Indian Meridian, LeFlore and Sequoyah County, Oklahoma, being the wet bed acres of section 36, and being more particularly described as follows:

BEGINNING at the angle point of sections 25 and 36, at the digitized 2003 right bank ordinary high-water mark, upstream along said mark in section 36;

THENCE, upstream along aforesaid mark, S. 42°31' W., 38.28 feet;

THENCE, S. 56°03' W., 375.54 feet to the Adjusted 1897 Right Bank Record Meander Line;

THENCE, S. 56°03' W., 56.10 feet;

THENCE, N. 77°52' W., 487.74 feet;

THENCE, S. 45°01' W., 1123.32 feet to the Adjusted 1897 Right Bank Record Meander Line;

THENCE, S. 45°01' W., 89.10 feet;

THENCE, S. 49°13' W., 281.16 feet to the Adjusted 1897 Right Bank Record Meander Line;

THENCE, S. 49°13' W., 141.90 feet to the angle point of sections 35 and 36, at the digitized 2003 right bank ordinary high-water

THENCE, N. 00°29' E., along the line between sections 35 and 36, 1299.54 feet to the corner of sections 25, 26, 35 and 36;

THENCE, N. 89°58' E., along the line between sections 25 and 36, 2027.52 feet to the POINT OF BEGINNING, containing +/-23.71 acres.

BASIS OF BEARINGS: As shown on the official BLM plat, approved April 30, 2010, referenced to the true meridian.

Meaning and intending to describe the parcel derived from the Official Bureau of Land Management plats and field notes of the Dependent Resurvey and Survey of the Arkansas River Bed approved April 30, 2010. The purpose of this description is to describe the wet bed areas as shown on the plat. This is exclusively for use by the Arkansas Riverbed Authority and the Choctaw, Chickasaw and Cherokee Nations of Oklahoma. Accuracy and acreages defined by the original survey documentation.

Note: See Exhibit "A" enlargement of the official Bureau of Land Management Plat attached.

David L. Page, Jr. (3/30/21) LS #1566

DATE SIGNED

FESSION

PAGE, JR 1566

OKLAHOMA

N.89°10'W.

40.96

~BASIS OF BEARING~

As shown on the official BLM plat, approved April 30, 2010, referenced to the true meridian.

39.64

Sec. 26

SEE SHEET No. II

Sec. 35

Sec. 2

+/- 360.10 Acres

5.89°18'W.

LEGAL DESCRIPTION EXHIBIT

SECTION 35, TOWNSHIP 10 NORTH, RANGE 25 EAST LEFLORE AND SEQUOYAH COUNTY, STATE OF OKLAHOMA

A parcel of land situated in section 35 of township 10 north, range 25 east, Indian Meridian, LeFlore and Sequoyah County, Oklahoma, being the wet bed acres of section 35, and being more particularly described as

BEGINNING at the angle point of sections 26 and 35, at the digitized 2003 left bank ordinary high-water mark, upstream along said mark in section 35;

THENCE, upstream along aforesaid mark, S. 45°04' W., 23.76 feet to the Adjusted 1897 Left Bank Record Meander Line;

THENCE, S. 45°04' W., 10.56 feet;

LEGAL DESCRIPTION:

THENCE, S. 83°30' W., 7.92 feet to the Adjusted 1897 Left Bank Record Meander Line;

THENCE, S. 83°30' W., 52.80 feet:

THENCE, S. 83°30' W., 24.42 feet;

THENCE, S. 46°53' W., 112.86 feet to the Adjusted 1897 Left Bank Record Meander Line;

THENCE, S. 46°53' W., 92.40 feet;

THENCE, S. 49°32' W., 277.86 feet

THENCE, S. 16°07' E., 130.68 feet:

THENCE, S. 34°38' W., 188.76 feet

THENCE, S. 08°17' E., 62.04 feet;

THENCE, S. 76°12' W., 120.12 feet:

THENCE, S. 76°01' W., 213.18 feet THENCE, S. 73°07' W., 368.28 feet;

THENCE, S. 40°32' W., 696.30 feet

THENCE, S. 00°52' W., 91.74 feet;

THENCE, S. 57°28' W., 477.84 feet;

THENCE, S. 57°28' W., 467.94 feet

THENCE, S. 64°23' W., 415.80 feet

THENCE, S. 64°23' W., 1028.28 feet THENCE, S. 65°58' W., 130.68 feet

Sec. 36

T. 10 M

T. 9 N.

SEE SHEET NO

THENCE, S. 67°39' W., 993.30 feet

THENCE, S. 74°54' W., 256.74 feet:

THENCE, N. 60°16' W., 184.80 feet to the angle point between sections 34 and 35, at the digitized 2003 left bank ordinary high-water mark;

THENCE, S. 00°10' W., along the line between sections 34 and 35, 1180.08 feet to the angle point at the Boundary of the Historic Riverbed;

THENCE, along aforesaid boundary, S. 42°35' E., 107.58 feet;

THENCE, S. 42°35' E., 689,70 feet:

THENCE, S. 42°35' E., 399.30 feet;

THENCE, S. 25°12' W., 36.30 feet;

THENCE, S. 63°35' W., 182.82 fee THENCE, S. 02°34' W., 28.38 feet;

THENCE, S. 64°09' W., 81.84 feet, to the angle point of sections 2 and 35 at the Boundary of the Historic Riverbed;

THENCE, S. 90°00° E., along the line between sections 2 and 35, 3655.08 feet to the angle point between sections 2 and 35, at the digitized 2003 right bank ordinary high-water mark,upstream along said mark in section

THENCE, upstream along aforesaid mark, N. 29°13' E., 516.12 feet;

THENCE, N. 29°13' E., 0.66 feet;

THENCE, N. 17°19' E., 632.94 feet:

THENCE, N. 76°10' E., 104.94 feet

THENCE, N. 06°34' E., 234.96 feet

THENCE, N. 06°34' E., 1337.16 feet; THENCE, N. 08°37' E., 394.02 feet:

THENCE, N. 12°18' W., 114.18 feet to the angle point at the Boundary of the Historic Riverbed;

THENCE, N. 12°18' W., 186.12 feet to the Adjusted 1897 Right Bank Record Meander Line

THENCE, N. 12°18' W., 275.88 feet:

THENCE, N. 49°13' E., 352.44 feet to the Boundary of the Historic Riverbed;

THENCE, N. 49°13' E., 244.86 feet to the angle point between sections 35 and 36 at the digitized 2003 right bank ordinary high-water mark;

THENCE, N. 00°29' E., along the line between sections 35 and 36, a distance of 1299.54 feet to the corner of sections 25, 26, 35 and 36;


THENCE, S. 89°18' W., along the line between sections 26 and 35, 119.46 feet to the POINT OF BEGINNING, containing +/- 360.10 acres

BASIS OF BEARINGS: As shown on the official BLM plat, approved April 30, 2010, referenced to the true meridian

Meaning and intending to describe the parcel derived from the Official Bureau of Land Management plats and field notes of the Dependent Resurvey and Survey of the Arkansas River Bed approved April 30, 2010. The purpose of this description is to describe the wet bed areas as shown on the plat. This is exclusively for use by the Arkansas Riverbed Authority and the Choctaw, Chickasaw and Cherokee Nations of Oklahoma

Note: See Exhibit "A" enlargement of the official Bureau of Land Management Plat attached

David L. Page, Jr. (3/30/21) LS #1566



Sec. 26

LOCATION MAP

PROJECT



GENERAL NOTES

LOCATION

SUBJECT TO EASEMENTS AND/OR RIGHTS-OF-WAY, EITHER RECORDED, OF

SECTION 35

TOWNSHIP 10 NORTH, RANGE 25 EAST

LEFLORE AND SEQUOYAH COUNTY

124 SOUTH 8th AVENUE DURANT, OKLAHOMA 74701 (580) 920-9101 OR (580) 239-0176

FAX (580) 920-9121

DAVID L. PAGE JR. © 2021

PROFESSIONAL LAND SURVEYOR #1566 C.A. # 1991, EXPIRES 6-30-2021

ESSION

3-30-21

PAGE, JR.

1566

OKLAHOMA

DAVID L. PAGE, JR. P.L.S.

3-30-2

DATE SIGNED

NO UTILITIES OF ANY KIND HAVE BEEN LOCATED EXCEPT THOSE SHOWN ON THE ABOVE PLAT

CONTROLLING CORNERS FOR THIS LEGAL DESCRIPTION ARE AS INDICATED ON THE LOCATION MAP THIS IS NOT A VALID LEGAL DESCRIPTION WITHOUT THE SURVEYORS ORIGINAL SIGNATURE AND ORIGINAL SEAL

PORTIONS OF THIS PLAT ARE IN COLOR, PHOTO AND ELECTRONIC COPIES O THIS PLAT MAKE IT INVALID AND MAY ALTER ITS MEANING

THIS EXHIBIT AND LEGAL DESCRIPTION MEETS THE OKLAHOMA MINIMUM STANDARDS FOR THE PRACTICE OF LAND SURVEYING AS ADOPTED BY THE OKLAHOMA STATE BOARD OF LICENSURE FOR PROFESSIONAL ENGINEERS

SUE DATE

SURVEY INFORMATION

FIELD WORK PERFORMED: DATE OF LAST SITE VISIT EXHIBIT COMPLETED:

NONE 3-30-21

NONE

Project Name and Address ARKANSAS RIVER EXHIBIT SECTION 35, TOWNSHIP 10 NORTH, RANGE 25 EAST LEFLORE AND SEQUOYAH COUNTY. STATE OF OKLAHOMA.

SCALE 1"=1000' SHEET NO. 1 OF 1 DATE

3-30-21

SURVEYOR'S SPECIAL NOTE:

iver

36,

n 35;

Digitized

Sec. 34

liverbed

nd 35, at

SHEET No

. MEANING AND INTENDING TO DESCRIBE THE PARCEL DERIVED FROM THE OFFICIAL BUREAU OF LAND MANAGEMENT PLATS AND FIELDNOTES OF THE DEPENDENT RESURVEY AND SURVEY OF THE ARKANSAS RIVER BED APPROVED APRIL 30, 2010. THE PURPOSE OF THIS DESCRIPTION IS TO DESCRIBE THE WET BED AREAS AS SHOWN ON THE PLAT. THIS IS EXCLUSIVELY FOR USE BY THE ARKANSAS RIVERBED AUTHORITY AND THE CHOCTAW, CHICKASAW AND CHEROKEE NATIONS OF OKLAHOMA. ACCURACY AND ACREAGES DEFINED BY THE ORIGINAL SURVEY DOCUMENTATION

0

EAST

2. THIS IS NOT A BOUNDARY SURVEY AND IS NOT INTENDED TO BE USED AS A BOUNDARY SURVEY. NO FIELD WORK HAS BEEN DONE AND NO MONUMENTS HAVE BEEN VERIFIED.



CALCULATED CORNER

80.18



A parcel of land situated in section 35 of township 10 north, range 25 east, Indian Meridian, LeFlore and Sequoyah County, Oklahoma, being the wet bed acres of section 35, and being more particularly described as

BEGINNING at the angle point of sections 26 and 35, at the digitized 2003 left bank ordinary high-water mark, upstream along said mark in section 35;

THENCE, upstream along aforesaid mark, S. 45°04' W., 23.76 feet to the Adjusted 1897 Left Bank Record Meander Line;

THENCE, S. 45°04' W., 10.56 feet;

THENCE, S. 83°30' W., 7.92 feet to the Adjusted 1897 Left Bank Record Meander Line;

THENCE, S. 83°30' W., 52.80 feet

THENCE, S. 83°30' W., 24.42 feet;

THENCE, S. 46°53' W., 112.86 feet to the Adjusted 1897 Left Bank Record Meander Line;

THENCE, S. 46°53' W., 92.40 feet

THENCE, S. 49°32' W., 277.86 feet;

THENCE, S. 16°07' F., 130 68 feet:

THENCE, S. 34°38' W., 188.76 feet:

THENCE, S. 08°17' E., 62.04 feet;

THENCE, S. 76°12' W., 120.12 feet;

THENCE, S. 76°01' W., 213.18 feet;

THENCE, S. 73°07' W., 368.28 feet;

THENCE, S. 40°32' W., 696.30 feet;

THENCE, S. 00°52' W., 91.74 feet;

THENCE, S. 57°28' W., 477.84 feet:

THENCE, S. 57°28' W., 467.94 feet;

THENCE, S. 64°23' W., 415.80 feet;

THENCE, S. 64°23' W., 1028,28 feet:

THENCE, S. 65°58' W., 130.68 feet;

THENCE, S. 67°39' W., 993.30 feet;

THENCE, S. 74°54' W., 256.74 feet;

THENCE, N. 60°16' W., 184.80 feet to the angle point between sections 34 and 35, at the digitized 2003 left bank ordinary high-water mark;

THENCE, S. 00°10' W., along the line between sections 34 and 35, 1180.08 feet to the angle point at the Boundary of the Historic Riverbed;

 $\textbf{THENCE,} \ along \ a foresaid \ boundary, \ S. \ 42°35' \ E., \ 107.58 \ feet;$

THENCE, S. 42°35' E., 689.70 feet;;

THENCE, S. 42°35' E., 399.30 feet;

THENCE, S. 25°12' W., 36.30 feet;

THENCE, S. 63°35' W., 182.82 feet

THENCE, S. 02°34' W., 28.38 feet;

 $\textbf{THENCE, S. } 64^{\circ}09^{\circ}\text{ W., } 81.84 \text{ feet, to the angle point of sections 2 and 35 at the Boundary of the Historic Riverbed; } \\$

THENCE, S. 90°00° E., along the line between sections 2 and 35, 3655.08 feet to the angle point between sections 2 and 35, at the digitized 2003 right bank ordinary high-water mark, upstream along said mark in section 35;

David J. Page

DAVID L. PAGE, JR. P.L.S. #7566

THENCE, upstream along aforesaid mark, N. 29°13' E., 516.12 feet;

THENCE, N. 29°13' E., 0.66 feet;

THENCE, N. 17°19' E., 632.94 feet;

THENCE, N. 76°10' E., 104.94 feet;

THENCE, N. 06°34' E., 234.96 feet;

THENCE, N. 06°34' E., 1337.16 feet;

THENCE, N. 08°37' E., 394.02 feet;

THENCE, N. 12°18' W., 114.18 feet to the angle point at the Boundary of the Historic Riverbed;

THENCE, N. 12°18' W., 186.12 feet to the Adjusted 1897 Right Bank Record Meander Line;

THENCE, N. 12°18' W., 275.88 feet;

THENCE, N. 49°13' E., 352.44 feet to the Boundary of the Historic Riverbed;

THENCE, N. 49°13' E., 244.86 feet to the angle point between sections 35 and 36 at the digitized 2003 right bank ordinary high-water mark;

THENCE, N. 00°29' E., along the line between sections 35 and 36, a distance of 1299.54 feet to the corner of sections 25, 26, 35 and 36;

THENCE, S. 89°18' W., along the line between sections 26 and 35, 119.46 feet to the POINT OF BEGINNING, containing +/- 360.10 acres.

BASIS OF BEARINGS: As shown on the official BLM plat, approved April 30, 2010, referenced to the true meridian.

Meaning and intending to describe the parcel derived from the Official Bureau of Land Management plats and field notes of the Dependent Resurvey and Survey of the Arkansas River Bed approved April 30, 2010. The purpose of this description is to describe the wet bed areas as shown on the plat. This is exclusively for use by the Arkansas Riverbed Authority and the Choctaw, Chickasaw and Cherokee Nations of Oklahoma. Accuracy and acreages defined by the original survey documentation.

Note: See Exhibit "A" enlargement of the official Bureau of Land Management Plat attached.



N.89°10'W.

40.96

~BASIS OF BEARING~

As shown on the official BLM plat, approved April 30, 2010, referenced to the true meridian.

39.64

Sec. 36

T. 10 M

T. 9 N.

SEE SHEET N

5

Sec. 26

SEE SHEET No. II

Sec. 35

Sec. 2

5.89°18'W.

LEGAL DESCRIPTION EXHIBIT

SECTION 35, TOWNSHIP 10 NORTH, RANGE 25 EAST LEFLORE AND SEQUOYAH COUNTY, STATE OF OKLAHOMA

BEGINNING at the angle point of sections 34 and 35, at the Boundary of the Historic Riverbed, along said line in section 35;

THENCE, along aforesaid boundary, S. 42°35' E., 107.58 feet;

THENCE, S. 42°35' E., 689.70 feet;;

THENCE, S. 42°35' E., 399.30 feet;

THENCE, S. 25°12' W., 36.30 feet;

THENCE, S. 63°35' W., 182.82 feet;

THENCE, S. 02°34' W., 28.38 feet;

THENCE, S. 64°09' W., 81.84 feet, to the angle point of sections 2 and 35 at the Boundary of the Historic Riverbed;

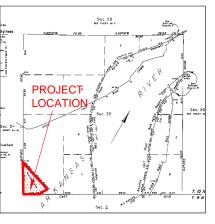
THENCE, N. 90°00' W., along the line between sections 2 and 35, 559.02 feet to the corner of sections 2, 3, 34 and 35;

THENCE, N. 00°10' E., along the line between sections 34 and 35, 1058.64 feet to the POINT OF BEGINNING, containing +/- 11.06 acres.

BASIS OF BEARINGS: As shown on the official BLM plat, approved April 30, 2010, referenced to the true meridian.

Meaning and intending to describe the parcel derived from the Official Bureau of Land Management plats and field notes of the Dependent Resurvey and Survey of the Arkansas River Bed approved April 30, 2010. The purpose of this description is to describe the non-claim wet bed areas as shown on the plat. This is exclusively for use by the Arkansas Riverbed Authority and the Choctaw, Chickasaw and Cherokee Nations of Oklahoma. Accuracy and acreages defined by the original survey documentation.

Note: See Exhibit "A" enlargement of the official Bureau of Land Management Plat attached.





A parcel of land situated in section 35 of township 10 north, range 25 east, Indian Meridian, LeFlore and Sequoyah County, Oklahoma, being the non-claim wet bed acres of section 35, and being more particularly described as follows:

David L. Page, Jr. (3/30/21) LS #1566

SURVEYOR'S SPECIAL NOTE:

iver

36,

n 35;

Digitized

Sec. 34

liverbed

nd 35, at

SHEET No. 16

. MEANING AND INTENDING TO DESCRIBE THE PARCEL DERIVED FROM THE OFFICIAL BUREAU OF LAND MANAGEMENT PLATS AND FIELDNOTES OF THE DEPENDENT RESURVEY AND SURVEY OF THE ARKANSAS RIVER BED APPROVED APRIL 30, 2010. THE PURPOSE OF THIS DESCRIPTION IS TO DESCRIBE THE WET BED AREAS AS SHOWN ON THE PLAT. THIS IS EXCLUSIVELY FOR USE BY THE ARKANSAS RIVERBED AUTHORITY AND THE CHOCTAW, CHICKASAW AND CHEROKEE NATIONS OF OKLAHOMA. ACCURACY AND ACREAGES DEFINED BY THE ORIGINAL SURVEY DOCUMENTATION

-/- 11.06 Acres

D

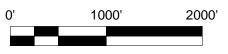
2. THIS IS NOT A BOUNDARY SURVEY AND IS NOT INTENDED TO BE USED AS A BOUNDARY SURVEY. NO FIELD WORK HAS BEEN DONE AND NO MONUMENTS HAVE BEEN VERIFIED.



These standard symbols may

80.18

CALCULATED AREA LIMITS CALCULATED CORNER



LOCATION MAP



124 SOUTH 8th AVENUE DURANT, OKLAHOMA 74701 (580) 920-9101 OR (580) 239-0176 FAX (580) 920-9121

DAVID L. PAGE JR. © 2021 PROFESSIONAL LAND SURVEYOR #1566 C.A. # 1991, EXPIRES 6-30-2021

Surveyor's Seal



DAVID L. PAGE, JR. P.L.S.

DATE SIGNED

LOCATION

SECTION 35 TOWNSHIP 10 NORTH, RANGE 25 EAST

LEFLORE AND SEQUOYAH COUNTY

GENERAL NOTES

SUBJECT TO EASEMENTS AND/OR RIGHTS-OF-WAY, EITHER RECORDED, OF

NO UTILITIES OF ANY KIND HAVE BEEN LOCATED EXCEPT THOSE SHOWN ON THE ABOVE PLAT

CONTROLLING CORNERS FOR THIS LEGAL DESCRIPTION ARE AS INDICATED ON THE LOCATION MAP THIS IS NOT A VALID LEGAL DESCRIPTION WITHOUT THE SURVEYORS ORIGINAL SIGNATURE AND ORIGINAL SEAL

PORTIONS OF THIS PLAT ARE IN COLOR, PHOTO AND ELECTRONIC COPIES O

THIS PLAT MAKE IT INVALID AND MAY ALTER ITS MEANING

THIS EXHIBIT AND LEGAL DESCRIPTION MEETS THE OKLAHOMA MINIMUM STANDARDS FOR THE PRACTICE OF LAND SURVEYING AS ADOPTED BY THE OKLAHOMA STATE BOARD OF LICENSURE FOR PROFESSIONAL ENGINEERS AND LAND SURVEYORS.

NO.	REVISION/ISSUE	DATE
·		·

SURVEY INFORMATION

FIELD WORK PERFORMED: DATE OF LAST SITE VISIT: EXHIBIT COMPLETED:

NONE 3-30-21

NONE

Project Name and Address ARKANSAS RIVER EXHIBIT SECTION 35, TOWNSHIP 10 NORTH, RANGE 25 EAST LEFLORE AND SEQUOYAH COUNTY, STATE OF

OKLAHOMA. SCALE 1"=1000' SHEET NO. 1 OF 1 DATE 3-30-21

A parcel of land situated in section 35 of township 10 north, range 25 east, Indian Meridian, LeFlore and Sequoyah County, Oklahoma, being the non-claim wet bed acres of section 35, and being more particularly described as follows:

BEGINNING at the angle point of sections 34 and 35, at the Boundary of the Historic Riverbed, along said line in section 35;

THENCE, along aforesaid boundary, S. 42°35' E., 107.58 feet;

THENCE, S. 42°35' E., 689.70 feet;;

THENCE, S. 42°35' E., 399.30 feet;

THENCE, S. 25°12' W., 36.30 feet;

THENCE, S. 63°35' W., 182.82 feet;

THENCE, S. 02°34' W., 28.38 feet;

THENCE, S. 64°09' W., 81.84 feet, to the angle point of sections 2 and 35 at the Boundary of the Historic Riverbed;

THENCE, N. 90°00' W., along the line between sections 2 and 35, 559.02 feet to the corner of sections 2, 3, 34 and 35;

THENCE, N. 00°10' E., along the line between sections 34 and 35, 1058.64 feet to the POINT OF BEGINNING, containing +/- 11.06 acres.

BASIS OF BEARINGS: As shown on the official BLM plat, approved April 30, 2010, referenced to the true meridian.

Meaning and intending to describe the parcel derived from the Official Bureau of Land Management plats and field notes of the Dependent Resurvey and Survey of the Arkansas River Bed approved April 30, 2010. The purpose of this description is to describe the non-claim wet bed areas as shown on the plat. This is exclusively for use by the Arkansas Riverbed Authority and the Choctaw, Chickasaw and Cherokee Nations of Oklahoma. Accuracy and acreages defined by the original survey documentation.

Note: See Exhibit "A" enlargement of the official Bureau of Land Management Plat attached.

David L. Page, Jr. (3/30/21) LS #1566

David L. Page / DAVID L. PAGE, JR. P.L.S. 4566

3-30-21

DATE SIGNED

FESSIONAL

3-30-2| Page, JR 1566

OKLAHOMA

79.94

+/- 17.55 Acres

Sec. 27

Sec. | 34

Sec. 3

N.89°57'W.

~BASIS OF BEARING~

S€

SEE S

T. 10 N T. 9 N

As shown on the official BLM plat, approved April 30, 2010, referenced to the true meridian.

LEGAL DESCRIPTION EXHIBIT

SECTION 34, TOWNSHIP 10 NORTH, RANGE 25 EAST LEFLORE AND SEQUOYAH COUNTY, STATE OF OKLAHOMA.

Oklahoma, being the wet bed acres of section 34, and being more particularly described as follows:

BEGINNING at the angle point of sections 34 and 35, at the digitized 2003 left bank ordinary high-water mark, upstream along said mark in section 34:

THENCE, upstream along aforesaid mark, N.60°16' W., 273.90 feet;

THENCE, S. 73°35' W., 423.06 feet;

THENCE, S. 55°56' W., 238.26 feet;

THENCE, S. 63°29' W., 380.82 feet to the Boundary of the Historic Riverbed, at the digitized 2003 left bank ordinary high-water

THENCE, along aforesaid boundary line, S. 11°41' E., 200.64 feet;

THENCE, S. 07°40' E., 49.50 feet;

THENCE, N. 85°32' E., 502.26 feet;

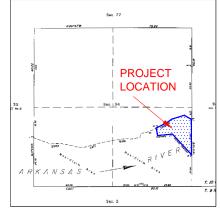
THENCE, S. 42°34' E., 932.58 feet to the angle point of sections 34 and 35, at the Boundary of the Historic Riverbed;

THENCE, N.00°10' E., along the line between sections 25 and 36, 1180.08 feet to the POINT OF BEGINNING, containing +/-

Dependent Resurvey and Survey of the Arkansas River Bed approved April 30, 2010. The purpose of this description is to describe the wet bed areas as shown on the plat. This is exclusively for use by the Arkansas Riverbed Authority and the Choctaw, Chickasaw and Cherokee Nations of Oklahoma. Accuracy and acreages defined by the original survey documentation.

Note: See Exhibit "A" enlargement of the official Bureau of Land Management Plat attached

LS #1566



LOCATION MAP

LEGAL DESCRIPTION:

A parcel of land situated in section 34 of township 10 north, range 25 east, Indian Meridian, LeFlore and Sequoyah County,

17.55 acres.

BASIS OF BEARINGS: As shown on the official BLM plat, approved April 30, 2010, referenced to the true meridian.

Meaning and intending to describe the parcel derived from the Official Bureau of Land Management plats and field notes of the

David L. Page, Jr. (3/30/21)

SURVEYOR'S SPECIAL NOTE: I. MEANING AND INTENDING TO DESCRIBE THE PARCEL DERIVED FROM

33

No. 15

THE OFFICIAL BUREAU OF LAND MANAGEMENT PLATS AND FIELDNOTES OF THE DEPENDENT RESURVEY AND SURVEY OF THE ARKANSAS RIVER BED APPROVED APRIL 30, 2010. THE PURPOSE OF THIS DESCRIPTION IS TO DESCRIBE THE WET BED AREAS AS SHOWN ON THE PLAT. THIS IS EXCLUSIVELY FOR USE BY THE ARKANSAS RIVERBED AUTHORITY AND THE CHOCTAW, CHICKASAW AND CHEROKEE NATIONS OF OKLAHOMA. ACCURACY AND ACREAGES DEFINED BY THE ORIGINAL SURVEY DOCUMENTATION

2003

2. THIS IS NOT A BOUNDARY SURVEY AND IS NOT INTENDED TO BE USED AS A BOUNDARY SURVEY. NO FIELD WORK HAS BEEN DONE AND NO MONUMENTS HAVE BEEN VERIFIED.



These standard symbols may

CALCULATED CORNER


CALCULATED AREA LIMITS



124 SOUTH 8th AVENUE
DURANT, OKLAHOMA 74701
(580) 920-9101 OR (580) 239-0176
FAX (580) 920-9121

DAVID L. PAGE JR. @ 2021 PROFESSIONAL LAND SURVEYOR #1566 C.A. # 1991, EXPIRES 6-30-2021

Surveyor's Seal



DAVID L. PAGE, JR. P.L.S.

DATE SIGNED

LOCATION

SECTION 34 TOWNSHIP 10 NORTH, RANGE 25 EAST

LEFLORE AND SEQUOYAH COUNTY

GENERAL NOTES

SUBJECT TO EASEMENTS AND/OR RIGHTS-OF-WAY, EITHER RECORDED, OF

NO UTILITIES OF ANY KIND HAVE BEEN LOCATED EXCEPT THOSE SHOWN OF THE ABOVE PLAT

CONTROLLING CORNERS FOR THIS LEGAL DESCRIPTION ARE AS INDICATED ON THE LOCATION MAP

THIS IS NOT A VALID LEGAL DESCRIPTION WITHOUT THE SURVEYORS ORIGINAL SIGNATURE AND ORIGINAL SEAL PORTIONS OF THIS PLAT ARE IN COLOR, PHOTO AND ELECTRONIC COPIES O

THIS PLAT MAKE IT INVALID AND MAY ALTER ITS MEANING THIS EXHIBIT AND LEGAL DESCRIPTION MEETS THE OKLAHOMA MINIMUM

STANDARDS FOR THE PRACTICE OF LAND SURVEYING AS ADOPTED BY THE OKLAHOMA STATE BOARD OF LICENSURE FOR PROFESSIONAL ENGINEERS

NO.	REVISION/ISSUE	DATE
, and the second		
CUDUEN INFORMATION		

SURVEY INFORMATION

FIELD WORK PERFORMED: DATE OF LAST SITE VISIT: EXHIBIT COMPLETED:

NONE 3-30-21

NONE

Project Name and Address ARKANSAS RIVER EXHIBIT SECTION 34, TOWNSHIP 10 NORTH, RANGE 25 EAST LEFLORE AND SEQUOYAH COUNTY. STATE OF

> OKLAHOMA. 1"=1000'

SHEET NO. 1 OF 1

DATE

SCALE

3-30-21

A parcel of land situated in section 34 of township 10 north, range 25 east, Indian Meridian, LeFlore and Sequoyah County, Oklahoma, being the wet bed acres of section 34, and being more particularly described as follows:

BEGINNING at the angle point of sections 34 and 35, at the digitized 2003 left bank ordinary high-water mark, upstream along said mark in section 34;

THENCE, upstream along aforesaid mark, N.60°16' W., 273.90 feet;

THENCE, S. 73°35' W., 423.06 feet;

THENCE, S. 55°56' W., 238.26 feet;

THENCE, S. 63°29' W., 380.82 feet to the Boundary of the Historic Riverbed, at the digitized 2003 left bank ordinary high-water mark;

THENCE, along aforesaid boundary line, S. 11°41' E., 200.64 feet;

THENCE, S. 07°40' E., 49.50 feet;

THENCE, N. 85°32' E., 502.26 feet;

THENCE, S. 42°34' E., 932.58 feet to the angle point of sections 34 and 35, at the Boundary of the Historic Riverbed;

THENCE, N.00°10' E., along the line between sections 25 and 36, 1180.08 feet to the POINT OF BEGINNING, containing +/-17.55 acres.

BASIS OF BEARINGS: As shown on the official BLM plat, approved April 30, 2010, referenced to the true meridian.

Meaning and intending to describe the parcel derived from the Official Bureau of Land Management plats and field notes of the Dependent Resurvey and Survey of the Arkansas River Bed approved April 30, 2010. The purpose of this description is to describe the wet bed areas as shown on the plat. This is exclusively for use by the Arkansas Riverbed Authority and the Choctaw, Chickasaw and Cherokee Nations of Oklahoma. Accuracy and acreages defined by the original survey documentation.

Note: See Exhibit "A" enlargement of the official Bureau of Land Management Plat attached.

David L. Page, Jr. (3/30/21) LS #1566

David L. Page / DAVID L. PAGE, JR. P.L.S. #1566

3-30-21

DATE SIGNED

ESSIONA

3-30-2 PAGE, JR 1566

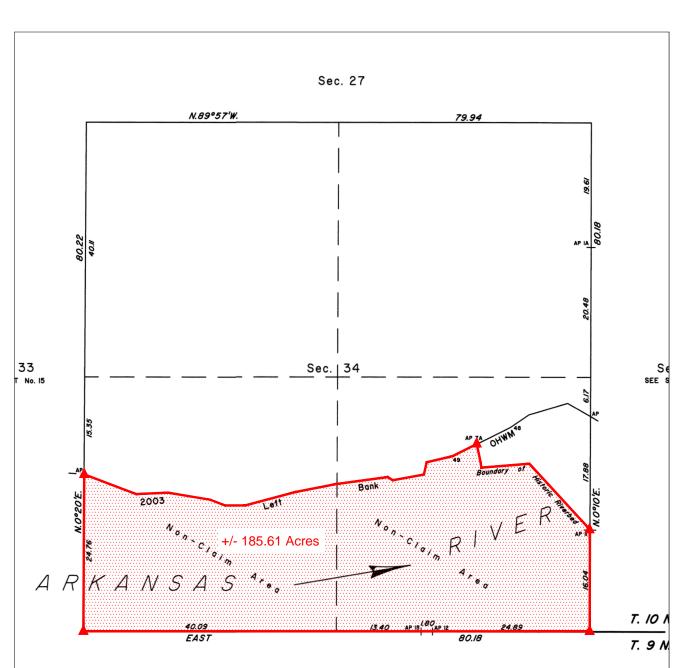
OKLAHOMA

~BASIS OF BEARING~

As shown on the official BLM plat, approved April 30, 2010, referenced to the true meridian.

LEGAL DESCRIPTION EXHIBIT

SECTION 34, TOWNSHIP 10 NORTH, RANGE 25 EAST LEFLORE AND SEQUOYAH COUNTY, STATE OF OKLAHOMA.




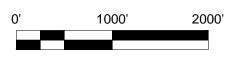
Sec. 3

SURVEYOR'S SPECIAL NOTE:

. MEANING AND INTENDING TO DESCRIBE THE PARCEL DERIVED FROM THE OFFICIAL BUREAU OF LAND MANAGEMENT PLATS AND FIELDNOTES OF THE DEPENDENT RESURVEY AND SURVEY OF THE ARKANSAS RIVER BED APPROVED APRIL 30, 2010. THE PURPOSE OF THIS DESCRIPTION IS TO DESCRIBE THE WET BED AREAS AS SHOWN ON THE PLAT. THIS IS EXCLUSIVELY FOR USE BY THE ARKANSAS RIVERBED AUTHORITY AND THE CHOCTAW, CHICKASAW AND CHEROKEE NATIONS OF OKLAHOMA. ACCURACY AND ACREAGES DEFINED BY THE ORIGINAL SURVEY DOCUMENTATION

2. THIS IS NOT A BOUNDARY SURVEY AND IS NOT INTENDED TO BE USED AS A BOUNDARY SURVEY. NO FIELD WORK HAS BEEN DONE AND NO MONUMENTS HAVE BEEN VERIFIED.





LEGAL DESCRIPTION:

A parcel of land situated in section 34 of township 10 north, range 25 east, Indian Meridian, LeFlore and Sequoyah County, Oklahoma, being the non-claim wet bed acres of section 34, and being more particularly described as follows:

BEGINNING at the angle point of sections 33 and 34, at the digitized 2003 left bank ordinary high-water mark, downstream along said mark in section 34:

THENCE, downstream along aforesaid mark, S. 69°40' E., 592.02 feet;

THENCE, N. 87°14' E., 332.64 feet;

THENCE, S. 80°24' E., 448.00 feet;

THENCE, S. 68°48' E., 164.34 feet;

THENCE, S. 89°56' E., 207.90 feet;

THENCE, N. 75°01' E., 543.84 feet;

THENCE, N. 78°57' E., 434.94 feet

THENCE, N. 82°20' E., 540.54 feet

THENCE, S. 56°32' E., 59.40 feet;

THENCE, N. 79°48' E., 330.66 feet;

THENCE, N. 12°50' E., 132.00 feet:

THENCE, N. 76°44' E., 276.54 feet;

THENCE, N. 63°29' E., 283.14 feet to the Boundary of the Historic Riverbed at the digitized 2003 left bank ordinary high-water mark:

THENCE, along aforesaid boundary, S. 11°41' E., 200.64 feet;

THENCE, S. 07°40' E., 49.50 feet;

THENCE, N. 85°32' E., 502.26 feet;

THENCE, S. 42°34' E., 932.58 feet to the angle point of sections 34 and 35;

THENCE, S. 00°10' W., along the line between sections 34 and 35, 1058.64 feet to the corner of sections 2, 3, 34, and 35;

THENCE, N. 90°00' W., along the line between sections 3 and 34, 5291.18 feet to the corner of sections 3, 4, 33, and 34;

THENCE, N. 00°20' E., along the line between sections 33 and 34, 1633.62 feet to the POINT OF BEGINNING, containing +/-185.61 acres.

BASIS OF BEARINGS: As shown on the official BLM plat, approved April 30, 2010, referenced to the true meridian.

Meaning and intending to describe the parcel derived from the Official Bureau of Land Management plats and field notes of the Dependent Resurvey and Survey of the Arkansas River Bed approved April 30, 2010. The purpose of this description is to describe the non-claim wet bed areas as shown on the plat. This is exclusively for use by the Arkansas Riverbed Authority and the Choctaw, Chickasaw and Cherokee Nations of Oklahoma. Accuracy and acreages defined by the original survey

Note: See Exhibit "A" enlargement of the official Bureau of Land Management Plat attached

David L. Page, Jr. (3/30/21) LS #1566





124 SOUTH 8th AVENUE DURANT, OKLAHOMA 74701 (580) 920-9101 OR (580) 239-0176 FAX (580) 920-9121

DAVID L. PAGE JR. @ 2021 PROFESSIONAL LAND SURVEYOR #1566 C.A. # 1991, EXPIRES 6-30-2021

Surveyor's Seal



DAVID L. PAGE, JR. P.L.S.

DATE SIGNED

LOCATION

PROJECT

LOCATION

LOCATION MAP

SECTION 34 TOWNSHIP 10 NORTH, RANGE 25 EAST

LEFLORE AND SEQUOYAH COUNTY

GENERAL NOTES

SUBJECT TO EASEMENTS AND/OR RIGHTS-OF-WAY, EITHER RECORDED, O

NO UTILITIES OF ANY KIND HAVE BEEN LOCATED EXCEPT THOSE SHOWN OF THE ABOVE PLAT

CONTROLLING CORNERS FOR THIS LEGAL DESCRIPTION ARE AS INDICATED ON THE LOCATION MAP

THIS IS NOT A VALID LEGAL DESCRIPTION WITHOUT THE SURVEYORS ORIGINAL SIGNATURE AND ORIGINAL SEAL

PORTIONS OF THIS PLAT ARE IN COLOR, PHOTO AND ELECTRONIC COPIES O THIS PLAT MAKE IT INVALID AND MAY ALTER ITS MEANING

THIS EXHIBIT AND LEGAL DESCRIPTION MEETS THE OKLAHOMA MINIMUM STANDARDS FOR THE PRACTICE OF LAND SURVEYING AS ADOPTED BY THE OKLAHOMA STATE BOARD OF LICENSURE FOR PROFESSIONAL ENGINEERS AND LAND SURVEYORS.

NO.	REVISION/ISSUE	DATE
, and the second		
SURVEY INFORMATION		

FIELD WORK PERFORMED: DATE OF LAST SITE VISIT EXHIBIT COMPLETED:

NONE 3-30-21

NONE

Project Name and Address ARKANSAS RIVER EXHIBIT SECTION 34, TOWNSHIP 10 NORTH, RANGE 25 EAST LEFLORE AND SEQUOYAH COUNTY. STATE OF OKLAHOMA.

SCALE 1"=1000'

SHEET NO.

1 OF 1

DATE 3-30-21

A parcel of land situated in section 34 of township 10 north, range 25 east, Indian Meridian, LeFlore and Sequoyah County, Oklahoma, being the non-claim wet bed acres of section 34, and being more particularly described as follows:

BEGINNING at the angle point of sections 33 and 34, at the digitized 2003 left bank ordinary high-water mark, downstream along said mark in section 34;

THENCE, downstream along aforesaid mark, S. 69°40' E., 592.02 feet;

THENCE, N. 87°14' E., 332.64 feet;

THENCE, S. 80°24' E., 448.00 feet;

THENCE, S. 68°48' E., 164.34 feet;

THENCE, S. 89°56' E., 207.90 feet;

THENCE, N. 75°01' E., 543.84 feet;

THENCE, N. 78°57' E., 434.94 feet;

THENCE, N. 82°20' E., 540.54 feet;

THENCE, S. 56°32' E., 59.40 feet;

THENCE, N. 79°48' E., 330.66 feet;

THENCE, N. 12°50' E., 132.00 feet;

THENCE, N. 76°44' E., 276.54 feet;

THENCE, N. 63°29' E., 283.14 feet to the Boundary of the Historic Riverbed at the digitized 2003 left bank ordinary high-water

THENCE, along aforesaid boundary, S. 11°41' E., 200.64 feet;

THENCE, S. 07°40' E., 49.50 feet;

THENCE, N. 85°32' E., 502.26 feet;

THENCE, S. 42°34' E., 932.58 feet to the angle point of sections 34 and 35;

THENCE, S. 00°10' W., along the line between sections 34 and 35, 1058.64 feet to the corner of sections 2, 3, 34, and 35;

THENCE, N. 90°00' W., along the line between sections 3 and 34, 5291.18 feet to the corner of sections 3, 4, 33, and 34;

THENCE, N. 00°20' E., along the line between sections 33 and 34, 1633.62 feet to the POINT OF BEGINNING, containing +/-185.61 acres.

BASIS OF BEARINGS: As shown on the official BLM plat, approved April 30, 2010, referenced to the true meridian.

Meaning and intending to describe the parcel derived from the Official Bureau of Land Management plats and field notes of the Dependent Resurvey and Survey of the Arkansas River Bed approved April 30, 2010. The purpose of this description is to describe the non-claim wet bed areas as shown on the plat. This is exclusively for use by the Arkansas Riverbed Authority and the Choctaw, Chickasaw and Cherokee Nations of Oklahoma. Accuracy and acreages defined by the original survey documentation.

Note: See Exhibit "A" enlargement of the official Bureau of Land Management Plat attached.

David L. Page, Jr. (3/30/21) LS #1566

David L. Page / DAVID L. PAGE, JR. P.L.S. #1566

ESSIONAL OKLAHOMA

Sec. 28

SEE SHEET No. 12

Sec. 4

S.89°53'W. 35.16

· Ans

EAST

~BASIS OF BEARING~

Sec. 3 SEE SHEET

T. 10

T. 9

As shown on the official BLM plat, approved April 30, 2010, referenced to the true meridian.

LEGAL DESCRIPTION EXHIBIT

SECTION 33, TOWNSHIP 10 NORTH, RANGE 25 EAST LEFLORE AND SEQUOYAH COUNTY, STATE OF OKLAHOMA.

A parcel of land situated in section 33 of township 10 north, range 25 east, Indian Meridian, LeFlore and Sequoyah County,

BEGINNING at the angle point of sections 33 and 34, at the digitized 2003 left bank ordinary high-water mark, upstream along

THENCE, upstream along aforesaid mark, N. 85°48' W., 693.66 feet;

THENCE, N. 65°56' W., 271.92 feet;

THENCE, N. 87°50' W., 161.70 feet;

THENCE. N. 38°06' W., 62.04 feet:

THENCE, N. 02°15' E., 96.36 feet;

THENCE, S. 88°56' W., 108.24 feet;

THENCE, N. 84°51' W., 38.94 feet to the Boundary of the Historic Riverbed at the digitized 2003 left bank ordinary high-water

THENCE, S. 21°11' E., 3.96 feet;

THENCE, S. 06°38' W., 94.38 feet;

THENCE, S. 67°03' E., 186.78 feet;

THENCE, S. 27°40' E., 318.78 feet;

THENCE, S. 37°35' E., 141.90 feet;

THENCE, S. 24°35' E., 244.86 feet;

THENCE, S. 47°25' E.,219.12 feet;

THENCE, S. 26°36' E., 161.04 feet;

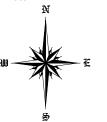
THENCE, N. 90°00' E., along the line between sections 4 and 33, 115.50 feet to the corner of sections 3, 4, 33 and 34;

24.12 acres.

BASIS OF BEARINGS: As shown on the official BLM plat, approved April 30, 2010, referenced to the true meridian.

describe the non-claim wet bed areas as shown on the plat. This is exclusively for use by the Arkansas Riverbed Authority and

Note: See Exhibit "A" enlargement of the official Bureau of Land Management Plat attached.



LEGAL DESCRIPTION:

Oklahoma, being the non-claim wet bed acres of section 33, and being more particularly described as follows:

said mark in section 33;

mark, thence along aforesaid boundary;

THENCE, S. 49°52' E., 84.48 feet;

THENCE, S. 25°34' E., 123,42 feet:

THENCE, S. 08°37' E., 249.48 feet;

THENCE, S. 30°40' E., 530.64 feet to the angle point between sections 4 and 33;

THENCE, N. 00°20' E., along the line between sections 33 and 34, 1634.16 feet to the POINT OF BEGINNING, containing +/-

Meaning and intending to describe the parcel derived from the Official Bureau of Land Management plats and field notes of the Dependent Resurvey and Survey of the Arkansas River Bed approved April 30, 2010. The purpose of this description is to the Choctaw, Chickasaw and Cherokee Nations of Oklahoma. Accuracy and acreages defined by the original survey



David L. Page, Jr. (3/30/21) LS #1566



124 SOUTH 8th AVENUE DURANT, OKLAHOMA 74701 (580) 920-9101 OR (580) 239-0176 FAX (580) 920-9121

DAVID L. PAGE JR. @ 2021 PROFESSIONAL LAND SURVEYOR #1566 C.A. # 1991, EXPIRES 6-30-2021

Surveyor's Seal



DAVID L. PAGE, JR. P.L.S.

DATE SIGNED

LOCATION

Sec. 28

LOCATION MAP

PROJECT

LOCATION

SECTION 33 TOWNSHIP 10 NORTH, RANGE 25 EAST

LEFLORE AND SEQUOYAH COUNTY

GENERAL NOTES

SUBJECT TO EASEMENTS AND/OR RIGHTS-OF-WAY, EITHER RECORDED, OF

NO UTILITIES OF ANY KIND HAVE BEEN LOCATED EXCEPT THOSE SHOWN ON THE ABOVE PLAT

CONTROLLING CORNERS FOR THIS LEGAL DESCRIPTION ARE AS INDICATED ON THE LOCATION MAP

THIS IS NOT A VALID LEGAL DESCRIPTION WITHOUT THE SURVEYORS ORIGINAL SIGNATURE AND ORIGINAL SEAL

PORTIONS OF THIS PLAT ARE IN COLOR, PHOTO AND ELECTRONIC COPIES OF

THIS EXHIBIT AND LEGAL DESCRIPTION MEETS THE OKLAHOMA MINIMUM STANDARDS FOR THE PRACTICE OF LAND SURVEYING AS ADOPTED BY THE OKLAHOMA STATE BOARD OF LICENSURE FOR PROFESSIONAL ENGINEERS

NO.	REVISION/ISSUE	DATE
CHEVEN INFORMATION		

SURVEY INFORMATION

FIELD WORK PERFORMED: DATE OF LAST SITE VISIT: EXHIBIT COMPLETED:

NONE 3-30-21

NONE

Project Name and Address ARKANSAS RIVER EXHIBIT SECTION 33, TOWNSHIP 10 NORTH, RANGE 25 EAST LEFLORE AND SEQUOYAH COUNTY, STATE OF

OKLAHOMA. SCALE 1"=1000' SHEET NO. 1 OF 1 DATE 3 - 30 - 21

2000' 1000'

CALCULATED AREA LIMITS

CALCULATED CORNER

LEGEND

These standard symbols may

+/- 24.12 Acres

OHWM

2. THIS IS NOT A BOUNDARY SURVEY AND IS NOT INTENDED TO BE USED AS A BOUNDARY SURVEY. NO FIELD WORK HAS BEEN DONE AND NO MONUMENTS HAVE BEEN VERIFIED.

. MEANING AND INTENDING TO DESCRIBE THE PARCEL DERIVED FROM

THE OFFICIAL BUREAU OF LAND MANAGEMENT PLATS AND FIELDNOTES OF

EXCLUSIVELY FOR USE BY THE ARKANSAS RIVERBED AUTHORITY AND THE CHOCTAW, CHICKASAW AND CHEROKEE NATIONS OF OKLAHOMA.

THE DEPENDENT RESURVEY AND SURVEY OF THE ARKANSAS RIVER BED

APPROVED APRIL 30, 2010. THE PURPOSE OF THIS DESCRIPTION IS TO

DESCRIBE THE WET BED AREAS AS SHOWN ON THE PLAT. THIS IS

ACCURACY AND ACREAGES DEFINED BY THE ORIGINAL SURVEY

heet No. 14 -tion 32 ed Diagram)

SURVEYOR'S SPECIAL NOTE:

DOCUMENTATION

A parcel of land situated in section 33 of township 10 north, range 25 east, Indian Meridian, LeFlore and Sequoyah County, Oklahoma, being the non-claim wet bed acres of section 33, and being more particularly described as follows:

BEGINNING at the angle point of sections 33 and 34, at the digitized 2003 left bank ordinary high-water mark, upstream along said mark in section 33;

THENCE, upstream along aforesaid mark, N. 85°48' W., 693.66 feet;

THENCE, N. 65°56' W., 271.92 feet;

THENCE, N. 87°50' W., 161.70 feet;

THENCE, N. 38°06' W., 62.04 feet;

THENCE, N. 02°15' E., 96.36 feet;

THENCE, S. 88°56' W., 108.24 feet;

THENCE, N. 84°51' W., 38.94 feet to the Boundary of the Historic Riverbed at the digitized 2003 left bank ordinary high-water mark, thence along aforesaid boundary;

THENCE, S. 21°11' E., 3.96 feet;

THENCE, S. 06°38' W., 94.38 feet;

THENCE, S. 67°03' E., 186.78 feet;

THENCE, S. 27°40' E., 318.78 feet;

THENCE, S. 37°35' E., 141.90 feet;

THENCE, S. 24°35' E., 244.86 feet;

THENCE, S. 49°52' E., 84.48 feet;

THENCE, S. 25°34' E., 123.42 feet;

THENCE, S. 08°37' E., 249.48 feet;

THENCE, S. 47°25' E.,219.12 feet;

THENCE, S. 26°36' E., 161.04 feet;

THENCE, S. 30°40' E., 530.64 feet to the angle point between sections 4 and 33;

THENCE, N. 90°00' E., along the line between sections 4 and 33, 115.50 feet to the corner of sections 3, 4, 33 and 34;

THENCE, N. 00°20' E., along the line between sections 33 and 34, 1634.16 feet to the POINT OF BEGINNING, containing +/-24.12 acres.

BASIS OF BEARINGS: As shown on the official BLM plat, approved April 30, 2010, referenced to the true meridian.

Meaning and intending to describe the parcel derived from the Official Bureau of Land Management plats and field notes of the Dependent Resurvey and Survey of the Arkansas River Bed approved April 30, 2010. The purpose of this description is to describe the non-claim wet bed areas as shown on the plat. This is exclusively for use by the Arkansas Riverbed Authority and the Choctaw, Chickasaw and Cherokee Nations of Oklahoma. Accuracy and acreages defined by the original survey documentation.

Note: See Exhibit "A" enlargement of the official Bureau of Land Management Plat attached.

David L. Page, Jr. (3/30/21) LS #1566

OFESSION A PAGE, JR 1566 OKLAHOMA

Sec. 28

SEE SHEET No. 12

Sec

Sec. 4

+/- 285.91 Acres

EAST

S.89°53'W.

35.16

~BASIS OF BEARING~

Sec. 3

T. 10

T. 9

SEE SHEET

OHWM

As shown on the official BLM plat, approved April 30, 2010, referenced to the true meridian.

LEGAL DESCRIPTION EXHIBIT

SECTION 33, TOWNSHIP 10 NORTH, RANGE 25 EAST LEFLORE AND SEQUOYAH COUNTY, STATE OF OKLAHOMA.

LEGAL DESCRIPTION:

A parcel of land situated in section 33 of township 10 north, range 25 east, Indian Meridian, LeFlore and Sequoyah County, Oklahoma, being the wet bed acres of section 33, and being more particularly described as follows:

BEGINNING at the angle point of sections 4 and 34, at the digitized 2003 left bank ordinary high-water mark, downstream along said mark in section 33;

THENCE, downstream along aforesaid mark, S. 38°29' E., 424.38 feet to the Adjusted 1897 Right Bank Record Meander Line:

THENCE. S. 38°29' E., 510.18 feet:

THENCE, S. 58°42' E., 1252.68 feet;

THENCE, S. 58°41' E., 585.42 feet;

THENCE, S. 48°23' E., 872.52 feet;

THENCE, S. 56°42' E., 466.62 feet;

THENCE, S. 61°01' E., 122.10 feet to the Adjusted 1897 Left Bank Record Meander Line;

THENCE, S. 63°32' E., 545.16 feet;

THENCE, S. 84°51' E., 214.50 feet to the Boundary of the Historic Riverbed at the digitized 2003 left bank ordinary high-water mark, thence along aforesaid boundary;

THENCE, S. 21°11' E., 3.96 feet;

THENCE, S. 06°38' W., 94.38 feet;

THENCE, S. 67°03' E., 186.78 feet; **THENCE,** S. 27°40' E., 318.78 feet;

THENCE. S. 37°35' E., 141.90 feet:

THENCE, S. 24°35' E., 244.86 feet;

THENCE, S. 49°52' E., 84.48 feet;

THENCE, S. 25°34' E., 123.42 feet;

THENCE, S. 08°37' E., 249.48 feet; THENCE, S. 47°25' E., 219.12 feet:

THENCE, S. 26°36' E., 161.04 feet;

THENCE, S. 30°40' E., 530.64 feet to the angle point between sections 4 and 33;

THENCE, N. 90°00' W., along the line between sections 4 and 33, 2880.24 feet to the digitized 2003 right bank ordinary high-water mark, upstream along said mark in section 33;

Sec. 28 WE RICET 16.18

LOCATION MAP

PROJECT

LOCATION

THENCE, upstream along aforesaid mark, N. 30°02' W., 155.76 feet;

THENCE, N. 24°13' W., 296.34 feet;

THENCE, N. 11°33' W., 109.56 feet;

THENCE, N. 35°44' W., 141.24 feet;

THENCE, S. 86°53' W., 92.40 feet;

THENCE, S. 16°15' W., 64.68 feet;

THENCE, S. 78°15' W., 73.92 feet;

THENCE, N. 68°33' W., 75.24 feet;

THENCE, N. 24°50' W., 115.50 feet;

THENCE, S. 49°46' W., 215.16 feet;

THENCE, S. 71°40' W., 188.10 feet to the Adjusted 1897 Left Bank Record Meander Line;

THENCE, S. 71°40' W., 91.74 feet;

THENCE, S. 83°54' W., 82.50 feet to the Boundary of the Historic Riverbed;

THENCE, S. 83°54' W., 140.58 feet;

THENCE, N. 31°10' W., 209.88 feet;

THENCE, N. 71°05' W., 177.54 feet;

THENCE, N. 66°16' W., 500.28 feet;

THENCE, N. 78°56' W., 307.56 feet to the angle point between sections 32 and 33;

THENCE, N. 00°12' E., along the line between sections 32 and 33, 1545.72 feet to the digitized 2003 right bank ordinary high-water mark, upstream along said mark in section 33;

THENCE, upstream along said mark, N. 77°52' E., 44.22 feet;

 $\textbf{THENCE,} \ \ N.\ 43^{\circ}15'\ W.,\ 62.70\ feet\ the\ angle\ point\ between\ sections\ 32\ and\ 33;$

THENCE, N. 00°12' E., along the line between sections 32 and 33, 2265.78 feet to the POINT OF BEGINNING, containing +/- 285.91 acres.

BASIS OF BEARINGS: As shown on the official BLM plat, approved April 30, 2010, referenced to the true meridian.

Meaning and intending to describe the parcel derived from the Official Bureau of Land Management plats and field notes of the Dependent Resurvey and Survey of the Arkansas River Bed approved April 30, 2010. The purpose of this description is to describe the wet bed areas as shown on the plat. This is exclusively for use by the Arkansas Riverbed Authority and the Choctaw, Chickasaw and Cherokee Nations of Oklahoma. Accuracy and acreages defined by the original survey documentation.

Note: See Exhibit "A" enlargement of the official Bureau of Land Management Plat attached

David L. Page, Jr. (3/30/21) LS #1566



124 SOUTH 8th AVENUE DURANT, OKLAHOMA 74701 (580) 920-9101 OR (580) 239-0176 FAX (580) 920-9121

DAVID L. PAGE JR. © 2021 PROFESSIONAL LAND SURVEYOR #1566 C.A. # 1991, EXPIRES 6-30-2021

Surveyor's Seal



David L. Page

DAVID L. PAGE, JR. P.L.S. 45566

DATE SIGNED

LOCATION

SECTION 33 TOWNSHIP 10 NORTH, RANGE 25 EAST

LEFLORE AND SEQUOYAH COUNTY

GENERAL NOTES

SUBJECT TO EASEMENTS AND/OR RIGHTS-OF-WAY, EITHER RECORDED, O IMPLIED, THEREOF.

NO UTILITIES OF ANY KIND HAVE BEEN LOCATED EXCEPT THOSE SHOWN OF THE ABOVE PLAT

CONTROLLING CORNERS FOR THIS LEGAL DESCRIPTION ARE AS INDICATED ON THE LOCATION MAP

THIS IS NOT A VALID LEGAL DESCRIPTION WITHOUT THE SURVEYORS ORIGINAL SIGNATURE AND ORIGINAL SEAL

PORTIONS OF THIS PLAT ARE IN COLOR, PHOTO AND ELECTRONIC COPIES O THIS PLAT MAKE IT INVALID AND MAY ALTER ITS MEANING

THIS EXHIBIT AND LEGAL DESCRIPTION MEETS THE OKLAHOMA MINIMUM STANDARDS FOR THE PRACTICE OF LAND SURVEYING AS ADOPTED BY THE OKLAHOMA STATE BOARD OF LICENSURE FOR PROFESSIONAL ENGINEERS AND LAND SURVEYORS.

NO.	REVISION/ISSUE	DATE

SURVEY INFORMATION

FIELD WORK PERFORMED:
DATE OF LAST SITE VISIT:
EXHIBIT COMPLETED:

NONE 3-30-21

NONE

Project Name and Address
ARKANSAS RIVER EXHIBIT

SECTION 33, TOWNSHIP 10 NORTH, RANGE 25 EAST LEFLORE AND SEQUOYAH COUNTY, STATE OF OKLAHOMA.

1"=1000'

SHEET NO.

SCALE

1 OF 1

3-30-21


SURVEYOR'S SPECIAL NOTE:

. S.D.O.

heet No. 14 tion 32 ed Diagram)

1. MEANING AND INTENDING TO DESCRIBE THE PARCEL DERIVED FROM THE OFFICIAL BUREAU OF LAND MANAGEMENT PLATS AND FIELDNOTES OF THE DEPENDENT RESURVEY AND SURVEY OF THE ARKANSAS RIVER BED APPROVED APRIL 30, 2010. THE PURPOSE OF THIS DESCRIPTION IS TO DESCRIBE THE WET BED AREAS AS SHOWN ON THE PLAT. THIS IS EXCLUSIVELY FOR USE BY THE ARKANSAS RIVERBED AUTHORITY AND THE CHOCTAW, CHICKASAW AND CHEROKEE NATIONS OF OKLAHOMA. ACCURACY AND ACREAGES DEFINED BY THE ORIGINAL SURVEY DOCUMENTATION

2. THIS IS NOT A BOUNDARY SURVEY AND IS NOT INTENDED TO BE USED AS A BOUNDARY SURVEY. NO FIELD WORK HAS BEEN DONE AND NO MONUMENTS HAVE BEEN VERIFIED.



1000'

2000'

A parcel of land situated in section 33 of township 10 north, range 25 east, Indian Meridian, LeFlore and Sequoyah County, Oklahoma, being the wet bed acres of section 33, and

BEGINNING at the angle point of sections 4 and 34, at the digitized 2003 left bank ordinary high-water mark, downstream along said mark in section 33;

THENCE, downstream along aforesaid mark, S. 38°29' E., 424.38 feet to the Adjusted 1897 Right Bank Record Meander Line;

THENCE, S. 38°29' E., 510.18 feet;

THENCE, S. 58°42' E., 1252.68 feet;

THENCE, S. 58°41' E., 585.42 feet;

THENCE, S. 48°23' E., 872.52 feet;

THENCE, S. 56°42' E., 466.62 feet;

THENCE, S. 61°01' E., 122.10 feet to the Adjusted 1897 Left Bank Record Meander Line;

THENCE, S. 63°32' E., 545.16 feet;

THENCE, S. 84°51' E., 214.50 feet to the Boundary of the Historic Riverbed at the digitized 2003 left bank ordinary high-water mark, thence along aforesaid boundary;

THENCE. S. 21°11' E., 3.96 feet:

THENCE, S. 06°38' W., 94.38 feet;

THENCE. S. 67°03' E., 186,78 feet:

THENCE, S. 27°40' E., 318.78 feet;

THENCE, S. 37°35' E., 141.90 feet;

THENCE. S. 24°35' E., 244.86 feet:

THENCE, S. 49°52' E., 84,48 feet:

THENCE. S. 25°34' E., 123,42 feet:

THENCE S 08°37' F 249 48 feet:

THENCE. S. 47°25' E., 219.12 feet:

THENCE, S. 26°36' E., 161.04 feet;

 $\textbf{THENCE,} \;\; S.\; 30^{\circ}40'\; E., \, 530.64 \; \text{feet to the angle point between sections 4 and 33};$

THENCE, N. 90°00' W., along the line between sections 4 and 33, 2880.24 feet to the digitized 2003 right bank ordinary high-water mark, upstream along said mark in section 33;

THENCE, upstream along aforesaid mark, N. 30°02' W., 155.76 feet;

THENCE, N. 24°13' W., 296.34 feet;

THENCE N 11°33' W 109 56 feet:

THENCE. N. 35°44' W., 141.24 feet:

THENCE. S. 86°53' W., 92.40 feet:

THENCE, S. 16°15' W., 64.68 feet:

THENCE. S. 78°15' W., 73.92 feet:

THENCE N 68°33' W 75 24 feet:

THENCE. N. 24°50' W., 115,50 feet:

THENCE. S. 49°46' W., 215,16 feet:

THENCE, S. 71°40' W., 188.10 feet to the Adjusted 1897 Left Bank Record Meander Line;

THENCE, S. 71°40' W., 91,74 feet:

THENCE. S. 83°54' W., 82.50 feet to the Boundary of the Historic Riverbed:

THENCE. S. 83°54' W., 140.58 feet:

THENCE, N. 31°10' W., 209.88 feet;

THENCE. N. 71°05' W., 177.54 feet:

THENCE, N. 66°16' W., 500.28 feet;

THENCE, N. 78°56' W., 307.56 feet to the angle point between sections 32 and 33;

THENCE, N. 00°12' E., along the line between sections 32 and 33, 1545.72 feet to the digitized 2003 right bank ordinary high-water mark, upstream along said mark in section 33;

THENCE, upstream along said mark, N. 77°52' E., 44.22 feet;

THENCE, N. 43°15' W., 62.70 feet the angle point between sections 32 and 33;

THENCE, N. 00°12' E., along the line between sections 32 and 33, 2265.78 feet to the POINT OF BEGINNING, containing +/- 285.91 acres.

BASIS OF BEARINGS: As shown on the official BLM plat, approved April 30, 2010, referenced to the true meridian,

Meaning and intending to describe the parcel derived from the Official Bureau of Land Management plats and field notes of the Dependent Resurvey and Survey of the Arkansas River Bed approved April 30, 2010. The purpose of this description is to describe the wet bed areas as shown on the plat. This is exclusively for use by the Arkansas Riverbed Authority and the Choctaw, Chickasaw and Cherokee Nations of Oklahoma. Accuracy and acreages defined by the original survey documentation.

Note: See Exhibit "A" enlargement of the official Bureau of Land Management Plat attached.



3-30-21

David L. Page / DAVID L. PAGE, JR. P.L.S. #2566

Sec. 29

SEE SHEET No. 13

Sec. | 32

Sec. 5

5.89°56'W.

AP 22

20.62

V

+/- 55.86 Acres

N.89°57'E.

80.44

 ∇

S

 ∇

S

~BASIS OF BEARING~

Se

SEE SH

Enlarged Diagram

T. 10

T. 9 N

As shown on the official BLM plat, approved April 30, 2010, referenced to the true meridian.

LEGAL DESCRIPTION EXHIBIT

SECTION 32, TOWNSHIP 10 NORTH, RANGE 25 EAST LEFLORE AND SEQUOYAH COUNTY, STATE OF OKLAHOMA.

LEGAL DESCRIPTION:

A parcel of land situated in section 32 of township 10 north, range 25 east, Indian Meridian, LeFlore and Sequoyah County, Oklahoma, being the wet bed acres of section 32, and being more particularly described as follows:

BEGINNING at the angle point of sections 32 and 33, at the digitized 2003 left bank ordinary high-water mark, upstream along said mark in section 32

THENCE, upstream along aforesaid mark, N. 38°29' W., 442.20;

THENCE, N. 24°26' W., 161.04 feet;

THENCE, S. 89°56' W., along the line between sections 29 and 32, 1378.08 feet feet to the angle point at section 28 and 29, at the digitized 2003 right bank ordinary high-water mark, downstream along said mark in section 32;

THENCE, downstream along aforesaid mark, S. 00°31' E., 56.10 feet;

THENCE, S. 18°55' E., 181.50 feet:

THENCE, S. 77°21' E., 58.74 feet;

THENCE, N.64°59' E., 49.50 feet;

THENCE, S. 25°06' E., 105.60 feet;

THENCE, S. 22°46' W., 110.22 feet;

THENCE, S. 37°08' E., 69.96 feet;

THENCE, N.71°11' E., 63.36 feet;

THENCE, S. 25°27' E., 417.12 feet;

THENCE, S. 34°36' E., 281.82 feet;

THENCE, S. 85°44' W., 38.94 feet;

THENCE, S. 08°00' W., 66.66 feet; THENCE, S. 20°55' E., 114.84 feet;

THENCE, S. 43°17' E., 366.30 feet;

THENCE, N.44°49' E., 42.24 feet;


THENCE, S. 36°23' E., 306.24 feet;

THENCE, S. 38°56' E., 200.14 feet:

THENCE, S. 13°09' E., 390,72 feet:

THENCE, S. 48°30' E., 320.10 feet;

THENCE, S. 39°55' E., 223.74 feet; THENCE, S. 18°21' W., 47.52 feet;



LOCATION MAP



SURVEYOR'S SPECIAL NOTE:

Sec. 31

. MEANING AND INTENDING TO DESCRIBE THE PARCEL DERIVED FROM THE OFFICIAL BUREAU OF LAND MANAGEMENT PLATS AND FIELDNOTES OF THE DEPENDENT RESURVEY AND SURVEY OF THE ARKANSAS RIVER BED APPROVED APRIL 30, 2010. THE PURPOSE OF THIS DESCRIPTION IS TO DESCRIBE THE WET BED AREAS AS SHOWN ON THE PLAT. THIS IS EXCLUSIVELY FOR USE BY THE ARKANSAS RIVERBED AUTHORITY AND THE CHOCTAW, CHICKASAW AND CHEROKEE NATIONS OF OKLAHOMA. ACCURACY AND ACREAGES DEFINED BY THE ORIGINAL SURVEY DOCUMENTATION

N.89°57'E.

40.01

2. THIS IS NOT A BOUNDARY SURVEY AND IS NOT INTENDED TO BE USED AS A BOUNDARY SURVEY. NO FIELD WORK HAS BEEN DONE AND NO MONUMENTS HAVE BEEN VERIFIED.

LEGEND These standard symbols may

39.90

CALCULATED AREA LIMITS CALCULATED CORNER



THENCE, S. 43°46' E., 99.00 feet to the angle point of sections 32 and 33, at the digitized 2003 right bank ordinary high-water

THENCE, N.00°12' E., along the line between sections 25 and 36, 2265.58 feet to the POINT OF BEGINNING, containing +/-55.86 acres.

BASIS OF BEARINGS: As shown on the official BLM plat, approved April 30, 2010, referenced to the true meridian.

Meaning and intending to describe the parcel derived from the Official Bureau of Land Management plats and field notes of the Dependent Resurvey and Survey of the Arkansas River Bed approved April 30, 2010. The purpose of this description is to describe the wet bed areas as shown on the plat. This is exclusively for use by the Arkansas Riverbed Authority and the Choctaw, Chickasaw and Cherokee Nations of Oklahoma. Accuracy and acreages defined by the original survey documentation.

Note: See Exhibit "A" enlargement of the official Bureau of Land Management Plat attached

David L. Page, Jr. (3/30/21) LS #1566



124 SOUTH 8th AVENUE DURANT, OKLAHOMA 74701 (580) 920-9101 OR (580) 239-0176 FAX (580) 920-9121

DAVID L. PAGE JR. @ 2021 PROFESSIONAL LAND SURVEYOR #1566 C.A. # 1991, EXPIRES 6-30-2021

Surveyor's Seal



DAVID L. PAGE, JR. P.L.S.

LOCATION

SECTION 32 TOWNSHIP 10 NORTH, RANGE 25 EAST

LEFLORE AND SEQUOYAH COUNTY

GENERAL NOTES

SUBJECT TO EASEMENTS AND/OR RIGHTS-OF-WAY, EITHER RECORDED, O

NO UTILITIES OF ANY KIND HAVE BEEN LOCATED EXCEPT THOSE SHOWN OF THE ABOVE PLAT

CONTROLLING CORNERS FOR THIS LEGAL DESCRIPTION ARE AS INDICATED ON THE LOCATION MAP

THIS IS NOT A VALID LEGAL DESCRIPTION WITHOUT THE SURVEYORS ORIGINAL SIGNATURE AND ORIGINAL SEAL

PORTIONS OF THIS PLAT ARE IN COLOR, PHOTO AND ELECTRONIC COPIES O THIS PLAT MAKE IT INVALID AND MAY ALTER ITS MEANING

THIS EXHIBIT AND LEGAL DESCRIPTION MEETS THE OKLAHOMA MINIMUM STANDARDS FOR THE PRACTICE OF LAND SURVEYING AS ADOPTED BY THE OKLAHOMA STATE BOARD OF LICENSURE FOR PROFESSIONAL ENGINEERS

NO.	REVISION/ISSUE	DATE
SIIDA	EV INFORMATION	

FIELD WORK PERFORMED: DATE OF LAST SITE VISIT: EXHIBIT COMPLETED:

NONE 3-30-21

NONE

Project Name and Address ARKANSAS RIVER EXHIBIT

SECTION 32, TOWNSHIP 10 NORTH, RANGE 25 EAST LEFLORE AND SEQUOYAH COUNTY. STATE OF OKLAHOMA.

SCALE 1"=1000'

SHEET NO.

1 OF 1

DATE 3 - 30 - 21

A parcel of land situated in section 32 of township 10 north, range 25 east, Indian Meridian, LeFlore and Sequoyah County, Oklahoma, being the wet bed acres of section 32, and being more particularly described as follows:

BEGINNING at the angle point of sections 32 and 33, at the digitized 2003 left bank ordinary high-water mark, upstream along said mark in section 32;

THENCE, upstream along aforesaid mark, N. 38°29' W., 442.20;

THENCE, N. 24°26' W., 161.04 feet;

THENCE, S. 89°56' W., along the line between sections 29 and 32, 1378.08 feet feet to the angle point at section 28 and 29, at the digitized 2003 right bank ordinary high-water mark, downstream along said mark in section 32;

THENCE, downstream along aforesaid mark, S. 00°31' E., 56.10 feet;

THENCE, S. 18°55' E., 181.50 feet;

THENCE, S. 77°21' E., 58.74 feet;

THENCE, N.64°59' E., 49.50 feet;

THENCE, S. 25°06' E., 105.60 feet;

THENCE, S. 22°46' W., 110.22 feet;

THENCE, S. 37°08' E., 69.96 feet;

THENCE, N.71°11' E., 63.36 feet;

THENCE, S. 25°27' E., 417.12 feet;

THENCE, S. $34^{\circ}36'$ E., 281.82 feet;

THENCE, S. 85°44' W., 38.94 feet;

THENCE, S. 08°00' W., 66.66 feet;

THENCE, S. 20°55' E., 114.84 feet;

THENCE, S. 43°17' E., 366.30 feet;

THENCE, N.44°49' E., 42.24 feet;

THENCE, S. 36°23' E., 306.24 feet;

THENCE, S. 38°56′ E., 200.14 feet;

 $\textbf{THENCE,} \ S. \ 13^{\circ}09' \ E., \ 390.72 \ feet;$

THENCE, S. 48°30' E., 320.10 feet;

THENCE, S. 39°55' E., 223.74 feet;

THENCE, S. 18°21' W., 47.52 feet;

THENCE, S. 43°46′ E., 99.00 feet to the angle point of sections 32 and 33, at the digitized 2003 right bank ordinary high-water mark:

THENCE, N.00°12' E., along the line between sections 25 and 36, 2265.58 feet to the **POINT OF BEGINNING**, containing +/-55.86 acres.

BASIS OF BEARINGS: As shown on the official BLM plat, approved April 30, 2010, referenced to the true meridian.

Meaning and intending to describe the parcel derived from the Official Bureau of Land Management plats and field notes of the Dependent Resurvey and Survey of the Arkansas River Bed approved April 30, 2010. The purpose of this description is to describe the wet bed areas as shown on the plat. This is exclusively for use by the Arkansas Riverbed Authority and the Choctaw, Chickasaw and Cherokee Nations of Oklahoma. Accuracy and acreages defined by the original survey documentation.

Note: See Exhibit "A" enlargement of the official Bureau of Land Management Plat attached.

DAVID L. PAGE, JR. P.L.S. #266 DATE SIGNED

DAVID 3-30-21

DAVID 3-30-21

PAGE, JR. 1566

OKLAHOMA

Sec. 29

SEE SHEET No. 13

Sec. | 32

Sec. 5

5.89°56'W.

 ∇

D

80.44

~BASIS OF BEARING~

Sec SEE SHE

Enlarged Diagram

T. 10

T. 9 A

As shown on the official BLM plat, approved April 30, 2010, referenced to the true meridian.

LEGAL DESCRIPTION EXHIBIT

SECTION 32, TOWNSHIP 10 NORTH, RANGE 25 EAST LEFLORE AND SEQUOYAH COUNTY. STATE OF OKLAHOMA.

LEGAL DESCRIPTION:

A parcel of land situated in section 32 of township 10 north, range 25 east, Indian Meridian, LeFlore and Sequoyah County, Oklahoma, being the wet bed acres of section 32, and being more particularly described as follows:

BEGINNING at the angle point of sections 33 and 32, at the digitized 2003 right bank ordinary high-water mark, upstream along said mark in section 32:

THENCE, upstream along aforesaid mark, N. 75°01' W., 533.94 feet;

THENCE, N. 65°57' W., 462.66 feet;

THENCE, N. 44°42' W., 369.60 feet;

THENCE, N. 55°54' W., 630.30 feet;

THENCE, N. 27°45' W., 211.86 feet;

THENCE, N. 66°53' W., 302.28 feet;

THENCE, N. 31°44' W., 249.48 feet;

THENCE, N. 86°04' E., 291.72 feet to the Boundary of the Historic Riverbed;

THENCE, N. 86°04' E., 330.00 feet;

THENCE, N. 86°45' E., 674.52 feet;

THENCE, N. 85°48' E., 685.74 feet;

THENCE, S. 61°23' E.,153.78 feet;

THENCE, N. 77°12' E., 123.42 feet to the angle point of sections 33 and 32, at the digitized 2003 right bank ordinary high-water mark;

THENCE, S.00°12' W., along the line between sections 32 and 33, 1545.72 feet to the **POINT OF BEGINNING**, containing +/-49.09 acres;

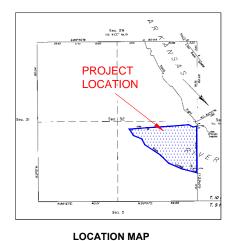
BASIS OF BEARINGS: As shown on the official BLM plat, approved April 30, 2010, referenced to the true meridian.

Meaning and intending to describe the parcel derived from the Official Bureau of Land Management plats and field notes of the Dependent Resurvey and Survey of the Arkansas River Bed approved April 30, 2010. The purpose of this description is to describe the wet bed areas as shown on the plat. This is exclusively for use by the Arkansas Riverbed Authority and the Choctaw, Chickasaw and Cherokee Nations of Oklahoma. Accuracy and acreages defined by the original survey documentation.

Note: See Exhibit "A" enlargement of the official Bureau of Land Management Plat attached.

David L. Page, Jr. (3/30/21) LS #1566

W TE





124 SOUTH 8th AVENUE DURANT, OKLAHOMA 74701 (580) 920-9101 OR (580) 239-0176


FAX (580) 920-9121

DAVID L. PAGE JR. © 2021

PROFESSIONAL LAND SURVEYOR #1566

C.A. # 1991, EXPIRES 6-30-2021

Surveyor's Seal



David L. Page

DAVID L. PAGE, JR. P.L.S. #566

DATE SIGNED

LOCATION

SECTION 32 TOWNSHIP 10 NORTH, RANGE 25 EAST

LEFLORE AND SEQUOYAH COUNTY

GENERAL NOTES

SUBJECT TO EASEMENTS AND/OR RIGHTS-OF-WAY, EITHER RECORDED, OIMPLIED, THEREOF.

NO UTILITIES OF ANY KIND HAVE BEEN LOCATED EXCEPT THOSE SHOWN OF THE ABOVE PLAT

CONTROLLING CORNERS FOR THIS LEGAL DESCRIPTION ARE AS INDICATED ON THE LOCATION MAP

THIS IS NOT A VALID LEGAL DESCRIPTION WITHOUT THE SURVEYORS ORIGINAL SIGNATURE AND ORIGINAL SEAL

PORTIONS OF THIS PLAT ARE IN COLOR, PHOTO AND ELECTRONIC COPIES OF THIS PLAT MAKE IT INVALID AND MAY ALTER ITS MEANING

THIS EXHIBIT AND LEGAL DESCRIPTION MEETS THE OKLAHOMA MINIMUM STANDARDS FOR THE PRACTICE OF LAND SURVEYING AS ADOPTED BY THE OKLAHOMA STATE BOARD OF LICENSURE FOR PROFESSIONAL ENGINEERS AND LAND SURVEYORS.

NO.	REVISION/ISSUE	DATE

SURVEY INFORMATION

FIELD WORK PERFORMED:
DATE OF LAST SITE VISIT:
EXHIBIT COMPLETED:

NONE 3-30-21

NONE

Project Name and Address
ARKANSAS RIVER EXHIBIT
SECTION 32, TOWNSHIP 10 NORTH, RANGE 25 EAST
LEFLORE AND SEQUOYAH COUNTY. STATE OF

0KLAHOMA. 1"=1000'

SHEET NO.

DATE

SCALE

1 OF 1

3-30-21

SURVEYOR'S SPECIAL NOTE:

Sec. 31

1. MEANING AND INTENDING TO DESCRIBE THE PARCEL DERIVED FROM THE OFFICIAL BUREAU OF LAND MANAGEMENT PLATS AND FIELDNOTES OF THE DEPENDENT RESURVEY AND SURVEY OF THE ARKANSAS RIVER BED APPROVED APRIL 30, 2010. THE PURPOSE OF THIS DESCRIPTION IS TO DESCRIBE THE WET BED AREAS AS SHOWN ON THE PLAT. THIS IS EXCLUSIVELY FOR USE BY THE ARKANSAS RIVERBED AUTHORITY AND THE CHOCTAW, CHICKASAW AND CHEROKEE NATIONS OF OKLAHOMA. ACCURACY AND ACREAGES DEFINED BY THE ORIGINAL SURVEY DOCUMENTATION

N.89°57'E.

40.01

2. THIS IS NOT A BOUNDARY SURVEY AND IS NOT INTENDED TO BE USED AS A BOUNDARY SURVEY. NO FIELD WORK HAS BEEN DONE AND NO MONUMENTS HAVE BEEN VERIFIED.



39.90

N.89°57'E.

+/- 49.09 Acres



A parcel of land situated in section 32 of township 10 north, range 25 east, Indian Meridian, LeFlore and Sequoyah County, Oklahoma, being the wet bed acres of section 32, and being more particularly described as follows:

BEGINNING at the angle point of sections 33 and 32, at the digitized 2003 right bank ordinary high-water mark, upstream along said mark in section 32;

THENCE, upstream along aforesaid mark, N. 75°01' W., 533.94 feet;

THENCE, N. 65°57' W., 462.66 feet;

THENCE, N. 44°42' W., 369.60 feet;

THENCE, N. 55°54' W., 630.30 feet;

THENCE, N. 27°45' W., 211.86 feet;

THENCE, N. 66°53' W., 302.28 feet;

THENCE, N. 31°44' W., 249.48 feet;

THENCE, N. 86°04' E., 291.72 feet to the Boundary of the Historic Riverbed;

THENCE, N. 86°04' E., 330.00 feet;

THENCE, N. 86°45' E., 674.52 feet;

THENCE, N. 85°48' E., 685.74 feet;

THENCE, S. 61°23' E.,153.78 feet;

THENCE, N. 77°12' E., 123.42 feet to the angle point of sections 33 and 32, at the digitized 2003 right bank ordinary high-water mark;

THENCE, S.00°12' W., along the line between sections 32 and 33, 1545.72 feet to the **POINT OF BEGINNING**, containing +/-49.09 acres;

BASIS OF BEARINGS: As shown on the official BLM plat, approved April 30, 2010, referenced to the true meridian.

Meaning and intending to describe the parcel derived from the Official Bureau of Land Management plats and field notes of the Dependent Resurvey and Survey of the Arkansas River Bed approved April 30, 2010. The purpose of this description is to describe the wet bed areas as shown on the plat. This is exclusively for use by the Arkansas Riverbed Authority and the Choctaw, Chickasaw and Cherokee Nations of Oklahoma. Accuracy and acreages defined by the original survey documentation.

Note: See Exhibit "A" enlargement of the official Bureau of Land Management Plat attached.

David L. Page, Jr. (3/30/21) LS #1566

David A. Page / DAVID L. PAGE, JR. P.L.S. #5566

DATE SIGNED

DAVID 3-30-21 PAGE, JR. 2

OKLAHOMA

SSIONAL

 α

P

 \geq

S

 \mathcal{P}

S

+/- 143.42 Acres

 α

<

177

 α

80.10

Sec. 20

SEE SHEET No. 7

Sec. | 29

Sec. 32

SEE SHEET No. 14

5.89°57'W.

S. 89° 56' W.

~BASIS OF BEARING~

Sec. 2

SEE SHEET

As shown on the official BLM plat, approved April 30, 2010, referenced to the true meridian.

LEGAL DESCRIPTION EXHIBIT

SECTION 29, TOWNSHIP 10 NORTH, RANGE 25 EAST LEFLORE AND SEQUOYAH COUNTY, STATE OF OKLAHOMA.

Sec. 20 1

LOCATION MAP

PROJECT

LOCATION

LEGAL DESCRIPTION:

A parcel of land situated in section 29 of township 10 north, range 25 east, Indian Meridian, LeFlore and Sequoyah County, Oklahoma, being the wet bed acres of section 29, and being more particularly described as follows:

BEGINNING at the angle point of sections 29 and 32, at the digitized 2003 left bank ordinary high-water mark, upstream along said mark in section 34;

THENCE, upstream along aforesaid mark, N.24°26' W., 340.56 feet;

THENCE, N.40°34' W., 157,74 feet:

THENCE, N.07°32' E., 110.22 feet;

THENCE, N.34°14' W., 716.10 feet;

THENCE, N.33°21' E., 369.60 feet;

THENCE, N.12°19' E., 144.54 feet;

THENCE, N.59°43' W., 73.92 feet;

THENCE, S. 49°37' W., 193.38 feet;

THENCE, N.05°54' W., 323.40 feet; THENCE, N.07°17' E., 423.06 feet:

THENCE, N.36°16' W., 305.58 feet;

THENCE, N.00°12' W., 161.70 feet

THENCE, N.00°12' W., 184.14 feet;

THENCE, N.37°22' W., 355.74 feet;

THENCE, N.00°21' W., 1412.40 feet;

THENCE, N.09°20' W., 773.52 feet to the angle point of sections 20 and 29, at the digitized 2003 left bank ordinary high-water mark;

THENCE, S. 89°57' W., along the line between sections 20 and 29, 1052.70 feet to the angle point at the digitized 2003 right bank ordinary high-water mark, down stream along aforesaid mark in section 29;

THENCE, downstream along aforesaid mark, S. 12°33' E., 337.26 feet

THENCE, S. 08°46' E., 390.06 feet

THENCE, S. 03°22' E., 664.62 feet

THENCE, S. 42°00' W., 86.46 feet;

THENCE, S. 16°48' W., 128.04 feet;

THENCE, S. 02°11' W., 347.16 feet; **THENCE.** S. 02°28' E., 331.32 feet:

THENCE, S. 33°50' E., 184.14 feet;

THENCE, S. 00°13' E., 247.50 feet:

THENCE, S. 05°03' E., 427.68 feet;

THENCE, S. 08°01' E., 551.10 feet;

THENCE, S. 11°55′ E., 405.24 feet;

THENCE, S. 17°43' E., 453.42 feet

THENCE, S. 02°41' E., 116.16 feet

THENCE, S. 80°34' W., 36.30 feet;

THENCE, S. 34°52' E., 66.66 feet;

THENCE, N.80°45' E., 48.18 feet:

THENCE, S. 20°20' E., 362.34 feet;

THENCE, S. 25°06' E., 316.14 feet;

THENCE, S. 76°18' W., 39.60 feet;

THENCE, S. 01°07' W., 36.96 to the angle point of sections 29 and 32, at the digitized 2003 right bank ordinary high-water mark;

THENCE, N. 89°56' E., along the line between sections 32 and 33, 1378.08 feet to the POINT OF BEGINNING, containing + l- 143.42 acres. The section of the line between sections 32 and 33, 1378.08 feet to the line between sections 32 and 33, 1378.08 feet to the line between sections 32 and 33, 1378.08 feet to the line between sections 32 and 33, 1378.08 feet to the line between sections 32 and 33, 1378.08 feet to the line between sections 32 and 33, 1378.08 feet to the line between sections 32 and 33, 1378.08 feet to the line between sections 32 and 33, 1378.08 feet to the line between sections 32 and 33, 1378.08 feet to the line between sections 32 and 33, 1378.08 feet to the line between sections 32 and 33, 1378.08 feet to the line between sections 32 and 33, 1378.08 feet to the line between sections 32 and 33, 1378.08 feet to the line between sections 32 and 33, 1378.08 feet to the line between sections 32 and 33, 1378.08 feet to the line between sections 32 and 33, 1378.08 feet to the line between sections 32 and 33 and 33 and 33 and 34 and

BASIS OF BEARINGS: As shown on the official BLM plat, approved April 30, 2010, referenced to the true meridian

Meaning and intending to describe the parcel derived from the Official Bureau of Land Management plats and field notes of the Dependent Resurvey and Survey of the Arkansas River Bed approved April 30, 2010. The purpose of this description is to describe the wet bed areas as shown on the plat. This is exclusively for use by the Arkansas Riverbed Authority and the Choctaw, Chickasaw and Cherokee Nations of Oklahoma. Accuracy and acreages defined by the original survey documentation.

Note: See Exhibit "A" enlargement of the official Bureau of Land Management Plat attached.

David L. Page, Jr. (3/30/21) LS #1566



124 SOUTH 8th AVENUE DURANT, OKLAHOMA 74701 (580) 920-9101 OR (580) 239-0176 FAX (580) 920-9121

DAVID L. PAGE JR. © 2021 PROFESSIONAL LAND SURVEYOR #1566 C.A. # 1991, EXPIRES 6-30-2021

Surveyor's Seal



David J. Page / DAVID L. PAGE, JR. P.L.S. #2566

DATE SIGNED

LOCATION

SECTION 29 TOWNSHIP 10 NORTH, RANGE 25 EAST

LEFLORE AND SEQUOYAH COUNTY

GENERAL NOTES

SUBJECT TO EASEMENTS AND/OR RIGHTS-OF-WAY, EITHER RECORDED, OR

NO UTILITIES OF ANY KIND HAVE BEEN LOCATED EXCEPT THOSE SHOWN ON THE ABOVE PLAT

CONTROLLING CORNERS FOR THIS LEGAL DESCRIPTION ARE AS INDICATED ON THE LOCATION MAP

THIS IS NOT A VALID LEGAL DESCRIPTION WITHOUT THE SURVEYORS ORIGINAL SIGNATURE AND ORIGINAL SEAL

PORTIONS OF THIS PLAT ARE IN COLOR, PHOTO AND ELECTRONIC COPIES OF

PORTIONS OF THIS PLAT ARE IN COLOR, PROTO AND ELECTRONIC COPIES OF THIS PLAT MAKE IT INVALID AND MAY ALTER ITS MEANING.

THIS EXHIBIT AND LEGAL DESCRIPTION MEETS THE OKLAHOMA MINIMUM.

THIS EXHIBIT AND LEGAL DESCRIPTION MEETS THE OKLAHOMA MINIMUM STANDARDS FOR THE PRACTICE OF LAND SURVEYING AS ADOPTED BY THE OKLAHOMA STATE BOARD OF LICENSURE FOR PROFESSIONAL ENGINEERS AND LAND SURVEYORS.

NO.	REVISION/ISSUE	DATE	
, and the second			
CLIDATE INTO DICATION			

SURVEY INFORMATION

FIELD WORK PERFORMED:
DATE OF LAST SITE VISIT:
EXHIBIT COMPLETED:

NONE 3-30-21

NONE

Project Name and Address
ARKANSAS RIVER EXHIBIT

SECTION 29, TOWNSHIP 10 NORTH, RANGE 25 EAST LEFLORE AND SEQUOYAH COUNTY, STATE OF OKLAHOMA.

1"=1000'

SHEET NO.

1 OF 1


3-30-21

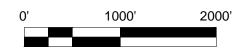
SURVEYOR'S SPECIAL NOTE:

ec. 30

1. MEANING AND INTENDING TO DESCRIBE THE PARCEL DERIVED FROM THE OFFICIAL BUREAU OF LAND MANAGEMENT PLATS AND FIELDNOTES OF THE DEPENDENT RESURVEY AND SURVEY OF THE ARKANSAS RIVER BED APPROVED APRIL 30, 2010. THE PURPOSE OF THIS DESCRIPTION IS TO DESCRIBE THE WET BED AREAS AS SHOWN ON THE PLAT. THIS IS EXCLUSIVELY FOR USE BY THE ARKANSAS RIVERBED AUTHORITY AND THE CHOCTAW, CHICKASAW AND CHEROKEE NATIONS OF OKLAHOMA. ACCURACY AND ACREAGES DEFINED BY THE ORIGINAL SURVEY DOCUMENTATION.

2. THIS IS NOT A BOUNDARY SURVEY AND IS NOT INTENDED TO BE USED AS A BOUNDARY SURVEY. NO FIELD WORK HAS BEEN DONE AND NO MONUMENTS HAVE BEEN VERIFIED.





A parcel of land situated in section 29 of township 10 north, range 25 east, Indian Meridian, LeFlore and Sequoyah County, Oklahoma, being the wet bed acres of section 29, and being more particularly described as follows:

BEGINNING at the angle point of sections 29 and 32, at the digitized 2003 left bank ordinary high-water mark, upstream along said mark in section 34;

THENCE, upstream along aforesaid mark, N.24°26' W., 340.56 feet;

THENCE, N.40°34' W., 157.74 feet;

THENCE, N.07°32' E., 110.22 feet;

THENCE, N.34°14' W., 716.10 feet:

THENCE, N.33°21' E., 369.60 feet;

THENCE, N.12°19' E., 144.54 feet;

THENCE, N.59°43' W., 73.92 feet;

THENCE, S. 49°37' W., 193.38 feet;

THENCE, N.05°54' W., 323.40 feet;

THENCE, N.07°17' E., 423.06 feet;

THENCE, N.36°16' W., 305.58 feet;

THENCE, N.00°12' W., 161.70 feet:

THENCE, N.00°12' W., 184.14 feet;

THENCE, N.37°22' W., 355,74 feet:

THENCE, N.00°21' W., 1412.40 feet;

THENCE, N.09°20' W., 773.52 feet to the angle point of sections 20 and 29, at the digitized 2003 left bank ordinary high-water mark;

THENCE, S. 89°57' W., along the line between sections 20 and 29, 1052.70 feet to the angle point at the digitized 2003 right bank ordinary high-water mark, down stream along aforesaid mark in section 29;

David L. Page / DAVID L. PAGE, JR. P.L.S. 47566

ESSIONAL

3-3:0-21

PAGE, JR

1566

OKLAHOMA

THENCE, downstream along aforesaid mark, S. 12°33' E., 337.26 feet;

THENCE, S. 08°46' E., 390.06 feet;

THENCE, S. 03°22' E., 664.62 feet;

THENCE, S. 42°00' W., 86.46 feet;

THENCE, S. 16°48' W., 128.04 feet:

THENCE, S. 02°11' W., 347.16 feet;

THENCE, S. 02°28' E., 331.32 feet;

THENCE, S. 33°50' E., 184.14 feet;

THENCE, S. 00°13' E., 247.50 feet;

THENCE, S. 05°03' E., 427.68 feet;

THENCE, S. 08°01' E., 551.10 feet:

THENCE, S. 11°55' E., 405.24 feet;

THENCE, S. 17°43' E., 453.42 feet;

THENCE, S. 80°34' W., 36.30 feet;

THENCE, S. 02°41' E., 116.16 feet:

THENCE, S. 34°52' E., 66.66 feet;

THENCE, N.80°45' E., 48.18 feet;

THENCE, S. 20°20' E., 362.34 feet; THENCE, S. 25°06' E., 316.14 feet:

THENCE, S. 76°18' W., 39.60 feet;

THENCE, S. 01°07' W., 36.96 to the angle point of sections 29 and 32, at the digitized 2003 right bank ordinary high-water mark;

THENCE, N. 89°56' E., along the line between sections 32 and 33, 1378.08 feet to the POINT OF BEGINNING, containing +/- 143.42 acres.

BASIS OF BEARINGS: As shown on the official BLM plat, approved April 30, 2010, referenced to the true meridian.

Meaning and intending to describe the parcel derived from the Official Bureau of Land Management plats and field notes of the Dependent Resurvey and Survey of the Arkansas River Bed approved April 30, 2010. The purpose of this description is to describe the wet bed areas as shown on the plat. This is exclusively for use by the Arkansas Riverbed Authority and the Choctaw, Chickasaw and Cherokee Nations of Oklahoma. Accuracy and acreages defined by the original survey documentation.

Note: See Exhibit "A" enlargement of the official Bureau of Land Management Plat attached

80.02

Meanders

21.78

80.10

LEGEND

These standard symbols may

CALCULATED AREA LIMITS

CALCULATED CORNER

2 5 5 5 6 COL Q

Sec. 17

SEE SHEET No. 4

WEST

Sec. 19

SURVEYOR'S SPECIAL NOTE:

DOCUMENTATION

SHEET No. 6

1

+/- 134.56 Acres

40.05 5.89°57'W

. MEANING AND INTENDING TO DESCRIBE THE PARCEL DERIVED FROM

THE OFFICIAL BUREAU OF LAND MANAGEMENT PLATS AND FIELDNOTES OF

EXCLUSIVELY FOR USE BY THE ARKANSAS RIVERBED AUTHORITY AND THE

THE DEPENDENT RESURVEY AND SURVEY OF THE ARKANSAS RIVER BED

APPROVED APRIL 30, 2010. THE PURPOSE OF THIS DESCRIPTION IS TO

DESCRIBE THE WET BED AREAS AS SHOWN ON THE PLAT. THIS IS

CHOCTAW, CHICKASAW AND CHEROKEE NATIONS OF OKLAHOMA.

ACCURACY AND ACREAGES DEFINED BY THE ORIGINAL SURVEY

S

 \mathcal{S}

Sec

20

 α

2.32

Sec. 29

SEE SHEET No. 13

TT

 α

~BASIS OF BEARING~

As shown on the official BLM plat, approved April 30, 2010, referenced to the true meridian.

LEGAL DESCRIPTION EXHIBIT

SECTION 20, TOWNSHIP 10 NORTH, RANGE 25 EAST LEFLORE AND SEQUOYAH COUNTY, STATE OF OKLAHOMA.

Sec. 17

LOCATION MAP

PROJECT

LOCATION

A parcel of land situated in section 20 of township 10 north, range 25 east, Indian Meridian, LeFlore and Sequoyah County, Oklahoma, being the wet bed acres of section 20, and being more particularly described as follows:

THENCE, upstream along aforesaid mark, N.09°20' W., 266.64 feet;

THENCE, N.21°20' W., 506.88 feet:

THENCE, N.25°56' W., 535.26 feet;

THENCE, N.30°46' W., 644,16 feet:

THENCE, N.38°21' W., 174.24 feet;

THENCE, N.38°20' W., 102.30 feet;

THENCE, N.41°40' W., 91.08 feet to the Boundary of the Historic Riverbed;

THENCE, N.45°32' W., 354.42 feet:

THENCE, N.49°35' W., 369.60 feet:

THENCE, N.49°35' W., 228.36 feet;

SEE S

THENCE, N.58°26' W., 441.54 feet;

ordinary high-water mark, downstream along said mark in section 20;

THENCE, downstream along aforesaid mark, S. 59°17' E., 236.94 feet;

THENCE, S. 47°16' E., 894.30 feet;

THENCE, S. 41°11' E., 82.50 feet;

THENCE, S. 41°11' E., 130.02 feet;

THENCE, S. 50°03' E., 302,28 feet:

THENCE, S. 23°50' E., 1163.58 feet;

THENCE, S. 23°50' E., 137.28 feet to the Boundary of the Historic Riverbed;

THENCE, S. 14°31' E., 378.84 feet to the angle point of sections 20 and 29, at the digitized 2003 right bank ordinary high-water mark;

THENCE, N.89°57' E., along the line between sections 20 and 29, 1052.70 feet to the POINT OF BEGINNING, containing +/- 134.56 acres.

BASIS OF BEARINGS: As shown on the official BLM plat, approved April 30, 2010, referenced to the true meridian.

Survey of the Arkansas River Bed approved April 30, 2010. The purpose of this description is to describe the wet bed areas as shown on the plat. This is exclusively for use by the Arkansas Riverbed Authority and the Choctaw, Chickasaw and Cherokee Nations of Oklahoma. Accuracy and acreages

LEGAL DESCRIPTION:

BEGINNING at the angle point of sections 20 and 29, at the digitized 2003 left bank ordinary high-water mark, upstream along said mark in section 20;

THENCE, N.14°29' W., 601.26 feet;

THENCE, N.30°46' W., 175.56 feet to the Boundary of the Historic Riverbed;

THENCE, N.33°46' W., 293.04 feet;

THENCE, N.41°40' W., 588.06 feet;

THENCE, N.54°54' W., 512.16 feet;

THENCE, N.64°29' W., 577.50 feet to the angle point of sections 19 and 20, at the digitized 2003 left bank ordinary high-water mark;

THENCE, S. 00°05' W., along the line between sections 19 and 20, 1131.90 feet to the angle point of sections 19 and 20, at the digitized 2003 right bank

THENCE, S. 55°04' E., 559.68 feet;

THENCE, S. 31°26' E., 619.08 feet:

THENCE, S 39°49' F 59 40 feet:

THENCE, S. 77°41' E., 48.84 feet;

THENCE, S. 24°59' E., 121.44 feet;

THENCE, S. 10°37' E., 93.06 feet;

THENCE, S. 23°50' E., 5.28 feet;

THENCE, S. 23°50' E., 5.28 feet;

Meaning and intending to describe the parcel derived from the Official Bureau of Land Management plats and field notes of the Dependent Resurvey and defined by the original survey documentation.




124 SOUTH 8th AVENUE DURANT, OKLAHOMA 74701 (580) 920-9101 OR (580) 239-0176

DAVID L. PAGE JR. @ 2021 PROFESSIONAL LAND SURVEYOR #1566 C.A. # 1991, EXPIRES 6-30-2021

FAX (580) 920-9121

Surveyor's Seal



DAVID L. PAGE, JR. P.L.S.

DATE SIGNED

LOCATION

SECTION 20 TOWNSHIP 10 NORTH, RANGE 25 EAST

LEFLORE AND SEQUOYAH COUNTY

GENERAL NOTES

SUBJECT TO EASEMENTS AND/OR RIGHTS-OF-WAY, EITHER RECORDED, OF

NO UTILITIES OF ANY KIND HAVE BEEN LOCATED EXCEPT THOSE SHOWN OF THE ABOVE PLAT

CONTROLLING CORNERS FOR THIS LEGAL DESCRIPTION ARE AS INDICATED ON THE LOCATION MAP THIS IS NOT A VALID LEGAL DESCRIPTION WITHOUT THE SURVEYORS ORIGINAL SIGNATURE AND ORIGINAL SEAL

PORTIONS OF THIS PLAT ARE IN COLOR, PHOTO AND ELECTRONIC COPIES O

THIS EXHIBIT AND LEGAL DESCRIPTION MEETS THE OKLAHOMA MINIMUM STANDARDS FOR THE PRACTICE OF LAND SURVEYING AS ADOPTED BY THE OKLAHOMA STATE BOARD OF LICENSURE FOR PROFESSIONAL ENGINEERS

THIS PLAT MAKE IT INVALID AND MAY ALTER ITS MEANING

NO.	REVISION/ISSUE	DATE

SURVEY INFORMATION

FIELD WORK PERFORMED: DATE OF LAST SITE VISIT: EXHIBIT COMPLETED:

NONE 3-30-21

NONE

Project Name and Address ARKANSAS RIVER EXHIBIT

SECTION 20, TOWNSHIP 10 NORTH, RANGE 25 EAST LEFLORE AND SEQUOYAH COUNTY. STATE OF OKLAHOMA.

SCALE

1"=1000'

SHEET NO.

1 OF 1

3 - 30 - 21

1000' 2000' Note: See Exhibit "A" enlargement of the official Bureau of Land Management Plat attached. 2. THIS IS NOT A BOUNDARY SURVEY AND IS NOT INTENDED TO BE USED AS A BOUNDARY SURVEY. NO FIELD WORK HAS BEEN DONE AND NO MONUMENTS HAVE BEEN VERIFIED. David L. Page, Jr. (3/30/21) DATE LS #1566

A parcel of land situated in section 20 of township 10 north, range 25 east, Indian Meridian, LeFlore and Sequoyah County, Oklahoma, being the wet bed acres of section 20, and being more particularly described as follows:

BEGINNING at the angle point of sections 20 and 29, at the digitized 2003 left bank ordinary high-water mark, upstream along said mark in section 20;

THENCE, upstream along aforesaid mark, N.09°20' W., 266.64 feet;

THENCE, N.14°29' W., 601.26 feet;

THENCE, N.21°20' W., 506.88 feet;

THENCE, N.25°56' W., 535.26 feet;

THENCE, N.30°46' W., 175.56 feet to the Boundary of the Historic Riverbed;

THENCE, N.30°46' W., 644.16 feet;

THENCE, N.38°21' W., 174,24 feet:

THENCE, N.38°20' W., 102.30 feet:

THENCE, N.33°46' W., 293.04 feet;

THENCE, N.41°40' W., 91.08 feet to the Boundary of the Historic Riverbed;

THENCE, N.41°40' W., 588.06 feet;

THENCE, N.45°32' W., 354.42 feet;

THENCE, N.49°35' W., 369.60 feet;

THENCE, N.49°35' W., 228.36 feet;

THENCE, N.54°54' W., 512.16 feet;

THENCE, N.58°26' W., 441.54 feet;

THENCE, N.64°29' W., 577.50 feet to the angle point of sections 19 and 20, at the digitized 2003 left bank ordinary high-water mark;

THENCE, S. 00°05' W., along the line between sections 19 and 20, 1131.90 feet to the angle point of sections 19 and 20, at the digitized 2003 right bank ordinary high-water mark, downstream along said mark in section 20;

David J. Page

DAVID L. PAGE, JR. P.L.S. #566

THENCE, downstream along aforesaid mark, S. 59°17' E., 236.94 feet;

THENCE, S. 55°04' E., 559.68 feet:

THENCE, S. 47°16' E., 894.30 feet;

THENCE, S. 41°11' E., 82.50 feet;

THENCE, S. 41°11' E., 130.02 feet; THENCE, S. 50°03' E., 302.28 feet;

THENCE, S. 31°26' E., 619.08 feet;

THENCE, S. 39°49' E., 59.40 feet;

THENCE, S. 77°41' E., 48.84 feet;

THENCE, S. 24°59' E., 121.44 feet;

THENCE, S. 10°37' E., 93.06 feet;

THENCE, S. 23°50' E., 1163.58 feet;

THENCE, S. 23°50' E., 137.28 feet to the Boundary of the Historic Riverbed;

THENCE, S. 23°50' E., 5.28 feet;

THENCE, S. 23°50' E., 5.28 feet;

THENCE, S. 14°31' E., 378.84 feet to the angle point of sections 20 and 29, at the digitized 2003 right bank ordinary high-water mark;

THENCE, N.89°57' E., along the line between sections 20 and 29, 1052.70 feet to the POINT OF BEGINNING, containing +/- 134.56 acres.

BASIS OF BEARINGS: As shown on the official BLM plat, approved April 30, 2010, referenced to the true meridian.

Meaning and intending to describe the parcel derived from the Official Bureau of Land Management plats and field notes of the Dependent Resurvey and Survey of the Arkansas River Bed approved April 30, 2010. The purpose of this description is to describe the wet bed areas as shown on the plat. This is exclusively for use by the Arkansas Riverbed Authority and the Choctaw, Chickasaw and Cherokee Nations of Oklahoma. Accuracy and acreages defined by the original survey documentation.

Note: See Exhibit "A" enlargement of the official Bureau of Land Management Plat attached.



2003/

78.24

30.36

Bank

APA Sec. 18
Sec. 18
Sec. 18
Sec. 18

(20.01)

Right

+/- 76.74 Acres

Sec. | 19

Sec 30

N.89°52'W.

~BASIS OF BEARING~

See Enlarged Diagram

Sec

SEE SHE

As shown on the official BLM plat, approved April 30, 2010, referenced to the true meridian.

LEGAL DESCRIPTION EXHIBIT

SECTION 19, TOWNSHIP 10 NORTH, RANGE 25 EAST LEFLORE AND SEQUOYAH COUNTY, STATE OF OKLAHOMA.

LEGAL DESCRIPTION:

A parcel of land situated in section 19 of township 10 north, range 25 east, Indian Meridian, LeFlore and Sequoyah County, Oklahoma, being the wet bed acres of section 19, and being more particularly described as follows:

BEGINNING at the angle point of sections 19 and 20, at the digitized 2003 left bank ordinary high-water mark, upstream along said mark in section 19:

THENCE, upstream along aforesaid mark, N.64°29' W., 650.76 feet;

THENCE, N.22°27' W., 129.36 feet to the angle point of sections 18 and 19, at the digitized 2003 left bank ordinary high-water mark:

THENCE, N.89°52' W., along the line between sections 18 and 19, 4079.46 feet to the angle point of section 18 and 19, at the digitized 2003 right bank ordinary high-water mark, downstream along said mark in section 19;

THENCE, downstream along aforesaid mark, S. 66°21' E., 281.82 feet;

THENCE, S. 66°52' E., 646.80 feet;

THENCE, S. 71°56' E., 462.66 feet;

THENCE, S. 75°20' E., 353.76 feet;

THENCE, S. 79°14' E., 510.18 feet;

THENCE, S. 79°14' E., 1014.42 feet;

THENCE, S. 70°56' E., 314.82 feet;

THENCE, S. 70°55' E., 438.24 feet;

THENCE, S. 66°17' E., 501.60 feet;

THENCE, S. 69°04' E., 178.86 feet;

THENCE, S. 59°17' E., 283.80 feet to the angle point of section19 and 20, at the digitized 2003 right bank ordinary high-water mark;

THENCE, N.00°05′ E., along the line between sections 19 and 20, 1131.90 feet to the **POINT OF BEGINNING**, containing +/-76.74 acres;

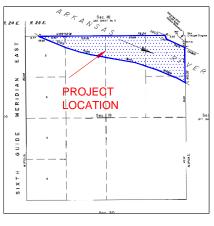
BASIS OF BEARINGS: As shown on the official BLM plat, approved April 30, 2010, referenced to the true meridian.

Meaning and intending to describe the parcel derived from the Official Bureau of Land Management plats and field notes of the Dependent Resurvey and Survey of the Arkansas River Bed approved April 30, 2010. The purpose of this description is to describe the wet bed areas as shown on the plat. This is exclusively for use by the Arkansas Riverbed Authority and the Choctaw, Chickasaw and Cherokee Nations of Oklahoma. Accuracy and acreages defined by the original survey documentation.

Note: See Exhibit "A" enlargement of the official Bureau of Land Management Plat attached

David L. Page, Jr. (3/30/21) LS #1566

证



LOCATION MAP




124 SOUTH 8th AVENUE
DURANT, OKLAHOMA 74701
(580) 920-9101 OR (580) 239-0176
FAX (580) 920-9121

DAVID L. PAGE JR. @ 2021

PROFESSIONAL LAND SURVEYOR #1566 C.A. # 1991, EXPIRES 6-30-2021

Surveyor's Seal



David L. Page

DAVID L. PAGE, JR. P.L.S. #2566

DATE SIGNED

LOCATION

SECTION 19 TOWNSHIP 10 NORTH, RANGE 25 EAST

LEFLORE AND SEQUOYAH COUNTY

GENERAL NOTES

SUBJECT TO EASEMENTS AND/OR RIGHTS-OF-WAY, EITHER RECORDED, O IMPLIED, THEREOF.

NO UTILITIES OF ANY KIND HAVE BEEN LOCATED EXCEPT THOSE SHOWN OF THE ABOVE PLAT $% \left(1,0\right) =0$

CONTROLLING CORNERS FOR THIS LEGAL DESCRIPTION ARE AS INDICATED ON THE LOCATION MAP

THIS IS NOT A VALID LEGAL DESCRIPTION WITHOUT THE SURVEYORS ORIGINAL SIGNATURE AND ORIGINAL SEAL

PORTIONS OF THIS PLAT ARE IN COLOR, PHOTO AND ELECTRONIC COPIES O THIS PLAT MAKE IT INVALID AND MAY ALTER ITS MEANING

THIS EXHIBIT AND LEGAL DESCRIPTION MEETS THE OKLAHOMA MINIMUM STANDARDS FOR THE PRACTICE OF LAND SURVEYING AS ADOPTED BY THE OKLAHOMA STATE BOARD OF LICENSURE FOR PROFESSIONAL ENGINEERS AND LAND SURVEYORS.

NO.	REVISION/ISSUE	DATE
·		

SURVEY INFORMATION

FIELD WORK PERFORMED: DATE OF LAST SITE VISIT: EXHIBIT COMPLETED:

NONE 3-30-21

NONE

Project Name and Address
ARKANSAS RIVER EXHIBIT
FCTION 19 TOWNSHIP 10 NORTH RAN

SECTION 19, TOWNSHIP 10 NORTH, RANGE 25 EAST LEFLORE AND SEQUOYAH COUNTY, STATE OF OKLAHOMA.

SCALE

1"=1000'

SHEET NO.

1 OF 1

DATE 3-30-21

SURVEYOR'S SPECIAL NOTE:

R. 24 E.

S

Ø

ш

Z

 α

ш

Σ

ш

 \supset

B

I

×

S

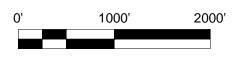
R. 25 E.

2

1. MEANING AND INTENDING TO DESCRIBE THE PARCEL DERIVED FROM THE OFFICIAL BUREAU OF LAND MANAGEMENT PLATS AND FIELDNOTES OF THE DEPENDENT RESURVEY AND SURVEY OF THE ARKANSAS RIVER BED APPROVED APRIL 30, 2010. THE PURPOSE OF THIS DESCRIPTION IS TO DESCRIBE THE WET BED AREAS AS SHOWN ON THE PLAT. THIS IS EXCLUSIVELY FOR USE BY THE ARKANSAS RIVERBED AUTHORITY AND THE CHOCTAW, CHICKASAW AND CHEROKEE NATIONS OF OKLAHOMA. ACCURACY AND ACREAGES DEFINED BY THE ORIGINAL SURVEY DOCUMENTATION

2. THIS IS NOT A BOUNDARY SURVEY AND IS NOT INTENDED TO BE USED AS A BOUNDARY SURVEY. NO FIELD WORK HAS BEEN DONE AND NO MONUMENTS HAVE BEEN VERIFIED.





A parcel of land situated in section 19 of township 10 north, range 25 east, Indian Meridian, LeFlore and Sequoyah County, Oklahoma, being the wet bed acres of section 19, and being more particularly described as follows:

BEGINNING at the angle point of sections 19 and 20, at the digitized 2003 left bank ordinary high-water mark, upstream along said mark in section 19;

THENCE, upstream along aforesaid mark, N.64°29' W., 650.76 feet;

THENCE, N.22°27' W., 129.36 feet to the angle point of sections 18 and 19, at the digitized 2003 left bank ordinary high-water mark:

THENCE, N.89°52' W., along the line between sections 18 and 19, 4079.46 feet to the angle point of section 18 and 19, at the digitized 2003 right bank ordinary high-water mark, downstream along said mark in section 19;

THENCE, downstream along aforesaid mark, S. 66°21' E., 281.82 feet;

THENCE, S. 66°52' E., 646.80 feet;

THENCE, S. 71°56' E., 462.66 feet;

THENCE, S. 75°20' E., 353.76 feet;

THENCE, S. 79°14' E., 510.18 feet;

THENCE, S. 79°14' E., 1014.42 feet;

THENCE, S. 70°56' E., 314.82 feet;

THENCE, S. 70°55' E., 438.24 feet;

THENCE, S. 66°17' E., 501.60 feet;

THENCE, S. 69°04' E., 178.86 feet;

THENCE, S. 59°17′ E., 283.80 feet to the angle point of section19 and 20, at the digitized 2003 right bank ordinary high-water mark:

THENCE, N.00°05' E., along the line between sections 19 and 20, 1131.90 feet to the **POINT OF BEGINNING**, containing +/-76.74 acres:

BASIS OF BEARINGS: As shown on the official BLM plat, approved April 30, 2010, referenced to the true meridian.

Meaning and intending to describe the parcel derived from the Official Bureau of Land Management plats and field notes of the Dependent Resurvey and Survey of the Arkansas River Bed approved April 30, 2010. The purpose of this description is to describe the wet bed areas as shown on the plat. This is exclusively for use by the Arkansas Riverbed Authority and the Choctaw, Chickasaw and Cherokee Nations of Oklahoma. Accuracy and acreages defined by the original survey documentation.

Note: See Exhibit "A" enlargement of the official Bureau of Land Management Plat attached.

David L. Page, Jr. (3/30/21) LS #1566

David L. Page

DAVID L. PAGE, JR. P.L.S. 47566

DATE SIGNED



78.12 39. 96

Sec. 7
SEE SHEET No. 2

Sec. 18

Sec. 19

(20.01)

10

RIVER

~BASIS OF BEARING~

Sec SEE SHE

As shown on the official BLM plat, approved April 30, 2010, referenced to the true meridian.

LEGAL DESCRIPTION EXHIBIT

LEFLORE AND SEQUOYAH COUNTY, STATE OF OKLAHOMA.

LEGAL DESCRIPTION:

A parcel of land situated in section 18 of township 10 north, range 25 east, Indian Meridian, LeFlore and Sequoyah County, Oklahoma, being the wet bed acres of section 18, and being more particularly described as follows:

BEGINNING at the angle point of sections 18 and 19, at the digitized 2003 left bank ordinary high-water mark, upstream along said mark in section 18:

THENCE, upstream along aforesaid mark, N.65°58' W., 279.18 feet;

THENCE, N.63°01' W., 0.66 feet;

THENCE, N.75°53' W., 401.94 feet;

THENCE, N.83°16' W., 450.12 feet;

THENCE, S. 88°08' W., 52.80 feet;

THENCE, N.58°25' W., 73.92 feet;

THENCE, N.25°18' W., 99.00 feet;

THENCE, N.82°39' W., 305.58 feet;

THENCE, N.56°11' W., 225.06 feet;

THENCE, S. 55°59' W., 109.56 feet;

THENCE, N.66°17' W., 122.76 feet;

THENCE, N.66°17' W., 784.08 feet;

THENCE, N.83°20' W., 568.26 feet;

THENCE, N.83°20' W., 100.32 feet;

THENCE, N.45°17' W., 82.50 feet;

THENCE, N.27°55' E., 122.76 feet; THENCE, N.44°18' W., 309.54 feet;

THENCE, S. 49°19' W., 161.70 feet;

THENCE, N.57°32' W., 196.02 feet;

THENCE, N.57°32' W., 392.04 feet:

THENCE, N.45°33' W., 357.06 feet:

THENCE, N.35°13' W., 178.86 feet to the angle point of section 13 and 18, at the digitized 2003 left bank ordinary high-water

THENCE, S. 00°11' W., 1655.28 feet to the angle point of section 13 and 19, at the digitized 2003 right bank ordinary high-water mark, downstream along aforesaid mark in section 18;

THENCE, downstream along aforesaid mark, S. 59°13' E., 519.12 feet;

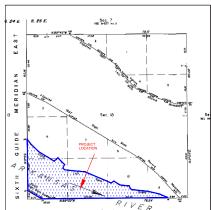
THENCE, S. 89°52' E., along the line between sections 18 and 19, 4079.46 feet to the POINT OF BEGINNING, containing +/-75.44 acres;

BASIS OF BEARINGS: As shown on the official BLM plat, approved April 30, 2010, referenced to the true meridian.

Meaning and intending to describe the parcel derived from the Official Bureau of Land Management plats and field notes of the Dependent Resurvey and Survey of the Arkansas River Bed approved April 30, 2010. The purpose of this description is to describe the wet bed areas as shown on the plat. This is exclusively for use by the Arkansas Riverbed Authority and the Choctaw, Chickasaw and Cherokee Nations of Oklahoma. Accuracy and acreages defined by the original survey documentation.

Note: See Exhibit "A" enlargement of the official Bureau of Land Management Plat attached.

David L. Page, Jr. (3/30/21) LS #1566



LOCATION MAP

SURVEY INFORMATION

FIELD WORK PERFORMED: DATE OF LAST SITE VISIT: EXHIBIT COMPLETED:

Project Name and Address

NONE 3-30-21

NONE

DATE

ARKANSAS RIVER EXHIBIT SECTION 18, TOWNSHIP 10 NORTH, RANGE 25 EAST LEFLORE AND SEQUOYAH COUNTY, STATE OF OKLAHOMA.

124 SOUTH 8th AVENUE DURANT, OKLAHOMA 74701 (580) 920-9101 OR (580) 239-0176

FAX (580) 920-9121

DAVID L. PAGE JR. @ 2021

PROFESSIONAL LAND SURVEYOR #1566 C.A. # 1991, EXPIRES 6-30-2021

ESSION

3-30-2

PAGE, JR.

1566

OKLAHOMA

DAVID L. PAGE, JR. P.L.S.

SECTION 18

TOWNSHIP 10 NORTH, RANGE 25 EAST

LEFLORE AND SEQUOYAH COUNTY

SUBJECT TO EASEMENTS AND/OR RIGHTS-OF-WAY, EITHER RECORDED, O

NO UTILITIES OF ANY KIND HAVE BEEN LOCATED EXCEPT THOSE SHOWN OF THE ABOVE PLAT

CONTROLLING CORNERS FOR THIS LEGAL DESCRIPTION ARE AS INDICATED ON THE LOCATION MAP

THIS IS NOT A VALID LEGAL DESCRIPTION WITHOUT THE SURVEYORS ORIGINAL SIGNATURE AND ORIGINAL SEAL

PORTIONS OF THIS PLAT ARE IN COLOR, PHOTO AND ELECTRONIC COPIES OF

THIS EXHIBIT AND LEGAL DESCRIPTION MEETS THE OKLAHOMA MINIMUM

STANDARDS FOR THE PRACTICE OF LAND SURVEYING AS ADOPTED BY THE OKLAHOMA STATE BOARD OF LICENSURE FOR PROFESSIONAL ENGINEERS

REVISION/ISSUE

LOCATION

GENERAL NOTES

3-30-2 DATE SIGNED

Surveyor's Seal

SCALE 1"=1000'

SHEET NO.

DATE

1 OF 1

3 - 30 - 21

SURVEYOR'S SPECIAL NOTE:

R. 24 E.

S

Ø

Z

Ø

 α

Ш

Σ

Ш

 \supset

9

I

×

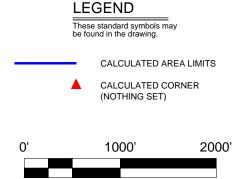
4

. 13

R. 25 E.

N.89°45'W. 189

- . MEANING AND INTENDING TO DESCRIBE THE PARCEL DERIVED FROM THE OFFICIAL BUREAU OF LAND MANAGEMENT PLATS AND FIELDNOTES OF THE DEPENDENT RESURVEY AND SURVEY OF THE ARKANSAS RIVER BED APPROVED APRIL 30, 2010. THE PURPOSE OF THIS DESCRIPTION IS TO DESCRIBE THE WET BED AREAS AS SHOWN ON THE PLAT. THIS IS EXCLUSIVELY FOR USE BY THE ARKANSAS RIVERBED AUTHORITY AND THE CHOCTAW, CHICKASAW AND CHEROKEE NATIONS OF OKLAHOMA. ACCURACY AND ACREAGES DEFINED BY THE ORIGINAL SURVEY DOCUMENTATION
- 2. THIS IS NOT A BOUNDARY SURVEY AND IS NOT INTENDED TO BE USED AS A BOUNDARY SURVEY. NO FIELD WORK HAS BEEN DONE AND NO MONUMENTS HAVE BEEN VERIFIED.



A parcel of land situated in section 18 of township 10 north, range 25 east, Indian Meridian, LeFlore and Sequoyah County, Oklahoma, being the wet bed acres of section 18, and being more particularly described as follows:

BEGINNING at the angle point of sections 18 and 19, at the digitized 2003 left bank ordinary high-water mark, upstream along said mark in section 18;

David L. Page DAVID L. PAGE, JR. P.L.S. #1566

3-30-21

DATE SIGNED

SSIONAL

DAVID

3-30-2| Page. Jr

1566

OKLAHOMA

THENCE, upstream along aforesaid mark, N.65°58' W., 279.18 feet;

THENCE, N.63°01' W., 0.66 feet;

THENCE, N.75°53' W., 401.94 feet;

THENCE, N.83°16' W., 450.12 feet;

THENCE, S. 88°08' W., 52.80 feet;

THENCE, N.58°25' W., 73.92 feet;

THENCE, N.25°18' W., 99.00 feet;

THENCE, N.82°39' W., 305.58 feet;

THENCE, N.56°11' W., 225.06 feet;

THENCE, S. 55°59' W., 109.56 feet;

 $\textbf{THENCE,} \ N.66°17' \ W., \ 122.76 \ feet;$

THENCE, N.66°17' W., 784.08 feet;

THENCE, N.83°20' W., 568.26 feet;

THENCE, N.83°20' W., 100.32 feet;

THENCE, N.45°17' W., 82.50 feet;

THENCE, N.27°55' E., 122.76 feet;

THENCE, N.44°18' W., 309.54 feet;

THENCE, S. 49°19' W., 161.70 feet;

THENCE, N.57°32' W., 196.02 feet;

THENCE, N.57°32' W., 392.04 feet; **THENCE**, N.45°33' W., 357.06 feet;

THENCE, N.35°13' W., 178.86 feet to the angle point of section 13 and 18, at the digitized 2003 left bank ordinary high-water mark;

THENCE, S. 00°11' W., 1655.28 feet to the angle point of section 13 and 19, at the digitized 2003 right bank ordinary high-water mark, downstream along aforesaid mark in section 18;

THENCE, downstream along aforesaid mark, S. 59°13' E., 519.12 feet;

THENCE, S. 89°52' E., along the line between sections 18 and 19, 4079.46 feet to the **POINT OF BEGINNING**, containing +/-75.44 acres;

BASIS OF BEARINGS: As shown on the official BLM plat, approved April 30, 2010, referenced to the true meridian.

Meaning and intending to describe the parcel derived from the Official Bureau of Land Management plats and field notes of the Dependent Resurvey and Survey of the Arkansas River Bed approved April 30, 2010. The purpose of this description is to describe the wet bed areas as shown on the plat. This is exclusively for use by the Arkansas Riverbed Authority and the Choctaw, Chickasaw and Cherokee Nations of Oklahoma. Accuracy and acreages defined by the original survey documentation.

Note: See Exhibit "A" enlargement of the official Bureau of Land Management Plat attached.

David L. Page, Jr. (3/30/21) LS #1566